

#### WINTERVILLE TOWN COUNCIL AGENDA MONDAY, NOVEMBER 8, 2021 - 7:00 PM WINTERVILLE TOWN HALL ASSEMBLY ROOM (LIMITED IN-PERSON ATTENDANCE)

- I. CALL TO ORDER.
- II. INVOCATION.
- III. PLEDGE OF ALLEGIANCE.
- IV. WELCOME.
- V. APPROVAL OF AGENDA.
- VI. PROCLAMATIONS:
  - 1. Veterans Day November 11, 2021.
- VII. PUBLIC HEARINGS:
  - 1. Holly Grove, Section 2 Annexation.
  - 2. Zoning Text Amendment Dimensional Requirements for R-10.
- VIII. PUBLIC COMMENT: The Public Comment period of thirty minutes provides an opportunity for residents to comment on any item included in the agenda or to address the Town Council on any other matter related to the Town of Winterville. For an item included in the Public Hearing section of the agenda, residents should address the Council at the time the Mayor invites public comment on the item. No public comment may be made to the Council during the meeting, except during the Public Comment period or as part of a Public Hearing. Individual speakers are limited to a maximum of three minutes, and no more than three speakers may address the Council on a single matter. The Town Council may elect to take no action on the matter addressed by a speaker, may schedule the matter for further consideration at a future Council meeting, or may refer the matter to Town staff for disposition. Copies of the Town Public Comment Policy are available in the rear of the Assembly Room.
  - 1. Christine Siemion, Robert Siemion, and Tonya Chum: Stormwater Concerns.
- IX. CONSENT AGENDA: The following items are considered routine in nature and will not be discussed by the Town Council unless a Councilman or citizen requests that an item be removed from the Consent Agenda for further discussion. The Mayor may allow citizens to address an item or ask questions.
  - 1. Approval of the following sets of Council Meeting Minutes:
    - October 11, 2021 Regular Meeting Minutes.
  - 2. Set Public Hearing for December 13, 2021: Sutton Capital Group Rezoning Request.
  - 3. Direct Town Clerk to Investigate the Sufficiency of Annexation for Kenneth Allen Property at 386 Vernon White Road (Parcel 33103).
  - 4. Noise Ordinance Changes: Schedule Public Hearing for December 13, 2021.
  - 5. Appointment to Local Firefighter's Relief Fund Board of Trustees.

#### X. OLD BUSINESS:

- 1. Cemetery Expansion Project Update.
- 2. Parking Plan and Traffic Flow Update.
- 3. 3-Way Stop Sign Ordinance East Main Street and Brook Lane.

#### XI. NEW BUSINESS:

- 1. Blueberry Subdivision Preliminary Plat.
- 2. Wooten Company General Consulting Contract.
- 3. Renewal of Application/Designation of Certified Retirement Community.

#### XII. OTHER AGENDA ITEMS:

- 1. Write a letter to the Postal Service and Federal Elected Officials requesting another building for the Winterville Post Office. (Councilman Moore).
- 2. Crosswalk on Cooper Street at Church Street. (Mayor Pro Tem Hines).

#### XIII. ITEMS FOR FUTURE AGENDAS/FUTURE WORK SESSIONS:

#### XIV. ANNOUNCEMENTS:

- 1. Thursday, November 11, 2021: Town Offices Closed for the Veterans Day Holiday.
- 2. Thursday, November 11, 2021 @ 2:00 pm: Veterans Day Ceremony Flagpole in front of Police Station.
- 3. Monday, November 15, 2021 @ 7:00 pm: Planning and Zoning Board Meeting: Town Hall Assembly Room.
- 4. Tuesday, November 16, 2021 @ 7:00 pm: Board of Adjustment Meeting: Town Hall Assembly Room.
- 5. Tuesday, November 23, 2021 @ 6:30 pm: Recreation Advisory Board: Operation Center.
- 6. Thursday, November 25 and Friday November 26, 2021: Town Offices Closed for the Thanksgiving Holidays.
- 7. Saturday, December 4, 2021: Christmas Activity Day.
  - ➤ 1:00 pm 7:00 pm: Market.
  - > 2:00 pm: Parade.
  - 6:00 pm: Tree Lighting Ceremony.


## XV. REPORTS FROM THE TOWN ATTORNEY, MAYOR AND TOWN COUNCIL, AND TOWN MANAGER.

#### XVI. CLOSED SESSION:

**NCGS § 143-318.11. (a) (5)** To establish, or to instruct the public body's staff or negotiating agents concerning the position to be taken by or on behalf of the public body in negotiating (i) the price and other material terms of a contract or proposed contract for the acquisition of real property by purchase, option, exchange, or lease; or (ii) the amount of compensation and other material terms of an employment contract or proposed employment contract. (Acquisition of Real Property).

#### XVII. ADJOURN.

**SPECIAL NOTICE**: Anyone who needs an interpreter or special accommodations to participate in the meeting should notify the Town Clerk, Don Harvey at (252) 215-2344 at least forty-eight (48) hours prior to the meeting. (Americans with Disabilities Act (ADA) 1991.)



#### Town of Winterville Town Council Agenda Abstract

**Item Section:** Proclamations

Meeting Date: November 8, 2021

Presenter: Donald Harvey, Town Clerk

#### Item to be Considered

Subject: Proclamation - November 2021.

Action Requested: None.

Attachment: Proclamation.

Prepared By: Donald Harvey, Town Clerk Date: 10/27/2021

**ABSTRACT ROUTING:** 

☑ TC: 11/1/2021 ☑ TM: 11/3/2021 ☑ Final: tlp - 11/3/2021

#### **Supporting Documentation**

Presentation of the following, attached Proclamation:

· Veterans Day.

**Budgetary Impact:** NA.

Recommendation: NA.



# PROCLAMATION Veterans Day

**WHEREAS**, our community has a continuing sense of gratitude to those who have given so much in the defense of the freedoms which we all continue to enjoy; and

**WHEREAS**, on this patriotic occasion, let us all commit ourselves to the great need of fostering a spirit of rededication to the ideals that have served as the foundation of this great country – "One nation, under God, indivisible, with liberty and justice for all."

**WHEREAS**, America has called on her men and women in uniform to protect our national security, to advance our national interests and to preserve our rights and freedoms; and

**WHEREAS**, on Veterans Day we recognize the men and women of our Armed Forces who have valiantly defended these values throughout our Nation's history; and

**WHEREAS**, on Veterans Day we also remember those whose sacrifice ended in permanent injury or death, yet their spirit remains in continued preservation of our freedoms and the promise of liberty established as an example for all oppressed persons of the world; and

**WHEREAS**, in honor of these dedicated men and women, we pledge continued defense of our nation so that their sacrifice will stand before the entire world as a tribute to the spirit and determination of people dedicated to the principals of freedom and democracy.

**NOW, THEREFORE**, the Winterville Town Council does hereby proclaim November 11, 2021 as Veterans Day in the Town of Winterville, North Carolina and calls upon our citizens to observe this day with appropriate manners in honor of veterans, both living and deceased, who have served this country so willingly to preserve the principles of justice, freedom and democracy; to fly the flag; and let our veterans know we appreciate their great sacrifice.

**IN WITNESS WHEREOF**, I do set my hand, and cause the seal of Winterville to be affixed this 8<sup>th</sup> day of November 2021.

	Douglas A. Jackson, Mayor	
Attest:		
Donald Harvey, Town Clerk		



#### Town of Winterville Town Council Agenda Abstract

**Item Section:** Public Hearings

Meeting Date: November 8, 2021

Date: 10/27/2021

Presenter: Bryan Jones, Planning Director

#### Item to be Considered

Subject: Holly Grove, Section 2 - Annexation (Parcels 07841 and 85535).

**Action Requested:** Hold the Public Hearing.

Attachment: Annexation Petition, Annexation Map, Legal Description, Resolution Directing Clerk to

Investigate Sufficiency, Certificate of Sufficiency, Draft Annexation Ordinance (21-O-111).

Prepared By: Bryan Jones, Planning Director

ABSTRACT ROUTING:

☑ TC: <u>11/1/2021</u> ☑ Final: <u>tlp - 11/3/2021</u> ☑ Final: <u>tlp - 11/3/2021</u>

#### **Supporting Documentation**

The property owner (Carolina Eastern Homes, LLC) of Parcels 07841 and 85535 (Holly Grove, Section 2) is applying for annexation into the Town limits.

#### Holly Grove, Section 2:

Location: Church Street Ext. south of its intersection with Laurie Ellis Road.

Size: 33 Lots, 13.61 Acres.

**Zoned**: 12.5 CD.

#### Annexation Process:

- ❖ 1<sup>st</sup> Council Meeting: Direct Town Clerk to Investigate the Sufficiency of the Annexation (9/13/2021).
- ❖ 2<sup>nd</sup> Council Meeting: Schedule a Public Hearing for the Annexation (10/11/2021).
- ❖ 3<sup>rd</sup> Council Meeting: Hold Public Hearing on the Annexation (11/8/2021).

**Budgetary Impact:** TBD.

**Recommendation**: Hold the Public Hearing.

#### PETITION REQUESTING ANNEXATION

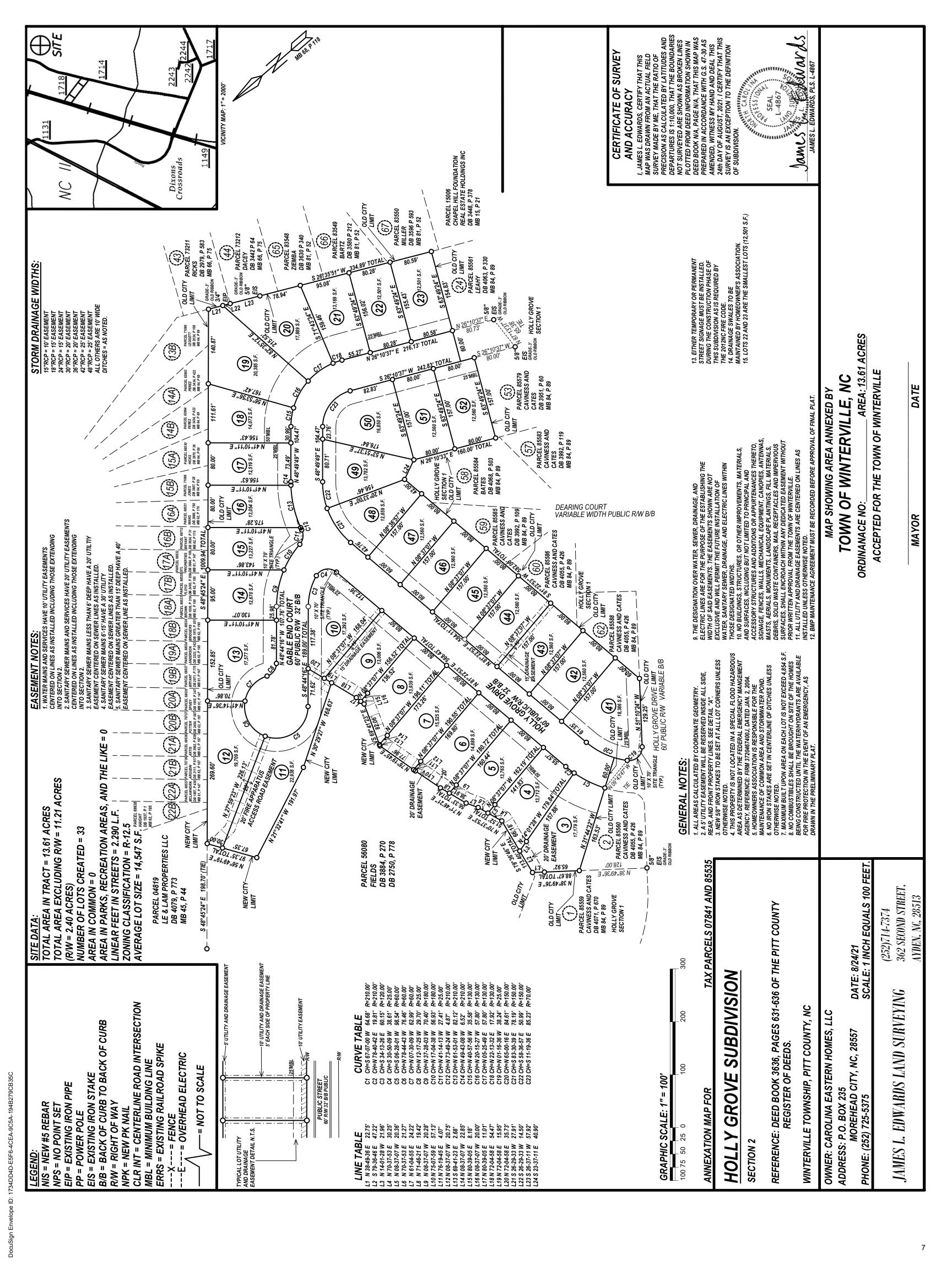
Date: 26 AUGUST 2021

To the Mayor and Town Council of the Town of Winterville:

- 1. We the undersigned owners of real property respectfully requested that the area described in Paragraph 2 below be annexed to the Town of Winterville.
- 2 The area to be annexed is contiguous to the Town of Winterville and the boundaries of such territory are as follows:

Description

Name RDALE BRAN-MEMBLE Signature	Morehus Cing NC 2855
NameSignature	Address
Name	Address
Signature	



# Holly Grove, Section 2 - Legal Description (Parcels 07841 and 85535).

Lying and being situated in Winterville Township, Pitt County, North Carolina and being more particularly described as follows:

Beginning at an existing iron stake, being the Northwestern Property Corner for Lot 2, and being located in the Eastern Property Line of Lot 1, said point being located N 38-49-36 E 128.00 feet from the Property Corner of Lots 1 and 2 in the Northern Right of Way of Holly Grove Drive, thence N 38-49-36 E 88.67 feet to a No Point Set in the centerline of a ditch, thence with the centerline of said ditch S 79-36-46 E 113.40 feet to another No Point Set in the centerline bend of a ditch, thence N 70-37-53 E 51.52 feet with the centerline of a ditch to another No Point Set in the centerline bend of a ditch, thence N 61-04-55 E 24.22 feet with the centerline of said ditch to a No Point Set in the bend of the ditch, thence N 71-46-21 E 56.33 feet with the centerline of said ditch to a bend in the ditch, thence N 75-07-59 E 57.13 feet with the centerline of said ditch to a No Point Set in the bend of the ditch, thence N 76-19-45 E 4.07 feet with the centerline of said ditch to a No Point Set in the bend of the ditch thence N 76-19-45 E 77.96 feet with the centerline of said ditch to a No Point Set in the bend of a ditch, thence S 69-41-23 E 2.68 feet with the centerline of said ditch to a No Point Set in the bend of the ditch, thence S 69-41-23 E 82.06 feet with the centerline of said ditch to a No Point Set in a bend in the ditch, thence N 80-39-05 E 8.18 feet with the centerline of said ditch to a No Point Set in a bend in the ditch, thence N 80-39-05 E 11.01 feet with the centerline of said ditch to a No Point Set in a bend in the ditch, thence N 72-04-58 E 54.47 feet with the centerline of said ditch to a No Point Set in a bend in the ditch, thence N 30-29-27 W 168.63 feet to a New Iron Set, thence N 21-32-41 W 191.97 feet to a New Iron Set, thence N 56-49-19 E 97.35 feet to a New Iron Set, thence S 48-45-24 E 1009.94 feet to an Existing Iron Pipe, thence S 26-29-33 W 27.91 feet to an Existing Iron Pipe, thence S 26-29-33 W 14.50 feet to a New Iron Stake, thence S 26-37-11 W 57.92 feet to an Existing Iron Stake, thence S 26-35-51 W 334.89 feet to a New Iron Set, thence N 63-49-24 W 214.83 feet to a No Point Set, thence S 26-10-37 W 26.70 feet to a New Iron Set, thence N 63-49-24 W 157.00 to a New Iron Stake, thence N 26-10-33 E 160.00 feet to a New Iron Set, thence N 23-37-11 W 40.90 to a New Iron Set, thence S 81-22-53 W 582.00 feet to a New Iron Set, thence N 51-10-24 W 129.25 to a New Iron Set, thence clockwise around a Curve with a 25.00 foot Radius with a Chord of N 01-16-36 W 38.24 feet, thence clockwise around a curve with a 150.00 foot Radius with a Chord of N 53-26-21 E 25.20 feet to a No Point Set, thence N 31-44-32 W 60.00 to the Point of Beginning.

## RESOLUTION DIRECTING THE TOWN CLERK TO INVESTIGATE A PETITION RECEIVED UNDER NCGS 160A-31

#### HOLLY GROVE, SECTION 2 PARCELS 07841 AND 85535

**WHEREAS**, a petition requesting annexation of an area described in said petition was received August 26, 2021 by the Town Council; and

WHEREAS, NCGS 160A-31 provides that the sufficiency of the petition shall be investigated by the Town Clerk before further annexation proceedings may take place; and

**WHEREAS**, the Town Council of the Town of Winterville seems it advisable to proceed in response to this request for annexation.

**NOW, THEREFORE, BE IT RESOLVED** by the Town Council of the Town of Winterville that:

The Town Clerk is hereby directed to investigate the sufficiency of the above-described petition and to certify as soon as possible to the Town Council the result of the investigation.

Adopted this the 13th day of September 2021.

ATTEST:

Donald Harvey, Town Clerk

#### **CERTIFICATE OF SUFFICIENCY**

#### **HOLLY GROVE, SECTION 2** PARCELS 07841 AND 85535

To the Town Council of the Town of Winterville, North Carolina:

I, Donald Harvey, Town Clerk, do hereby certify that I have investigated the petition attached hereto and have found as a fact that said petition is signed by all owners of real property lying in the area described herein, in accordance with NCGS 160A-58.1.

In witness whereof, I have hereunto set my hand and affixed the seal of the Town of Winterville this the 14th day of September 2021.

ATTEST:

Donald Harvey, Town Clerk

# Town of Winterville Annexation Ordinance

Ordinance No: 21-O-111

Property Annexed: Town of Winterville Interconnect Site

Ordinance Adopted: November 8, 2021

Effective Date: November 31, 2021

Mail to:

Town of Winterville Attn: Planning Department 2571 Railroad Street Winterville, NC 28590

## AN ORDINANCE TO EXTEND THE CORPORATE LIMITS OF THE TOWN OF WINTERVILLE, NORTH CAROLINA

#### Holly Grove, Section 2 – Annexation

**WHEREAS**, the Town Council has been petitioned under NCGS 160D to annex the area described below; and

**WHEREAS**, the Town Council has, by resolution, directed the Town Clerk to investigate the sufficiency of the petition; and

**WHEREAS**, the Town Clerk has certified the sufficiency of the petition and a public hearing on the question of annexation was held at the Winterville Town Hall at 7:00 pm on November 8, 2021 after due notice was given by publication on October 27, 2021 and November 3, 2021; and

WHEREAS, the Town Council finds that the petition meets the requirements of NCGS 160D;

**NOW, THEREFORE, BE IT RESOLVED** by the Town Council of the Town of Winterville, North Carolina that:

**Section 1**. By virtue of the authority granted by NCGS 160D, the following described territory is hereby annexed and made part of the Town of Winterville as of November 30, 2021:

# Legal Description for Annexation HOLLY GROVE, SECTION 2

Lying and being situated in Winterville Township, Pitt County, North Carolina and being more particularly described as follows:

Beginning at an existing iron stake, being the Northwestern Property Corner for Lot 2, and being located in the Eastern Property Line of Lot 1, said point being located N 38-49-36 E 128.00 feet from the Property Corner of Lots 1 and 2 in the Northern Right of Way of Holly Grove Drive, thence N 38-49-36 E 88.67 feet to a No Point Set in the centerline of a ditch, thence with the centerline of said ditch S 79-36-46 E 113.40 feet to another No Point Set in the centerline bend of a ditch, thence N 70-37-53 E 51.52 feet with the centerline of a ditch to another No Point Set in the centerline bend of a ditch, thence N 61-04-55 E 24.22 feet with the centerline of said ditch to a No Point Set in the bend of the ditch, thence N 71-46-21 E 56.33 feet with the centerline of said ditch to a bend in the ditch, thence N 75-07-59 E 57.13 feet with the centerline of said ditch to a No Point Set in the bend of the ditch, thence N 76-19-45 E 4.07 feet with the centerline of said ditch to a No Point Set in the bend of the ditch thence N 76-19-45 E 77.96 feet with the centerline of said ditch to a No Point Set in the bend of a ditch, thence S 69-41-23 E 2.68 feet with the centerline of said ditch to a No Point Set in the bend of the ditch, thence S 69-41-23 E 82.06 feet with the centerline of said ditch to a No Point Set in a bend in the ditch, thence N 80-

39-05 E 8.18 feet with the centerline of said ditch to a No Point Set in a bend in the ditch, thence N 80-39-05 E 11.01 feet with the centerline of said ditch to a No Point Set in a bend in the ditch, thence N 72-04-58 E 54.47 feet with the centerline of said ditch to a No Point Set in a bend in the ditch, thence N 30-29-27 W 168.63 feet to a New Iron Set, thence N 21-32-41 W 191.97 feet to a New Iron Set, thence N 56-49-19 E 97.35 feet to a New Iron Set, thence S 48-45-24 E 1009.94 feet to an Existing Iron Pipe, thence S 26-29-33 W 27.91 feet to an Existing Iron Pipe, thence S 26-29-33 W 14.50 feet to a New Iron Stake, thence S 26-37-11 W 57.92 feet to an Existing Iron Stake, thence S 26-35-51 W 334.89 feet to a New Iron Set, thence N 63-49-24 W 214.83 feet to a No Point Set, thence S 26-10-37 W 26.70 feet to a New Iron Set, thence N 63-49-24 W 157.00 to a New Iron Stake, thence N 26-10-33 E 160.00 feet to a New Iron Set, thence N 23-37-11 W 40.90 to a New Iron Set, thence S 81-22-53 W 582.00 feet to a New Iron Set, thence N 51-10-24 W 129.25 to a New Iron Set, thence clockwise around a Curve with a 25.00 foot Radius with a Chord of N 01-16-36 W 38.24 feet, thence clockwise around a curve with a 150.00 foot Radius with a Chord of N 53-26-21 E 25.20 feet to a No Point Set, thence N 31-44-32 W 60.00 to the Point of Beginning.

**Section 2.** Upon and after November 30, 2021, the above-described territory and its citizens and property shall be subject to all debts, laws, ordinances and regulations in force in the Town of Winterville and shall be entitled to the same privileges and benefits as other parts of the Town of Winterville. Said territory shall be subject to municipal taxes according to NCGS 160D.

**Section 3.** The Mayor of the Town of Winterville shall cause to be recorded in the Office of the Register of Deeds of Pitt County (MB \_\_\_\_\_\_ PG \_\_\_\_\_), and in the Office of the Secretary of State in Raleigh, North Carolina, an accurate map of the annexed territory, described in Section 1 above, together with a duly certified copy of this ordinance. Such map shall also be delivered to the County Board of Elections, as required by NCGS 163-288.1.

Adopted this the 8 <sup>th</sup> day	of November 2021.
ATTEST:	Douglas A. Jackson, Mayor
Donald Harvey, Town Clerk	

North Carolina

Pitt County

I hereby certify that the foregoing is a true and accurate copy of an ordinance duly adopted

by the Town Council of the Town of Winterville, North Carolina, at a meeting held on November

8, 2021 at 7 o'clock pm at the Town Hall in the Town of Winterville.

IN WITNESS WHEREOF I have hereunto set my hand and have caused the official

corporate seal of the Town of Winterville to be affixed, this \_\_\_\_\_ day of November 2021.

Donald Harvey, Town Clerk

North Carolina

Pitt County

I, Kristin L. Godley, a Notary Public, do hereby certify that Donald Harvey, Town Clerk,


personally appeared before me this day and acknowledged the due execution of the foregoing

certification, for the purpose therein expressed.

WITNESS my hand and notarial seal this \_\_\_\_\_ day of November 2021.

Notary Public

My Commission Expires: June 23, 2024



#### Town of Winterville Town Council Agenda Abstract

Item Section: Public Hearings

Meeting Date: November 8, 2021

**Presenter**: Bryan Jones, Planning Director

#### Item to be Considered

**Subject**: Zoning Text Amendment – Dimensional Requirements for R-10.

Action Requested: Hold the Public Hearing.

**Attachment**: Application and Text Amendment Summary.

Prepared By: Bryan Jones, Planning Director Date: 10/27/2021

**ABSTRACT ROUTING:** 

☑ TC: <u>11/1/2021</u> ☑ TM: <u>11/3/2021</u> ☑ Final: <u>tlp - 11/3/2021</u>

#### **Supporting Documentation**

APPLICANT: David A. Evans Jr.

#### **TEXT AMENDMENT REQUESTED:**

Zoning Ordinance Section Number and Name: Section 7.1 Dimensional Requirements.

Text Amendment Requested: In the R-10 district; change the minimum lot width from 80 feet to 70 feet; and change the side yard setback from 10 feet to 8 feet. The other dimensional standards would remain the same (see application for proposed dimensional requirements table).

Reason For Text Amendment: The proposed amendment will allow more flexibility in the design of subdivisions in the R-10 district without compromise of lot area, and maximum density. The current ordinance is more conducive to ranch style homes which were in vogue at the time of adoption of the ordinance, but are not popular in today's market.

\*\*For consistency, staff would also ask the Town Council to consider reducing the side yard setback in R-8 and R-6 from 10 feet to 8 feet.

\*\*\*Planning and Zoning Unanimously recommended approval at the September 20th meeting.

**Budgetary Impact:** TBD.

**Recommendation**: Hold the Public Hearing.



# ZONING ORDINACE TEXT AMENDMENT APPLICATION TOWN OF WINTERVILLE

2571 Railroad Steet P O Box 1459 Winterville, NC 28590 Phone: (252) 756-2221

Sta	ff Use	Only	
Appl. #			

#### **APPLICANT INFORMATION:**

Applicant: David A. Evans, Jr.

Address: P. O. Box 2548

Greenville, NC 27834

Phone #: 252-752-2106

#### **TEXT AMENDMENT INFORMATION:**

Zoning Ordinance Section Number and Name: Section 7.1 Dimensional Requirements

Text Amendment Requested: In the R-10 district; change the minimum lot width from 80 feet to 70 feet; and change the side yard setback from 10 feet to 8 feet. The other dimensional standards would remain the same. The proposed amendment to the row in the table is shown below.

			UM LOT ZE	MINIMUM YARD REQUIREMENTS					
	Districts	Lot Area Square Feet	Lot Width (in feet)	Front yard setback (in feet)	yard yard yard setback setback (in (in (in feet) feet)		Maximum height (in feet)		
R-10	Single- family	10,000	70	25	8	20	35		

Reason For Text Amendment: The proposed amendment will allow more flexibility in the design of subdivisions in the R-10 district without compromise of lot area, and maximum density. The current ordinance is more conducive to ranch style homes which were in vogue at the time of adoption of the ordinance, but are not popular in todays market.

Applicant Signature:	2 as alem	Date: Sep 2, 2021
	-	



#### **Zoning Ordinance Amendments – Summary**

Text Removed (red letter/strike through)

Text Added/Amended (bold/highlighted)

#### **Section 7.1 Dimensional Requirements**

Each use shall as a minimum conform to the dimensional requirements of the district in which it is located. In some cases, a specific use may be required to meet the Special Requirements as set forth in Section 6.5.


	MINIMUM LOT SIZE (See Notes)		MINIMUM YARD REQUIREMENTS (See Notes)				
	Districts	Lot Area Square Feet	Lot Width (in feet) (1)	Front yard setback (in feet)	Side yard (in feet)	Rear yard (in feet)	Maximum height (in feet)
A-R	Single-family	20,000	90	25	15	20	35
	Two-family (4)	25,000	90	25	20	20	35
	Multi-family (2)	(3)	90	25	20	25	35
	Other Principal Structures	40,000	150	35	20	20	35
R-20	Single-family	20,000	90	25	15	20	35
	Other Principal Structures	25,000	90	25	20	20	35
R-15	Single-family	15,000	80	25	12.5	20	35
	Other Principal Structures	17,000	90	25	20	20	35
R-12.5	Single-family	12,500	80	25	12.5	20	35

	Other Principal	14,500	80	25	17.5	20	35
	Structures						
R-10	Single-family	10,000	<del>80</del> 70	25	<del>10</del> 8	20	35
	Other Principal						
	Structures	12,000	90	25	15	20	35
R-8	Single-family	8,000	70	25	<del>10</del> 8	20	35
	Two-family (4)	10,000	80	25	15	20	35
	Other Principal						
	Structures	10,000	80	25	15	20	35
R-6	Single-family	6,000	50	20	<del>10</del> 8	20	35
	Two-family (4)	8,000	70	20	10	20	35
	Other Principal						
	Structures	8,000	70	20	10	20	35



# TOWN OF WINTERVILLE PUBLIC COMMENT APPLICATION

Name of Applicant: Christine Siemion	Date: 11/3/21
Address: 329 Crimson Dr. Winterville	Phone: 252-296-61 806 252-218-50
Town Council Meeting Date Requesting to Provide Comment:	001) 202 0.0 30
Description of the item(s) to be presented to the Town Council Members. Pl	ease be specific.
Dotter drainage, Copper Creek, Symmer	Winds
Water drainage, Copper Creek, Symmer Magnolia Ridge final phase of Copperetention adetention Rund.	percreek
Name(s) of Speaker(s):	
(1) Robert Siemiun	
(2) Christine Siemion	
(3) Robin St Tonya Chum	
My signature below acknowledges that I have read the Town of Winterville FI agree that as applicant, the speaker(s) named above shall adhere to the Pu Town of Winterville.	Public Comment Policy. Iblic Comment Policy of the
Signature Signature	,



#### Town of Winterville Town Council Agenda Abstract

Item Section: Consent Agenda

Meeting Date: November 8, 2021

Presenter: Donald Harvey, Town Clerk

#### Item to be Considered

Subject: Council Meeting Minutes.

Action Requested: Approval of Minutes.

Attachment: Draft Minutes of the Council meetings listed below.

Prepared By: Donald Harvey, Town Clerk Date: 10/27/2021

**ABSTRACT ROUTING:** 

☑ TC: <u>11/1/2021</u> ☑ TM: <u>11/3/2021</u> ☑ Final: <u>tlp - 11/3/2021</u>

#### **Supporting Documentation**

Approval of the following set of Council Meeting Minutes:

• October 11, 2021 Regular Meeting Minutes.

**Budgetary Impact**: NA.

**Recommendation**: Approval of Minutes.



# WINTERVILLE TOWN COUNCIL MONDAY, OCTOBER 11, 2021 – 7:00 PM REGULAR MEETING MINUTES (LIMITED IN-PERSON ATTENDANCE)

The Winterville Town Council met in a Regular Meeting on the above date at 7:00 PM in the Town Hall Assembly Room, with Mayor Douglas A. Jackson presiding. The following were present:

Douglas A. Jackson, Mayor Richard (Ricky) E. Hines, Mayor Pro Tem Tony P. Moore, Councilman Johnny Moye, Councilman Veronica W. Roberson, Councilwoman Mark C. Smith. Councilman Keen Lassiter, Town Attorney Terri L. Parker, Town Manager Ben Williams, Assistant Town Manager Ryan Willhite, Police Chief David Moore, Fire Chief Robert Sutton, Electric Director Anthony Bowers, Finance Director Evan Johnston, Parks and Recreation Director Bryan Jones, Planning Director Donald Harvey, Town Clerk

CALL TO ORDER: Mayor Jackson called the meeting to order.

**INVOCATION**: Mayor Pro Tem Hines gave the Invocation.

PLEDGE OF ALLEGIANCE: Mayor Jackson led everyone in the Pledge of Allegiance.

WELCOME: Mayor Jackson welcomed the public.

#### **APPROVAL OF AGENDA**:

Motion made by Councilman Moore and seconded by Councilman Moye to approve the agenda. Motion carried unanimously, 5-0.

**PROCLAMATIONS**: Town Clerk Harvey gave a summary of the Proclamation.



#### PROCLAMATION Fire Prevention Week 2021

**WHEREAS**, the Town of Winterville is committed to ensuring the safety and security of all those living in and visiting our town; and fire is a serious public safety concern both locally and nationally, and homes are the locations where people are at greatest risk from fire; and

**WHEREAS**, home fires killed more than 2,770 people in the United Towns in 2019, according to the National Fire Protection Association® (NFPA®), and fire departments in the United States responded to 339,500 home fires; and

**WHEREAS**, smoke alarms sense smoke well before you can, alerting you to danger in the event of fire in which you may have as little as 2 minutes to escape safely; and

WHEREAS, working smoke alarms cut the risk of dying in reported home fires in half, and

**WHEREAS**, Winterville residents should be sure everyone in the home understands the sounds of the alarms and knows how to respond; and

**WHEREAS**, Winterville residents who have planned and practiced a home fire escape plan are more prepared and will therefore be more likely to survive a fire; and Winterville residents will make sure their smoke and CO alarms meet the needs of all their family members, including those with sensory or physical disabilities; and

**WHEREAS**, Winterville firefighters are dedicated to reducing the occurrence of home fires and home fire injuries through prevention and protection education; and

**WHEREAS**, Winterville residents are responsive to public education measures are better able to take personal steps to increase their safety from fire, especially in their homes; and

**WHEREAS**, the 2021 Fire Prevention Week™ theme, "Learn the Sounds of Fire Safety™," effectively serves to remind us it is important to learn the different sounds of smoke and carbon monoxide alarms: and

**NOW THEREFORE**, I Douglas Jackson, Mayor of the Town of Winterville do hereby proclaim October 3–9, 2021, as Fire Prevention Week throughout the Town, and urge all the citizens of Winterville to "Learn the Sounds of Fire Safety" for Fire Prevention Week 2021 and to support the many public safety activities and efforts of the Town of Winterville Fire-Rescue-EMS Department.

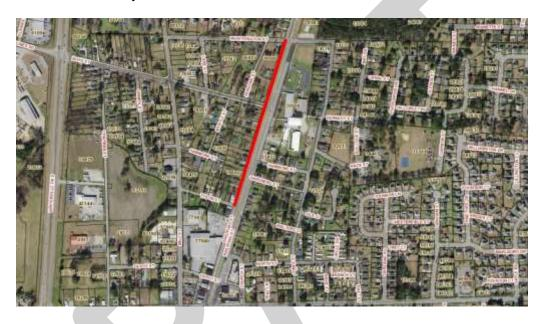
**IN WITNESS WHEREOF,** I do set my hand, and cause the seal of Winterville to be affixed this 11th day of October 2021.

	Douglas A. Jackson, Mayor	
test:		
	Donald Harvey, Town Clerk	

#### **PUBLIC HEARINGS**:

Rename Railroad Street (to the west of the railroad track, from Tyson Street to Worthington Street) to Martin Luther King, Jr. Street – Town Manager Parker presented this summary and Planning Director Jones provided details:

The Notice of Public Hearing was published in the Daily Reflector on Wednesday September 29, 2021 and a corrected notice published on Wednesday, October 6, 2021. The Letter of Public Hearing with Map was mailed to adjacent property owners on Wednesday, September 29, 2021 and a corrected letter mailed on Friday, October 1, 2021. The Notice of Public Hearing was posted in the area of the street renaming on Friday, October 1, 2021 The Notice of Public Hearing was posted at Town Hall and on the Town Website on Friday, October 1, 2021.



Mayor Jackson declared the public hearing open and asked if anyone would like to speak in favor of the renaming request. Glenn Johnson applauded the name change.


Mayor Jackson asked if anyone would like to speak in opposition of the renaming request.

Geraldine Provite, 2478 Railroad Street, said she lived here all her life, this is a terrible idea, not against the naming, but go to another place. Calvin Henderson, 304 Ola Circle, needs organization to help, represent others along the street, consider a main thoroughfare, bad judgement, go back to the table to find a street for all citizens. Rosalyn Jones spoke for Gloria Worthington Pridgen, 2478 Railroad Street, objected to area, not the concept, this is the only historic named street, suggested naming Main Street along with King Street. Shantell Hawkins, 2456 Mill Street, Dr. King was a legacy, not a limited area of a street, have a public hearing with enough notice, this idea is a total failure. Deja Gregory, this is only a section, find a significant place with a better plan. Martin Rouse heard about on social media, only a piece. Brenda Williams, 2398 Railroad Street, lives on the street, pick a better area. Ona Credle, 2401 Mill Street, presented a petition, with numerous signatures, read petition opposing this area. Town Clerk Harvey read a statement from Daisy Payton, 2470 Railroad Street opposing area. Councilwoman Roberson said she brought this up to be considered, wants to see it settled, look at alternatives to find a street to be named for Dr. King.

Mayor Jackson asked for any further discussion or any more questions. Hearing none, Mayor Jackson declared the public hearing closed, what is the Board's pleasure.

Motion made by Councilman Moore and seconded by Mayor Pro Tem Hines to not change the name from Railroad Street to Martin Luther King Street. Motion carried unanimously, 5-0.

Winterville Interconnect Site Annexation - Planning Director Jones gave the following presentation:





Mayor Jackson declared the public hearing open, asked if anyone would like to speak in favor of the annexation, there were none. Mayor Jackson asked if anyone would like to speak in opposition of the annexation, there were none. Mayor Jackson asked for any further discussion or any more questions. Hearing none, Mayor Jackson declared the public hearing closed, what is the Board's pleasure.

Motion made by Councilman Moore and seconded by Councilman Smith to approve the Winterville Interconnect Site Annexation Request and adopt Ordinance 21-O-101. Motion carried unanimously, 5-0.

Old Tar Road Pump Station Annexation - Planning Director Jones gave the following presentation:





· Applicant/Petitioner: Town of Winterville

. Location: Old Tar Road south of its intersection with Worthington Road

Parcel Number: 83155

. Site Data: 0.15 acres





Old Tar Pump Station Site - Annexation

#### NOTIFICATIONS:

- Adjacent properties owners were mailed notification of the Public Hearing for annexation on September 29, 2021.
- Notice of the Public Hearing for annexation was published in the Daily Reflector on September 29, 2021 and October 6, 2021.





Councilman Moore asked how long the Town owned the property. Planning Director Jones answered approximately 4 years.

Mayor Jackson declared the public hearing open, asked if anyone would like to speak in favor of the annexation, there were none. Mayor Jackson asked if anyone would like to speak in opposition of the annexation, there were none. Mayor Jackson asked for any further discussion or any more questions. Hearing none, Mayor Jackson declared the public hearing closed, what is the Board's pleasure.

Motion made by Councilman Moye and seconded by Councilman Moore to approve the Old Tar Road Pump Station Annexation Request and adopt Ordinance 21-O-102. Motion carried unanimously, 5-0.

**PUBLIC COMMENT:** Mayor Jackson read the Public Comment Policy.

1. Robert Siemion, Christine Siemion, and Robin Sloop: Stormwater Concerns

Robert Siemion, 329 Crimson Drive, spoke concerning stormwater concerns, water drainage, swales and the urgency of these concerns in the Summer Winds Subdivision. Christine Siemion, 329 Crimson Drive, continued the comments, followed by Robin Sloop, 2867 Little Gem Circle.

Council, Staff and Commenters questioned and discussed with each other the problems and solutions to the issues. It was agreed to set aside a time for drainage issues with the public for a workshop and invite experts to the meeting so people can come and hear. Will put together a presentation and get the word out, Council has heard the problems and will listen.

2. Elaine Seeman: Solar Electric Panels.

Elaine Seeman spoke on Solar Electric Panels. She was representing a number of other citizens. There has been a lot of conversation all the way back to October 2010. She encouraged more transparency. Staff will research requirements and report to Council and citizens

#### **CONSENT AGENDA:**

Items included in the Consent Agenda:

- 1. Approval of the following sets of Council Meeting Minutes:
  - September 13, 2021 Regular Meeting Minutes.
- 2. Holly Grove, Section 2 Annexation: Schedule the Public Hearing for November 8, 2021.
- 3. Zoning Text Amendment Dimensional Requirements for R-10: Schedule the Public Hearing for November 8, 2021.

Motion made by Councilman Moore and seconded by Councilwoman Roberson to approve the consent agenda. Motion carried unanimously, 5-0.

#### **OLD BUSINESS:**

2018 Sewer Rehabilitation Project – NAPM Change Order No. 1: Assistant Town Manager Williams presented the following information:

The subject Change Order No. 1 is for adjustment of quantities of items installed by the contractor during the project. There is also an adjustment/extension of the contract time by 30 days due to construction postponements requested by the Town. The change order reduces the contract amount by \$17,640 The consulting engineer has reviewed and recommended approval of the requested change order.

Town of Winterville - Sanitary Sewer Rehabilitation 2019	2/20
	Change Order No. 1
Date of Issuance: August 31, 2021	Effective Date: July 24,2021
Owner: Town of Winterville	Owner's Contract No.:
Contractor: North American Pipeline Management, Inc	Contractor's Project No.:
Engineer: Rivers and Associates	Engineer's Project No.: 2018123
Project: Town of Winterville Sanitary Sewer Rehabilitation	Contract Name: Town of Winterville Sanitary Sewer Rehabilitation
The Contract is modified as follows upon execution of this Description: _Adjustment to item quantities	Change Order:
Attachments: Attachment #	f1 - Summary of items 2 - Winterville Contract Extension Request
Attachment #2	Willerville Contract Extension Request
CHANGE IN CONTRACT PRICE	CHANGE IN CONTRACT TIMES
Original Contract Price:	Original Contract Times:
	Substantial Completion: 180
\$3,076,961.00	Ready for Final Payment: 180
	days or dates
[Increase] [Decrease] from previously approved Change	[Increase] [Decrease] from previously approved Change
Orders No:	Orders No to No:
CNIA	Substantial Completion: N/A
\$ <u>N/A</u>	Ready for Final Payment:
	days
Contract Price prior to this Change Order:	Contract Times prior to this Change Order:
4 3 076 pc4 pp	Substantial Completion: 180
\$_3,076,961.00	Ready for Final Payment: 180
[Increase] [Decrease] of this Change Order:	days or dates
increases [Decreases] of this change order.	[Increase] [Decrease] of this Change Order: Substantial Completion: 30
\$ 17,640.00	Ready for Final Payment: 30
Y 27 JO 10.00	neady for Final Fayment. 35
	days
Contract Price incorporating this Change Order:	Contract Times with all approved Change Orders:
# 1	Substantial Completion: 210
\$ 3,059,321.00	Ready for Final Payment: 210
RECOMMENDED: ACC	EPTED: Gayyor gares
By: Soth Inderson By:	BV: BV:
	ithorized Signature) Contractor (Authorized Signatur
Title: Project Brigineer Title	Title he col Manage
Date: 8/3//21 Date	Date 9/7/7
Approved by Funding Agency (if	
applicable)	e 1
By:	Date:
Title:	
7	

Assistant Town Manager Williams noted that the project is scheduled to be substantially complete on October 18<sup>th</sup> with punch list to be completed then. Councilman Moore said the streets looked bad. Assistant Town Manager Williams said he agreed and will scold contractor again tomorrow. Councilman Smith asked how we can prevent this problem. Mayor Pro Tem Hines asked if they had a sweeper. Town Manager Parker said large scale projects will have some problems. Councilman Smith noted the patches look terrible.

Mayor Jackson asked for any further discussion or any more questions. Hearing none what is the Board's pleasure.

Motion made by Councilman Moore and seconded by Mayor Pro Tem Hines to approve the 2018 Sewer Rehabilitation Project – NAPM Change Order No. 1. Motion carried unanimously, 5-0.

Noise Ordinance Revisions, Update, and Recommendations: Police Chief Willhite gave an update on the status of work on Noise Ordinance.

Police Chief Willhite recommended several changes, scope changes, back up to 10 pm. Mayor Pro Tem Hines asked if bands would have to stop at 10 pm. Police Chief Willhite said we invest in some sound meters and stakeholders come up with a level, a number. Have special events excepted and have seasonal permits, but not limit our businesses. Mayor Pro Tem Hines said we want to bring in businesses to the decision process. Police Chief Willhite said we would get a device that will measure and bring back results. Town Manager Parker we will bring back in November as a goal. Mayor Jackson asked how many citations on loud vehicles. Police Chief Willhite said he did not know specific number, but we have some. Councilman Moye asked about the device and cost. Councilwoman Roberson said she would like a public hearing prior to making changes, notifying the citizens and business.

Mayor Jackson asked for any further discussion or any more questions.

Animal Control Ordinance Update and Recommendations: Police Chief Willhite gave an update on the status of on work as we continue to determine whether revisions are necessary to the Animal Control ordinance.

Police Chief Willhite said we are in compliance with State and County law. County animal control should be better at this time due to there improved facility. Councilman Moore asked how about county doing the Town's enforcement. Town Manager Parker said we would lose control as well as the cost. Councilman Moye said we need to beef up our actions. Police Chief Willhite said the County would still handle a situation like in the past.

Traffic Calming Devices-Update and Recommendations: Police Chief Willhite gave an update and recommendations on the installation of traffic calming devices in the areas outlined above.

- Railroad Street: Police Chief Willhite said we talked about options and getting a new speed limit sign. Mayor Pro Tem Hines suggested we start with flashing lights on both sides.
- Carmon Street: Police Chief Willhite discussed a speed table for this area, cost the disadvantage.

Mayor Pro Tem Hines asked to look at the area on Main Street at Brook Lane intersection, they are going right through there, consider a 3-way stop. Councilman Moye noted that speeding in a neighborhood with children is dangerous. Police Chief Willhite said he would check the area. Mayor Pro Tem Hines asked can we increase the patrols and presence in all times of day. Town Manager Parker said around Town Hall is also a problem. Mayor Jackson mentioned the Cooper Street Speedway. Councilman Moye asked can we look at some statistics that resulted in an improvement. Councilman Moore noted the A.G. Cox traffic problems. Police Chief Willhite said that it changed last week and has improved, Principal McDuffie was out there.

Junked Vehicle Ordinance Revisions, Update, and Recommendations: Police Chief Willhite gave an update on the status of work as we continue to determine whether revisions are necessary to the Junked Vehicle Ordinance.

Police Chief Willhite said they have worked hard, and things improved, numbers are down. Officers have broken Town into quadrants and are looking for violations regularly.

Myrtle Street Parking (Ordinance. 21-O-103): Police Chief Willhite gave an update on the Myrtle Street Parking. In 2014, the Town Council approved parking restrictions on the east side of Myrtle street to avoid emergency vehicles from not having access due to the narrow road. Although a motion was passed on June 9, 2014, Staff at that time did not draft final ordinance language and execute an official Ordinance. The following Ordinance is submitted for Council approval.

Police Chief Willhite said there were no violations since last month given any illegal parking activity witnessed by Police Staff over the last month.

Motion made by Councilman Moore and seconded by Councilwoman Roberson to approve Myrtle Street Parking Ordinance 21-O-103. Motion carried unanimously, 5-0.

#### **ORDINANCE NO. 21-0-103**

### ORDINANCE AMENDING CHAPTER 75 OF THE CODE OF ORDINANCES OF THE TOWN OF WINTERVILLE, NORTH CAROLINA

BE IT ORDAINED by the Town Council of the Town of Winterville, North Carolina that Title VII Chapter 75 of the Code of Ordinances of the Town of Winterville is hereby amended as follows:

#### CHAPTER 75: PARKING SCHEDULES.

#### SCHEDULE I: PARKING PROHIBITED.

(A) (1) Parking is prohibited at all times on the following street:

Street	Location	Side	Ord. or Res. No.	Date Passed
Myrtle Street	Between Hammond Street and Boyd Street.	East	21-0-103	10-11-2021

(2)	Signage	aivina	notice	of	parking	restrictions	shall	be erected.
-----	---------	--------	--------	----	---------	--------------	-------	-------------

(1992 Code, Chapter 75, Sch. I)

This Ordinance shall be effective upon adoption.

Adopted this the 11th day of October 2021.

Douglas A. Jackson, Mayor

ATTEST:	
Donald Harvey, Town Clerk	

Cemetery Update: Town Manager Parker gave the following information:

Town Staff continues to work on the Cemetery Expansion project. For the purpose of the October meeting, I am breaking this abstract down into 2 subsections – (A) and (B).

- (A) Update on the Cemetery Expansion Project The Wooten Company has completed their work boundary survey and plot staking. Staff is proceeding with the marking of each lot and preparation of the site. I anticipate this work will take a couple of months taking us into the first of the year before we will be ready to begin selling plots.
- (B) Discussion of Cemetery rules and regulations regarding the selling of plots and pricing thereof. Attached please find the rules and regulations that Council enacted regarding how cemetery plots are sold and to whom. Council will need to decide whether any changes are warranted for the new area. Staff has also contacted several area entities to get pricing information so that Council can also discuss and direct what plots are to be sold for moving forward once the expansion site is opened. Staff stands ready to assist Council with said discussion and move forward with and associated changes. Councilman Smith asked the item to be put on the November agenda for decisions.

#### **NEW BUSINESS**: None

#### **OTHER AGENDA ITEMS:**

Discussion of Pitt County School Redistricting (Councilman Moore):

Councilman Moore noted that a letter had been sent to School Board Members. Mayor Pro Tem Hines said he had received some input from some School Board members.

#### ITEMS FOR FUTURE AGENDA/FUTURE WORK SESSIONS: None

#### **REPORTS FROM DEPARTMENT HEADS:**

Assistant Town Manager Williams reported the gravity sewer project is proceeding. Sewer pump station project, street patching, and downtown stripping is forthcoming. Multipurpose building, drainage improvements project, and abandonment of Winterville crossing pump station and Christ Covenant interface will follow.

Police Chief Willhite reported the Wedgewood parking issue involving a business van and will look into possibility of making changes. Have an officer on drug task force that resulted in Town receiving \$30,000, able to buy new equipment. Two illegal internet sweepstakes in Town, were searched and disabled both today. Councilwoman Roberson asked about long trucks that block traffic.

Parks and Recreation Director Johnston reported on Fork Swamp project had no update. Halloween will piggyback on Chamber event on evening of October 31<sup>st</sup> with stations. Christmas activities will be on December 4th with parade, tree lighting and alternatives due to pandemic including a market.

Electric Director Sutton reported Eli's Ridge is ready for homes, sprinklers for Fire Department Building forthcoming, frequency and load shedding to improve the grid is forthcoming. Supplies delayed, order well in advance is required. Ordering supplies for new developments. NCDOT contacted us about the Tar Road expansion project. Town need to procure a new electrical engineer. Meeting with MetroNet on internet project. Mayor Pro Tem Hines asked about setting up a supercharger station in Town. Mayor Jackson asked about a CenturyLink cable above ground, Staff will look into problem.

Fire Chief Moore: No items to report. Would prefer there not be speed bumps because they are rough on the vehicles.

Planning Director Jones: Noted that the Planning Department is busy with new developments and updating the subdivision ordinance.

**ANNOUNCEMENTS**: Town Clerk Harvey gave the following announcements.

- 1. Outdoor Concert: "Spare Change Band": Friday, October 15, 2021 at 7:00 pm Winterville Recreation Park Amphitheater.
- 2. Planning and Zoning Board Meeting: Monday, October 18, 2021 @ 7:00 pm Town Hall Assembly Room.
- 3. Board of Adjustment Meeting: Tuesday, October 19, 2021 @ 7:00 pm Town Hall Assembly Room.
- 4. Recreation Advisory Board: Tuesday, October 26, 2021 @ 6:30 pm Operation Center.
- 5. One-Stop Voting: Monday, October 25 Saturday, October 30, 2021 Winterville Fire Station, Community Room.
- 6. Election Day: Tuesday, November 2, 2021; 6:30 am 7:30 pm Winterville Fire Station, Community Room and Operation Center.
- 7. Town Offices Closed: Thursday, November 11, 2021, for the Veteran's Day Holiday.

## REPORTS FROM THE TOWN ATTORNEY, MAYOR, AND TOWN COUNCIL, AND TOWN MANAGER:

Town Attorney Lassiter: None.

Councilman Moore: Veterans Day Ceremony will be Thursday, November 11<sup>th</sup> at 2 pm and the Community Breakfast with Dr. Rouse from PCC speaking this Saturday.

Councilwoman Roberson: None.

Councilman Smith: None.

Councilman Moye: None.

Mayor Pro Tem Hines: Thanks to the citizens for coming out and representing the issues and October is Breast Cancer Awareness Month.

Town Manager Parker: Happy birthday to all that have had birthdays recently.

Motion made by Mayor Pro Tem Hines and seconded by Councilman Moore to go into Closed Session NCGS § 143-318.11. (a) (5). (Acquisition. of Real Property). Motion carried unanimously, 5-0.

#### **CLOSED SESSION.**

#### **ADJOURN**:

Motion made by Mayor Pro Tem Hines and seconded by Councilman Moore to adjourn the meeting. Motion carried unanimously, 5-0. Meeting adjourned at 10:25 pm.

Adopted this the 8<sup>th</sup> day of November 2021.

	Douglas A. Jackson, Mayor
ATTEST:	
Donald Harvey, Town Clerk	



#### Town of Winterville Town Council Agenda Abstract

**Item Section**: Consent Agenda

Meeting Date: November 8, 2021

**Presenter**: Bryan Jones, Planning Director

#### Item to be Considered

**Subject**: Sutton Capital Group – Rezoning Request (Parcels 12045, 23479, 38386).

Action Requested: Schedule the Public Hearing for December 13, 2021.

Attachment: Rezoning Application, Rezoning Map, Legal Description, Traffic Impact Assessment Summary,

and Staff Report.

Prepared By: Bryan Jones, Planning Director

**Date**: 10/28/2021

**ABSTRACT ROUTING:** 

☑ TC: 11/1/2021 ☑ TM: 11/3/2021 ☑ Final: tlp - 11/3/2021

#### **Supporting Documentation**

Applicant: Sutton Capital Group.

**Location**: Intersection of Reedy Branch Road and Davenport Farm Road.

Parcel Number: 12045, 23479, and 38386.

Site Data: 94.372 acres.

**Current Zoning District**: AR.

Proposed Zoning District: R-10 CD, R-8 CD.

- ❖ Proposed Zoning Districts: R-10 CD (33.773 Acres), R-8 CD (53.192 Acres).
- Adjacent property owners were mailed notification of the rezoning request on October 12, 2021.
- Notification was posted on the site on October 11, 2021.
- Planning and Zoning Board unanimously recommended approval on October 18, 2021.

Conditions: (1) All lots will be single family residential; (2) 8' Side Setbacks; (3) All homes will be a minimum of 1500 SF (Heated); (4) The development will consist of fiber cement board exterior siding on all homes with some elevations consisting of brick or stone accents; (5) All homes will include a 2 car garage; (6) Dedication of 30' Greenway easement along Swift Creek; (7) Development will include amenity area with pool and cabana; (8) Development will provide Stormwater Control Measures to attenuate the 25 year storm event. Stormwater Control Measures will be inspected annually by a qualified professional; (9) Development will provide sidewalks on both sides of public streets; (10) Developer will install a traffic signal at the intersection of Davenport Farm Road and Reedy Branch Road, if approved by NCDOT.

**Budgetary Impact:** TBD.

**Recommendation**: Schedule the Public Hearing for December 13, 2021.



## REZONING APPLICATION TOWN OF WINTERVILLE

2571 Railroad St. P O Box 1459 Winterville, NC 28590 Phone: (252) 756-2221

Staff	Use Only
Appl. #	

OWNERSHIP INFORMATION:
Applicant: Sutton Capital Group
Address: 1101 South Boulevard #106, Charlotte, NC 28203
Phone #: (704) 226-2588
Owner: H. Jenkins Family, LLC, & Beverly Davison and Eric Uhlenbrock, & Beverly Davison, Etal
Address: 445 Jackie Brinkley Rd, Aulander, NC 27805 & 320 Sea Oats Trail, Southern Shores, NC 27949
Phone #:
PROPERTY INFORMATION  Parcel #: 12045, 23479, 38386 Area (square feet or acres): 94.372 acres  Current Land Use: Vacant
Location of Property: NCSR 1128 (Davenport Farm Road) and NCSR 1311 (Reedy Branch Road)
ZONING REQUEST
Existing Zoning: AR Requested Zoning: R-10 CD and R-8 CD
Reason for zoning change: <u>The proposed residential zoning will allow for the development of Urban</u>
Neighborhood in general conformance with the land use plan. Please see attached document for proposed
conditions of the rezoning.
This application shall be accompanied by the following items:

amendment;

- A map drawn to a scale of not less than 400 feet to the inch and not more than 20 feet to the inch showing the land covered by the proposed

<sup>-</sup> A legal description of the property;

<sup>-</sup> A list of the names and addresses of all owners of property involved in the map change and all adjoining property owners as shown on County tax records:

<sup>-</sup> A filing fee according to a regularly adopted Fee Schedule of the Town.

OWNER/A	GENT STATEMENT	
I,	Darren Sutton	being the Owner or Agent (if Agent, complete
section belov	w) request that the attached reze	oning request be placed on the agenda of the Planning and Zoning
Board meeti	ng scheduled for	19 / 2021
goning ordin	sance my result in the rezoning	any item in the zoning amendment application requirements of the request not meeting the minimum submission requirements and will sion at the next regular review cycle.
Docusign	11	7/19/2021
Signature 87A		Date
		, being the Owner of the property described herein,  t Anderson as agents for the purpose of this
		t Anderson as agents for the purpose of this
Signature	35	7-16-2021 Date 16 day of July , 2021.
Sworn to at	nd subscribed before me, this	le day of July , 2021.
		Notary Public
= -	ission Expires:	RUSSELL L. JOYNER Notary Public, North Carolina Hertford County My Commission Expires March 23, 2023

OWNER/AGENT STATEMENT				
I, <u>Darren Sutton</u> , being the Owner or Agent (if Agent, complete				
section below) request that the attached rezoning request be placed on the agenda of the Planning and Zoning				
Board meeting scheduled for 7 / 19 /2021				
I understand that failure to address any item in the zoning amendment application requirements of the zoning ordinance my result in the rezoning request not meeting the minimum submission requirements and will be returned to me for revision and resubmission at the next regular review cycle.				
7/19/2021				
Signature Date  Date				
NOTE: AGENTS ACTING ON BEHALF OF THE PROPERTY OWNER MUST HAVE A NOTARIZED STATEMENT FROM THE PROPERTY OWNER GIVING THEM THE AUTHORITY TO ACT ON THE OWNER'S BEHALF.				
I, Beverly Davison, Janet Hare, Joan Neitz, & Eric Uhlenbrock, being the Owners of the property				
described herein, do hereby authorize <u>Darren Sutton &amp; Scott Anderson</u> as agents for the purpose of				
Sworn to and subscribed before me, this 16 day of July 2021.				
Sworn to and subscribed before me, this 16 day of July 20 21.				
La Ligaller				
Notary Public				
My Commission Expires:				
Aug 25. 2024  O A TO STATE OF THE STATE OF T				
The COUNTY in the County is the County in the County in the County in the County is the County in the County in the County in the County is the County in the County in the County in the County is the County in th				

# OWNER/AGENT STATEMENT

I, Darren Sutton	, being the Owner or Agent (if Agent, complete
section below) request that the attached rezoning	g request be placed on the agenda of the Planning and Zoning
Board meeting scheduled for 7 / 1	9 / 2021
be returned to me for revision and resubmission	tem in the zoning amendment application requirements of the est not meeting the minimum submission requirements and will at the next regular review cycle.  7/19/2021
Signature 87A9D72466	Date
NOTARIZED STATEMENT FRO AUTHORITY TO ACT ON THE	OF THE PROPERTY OWNER MUST HAVE A OM THE PROPERTY OWNER GIVING THEM THE OWNER'S BEHALF.  k, being the Owner of the property described herein,
do hereby authorize Darren Sutton & Scott And	erson as agents for the purpose of this
application.  Signature Journey	7-16-2021  Date  10 day of July , 2021
Sworn to and subscribed before me, this	16 day of July , 2021.
	Can Ligabli
	Notary Public
My Commission Expires:  Aug 25, 2024	AUBLIC ON THE PROPERTY OF THE

# DocuSign Envelope ID: C163FD87-E02A-48E2-B0E7-4FB472E523C0

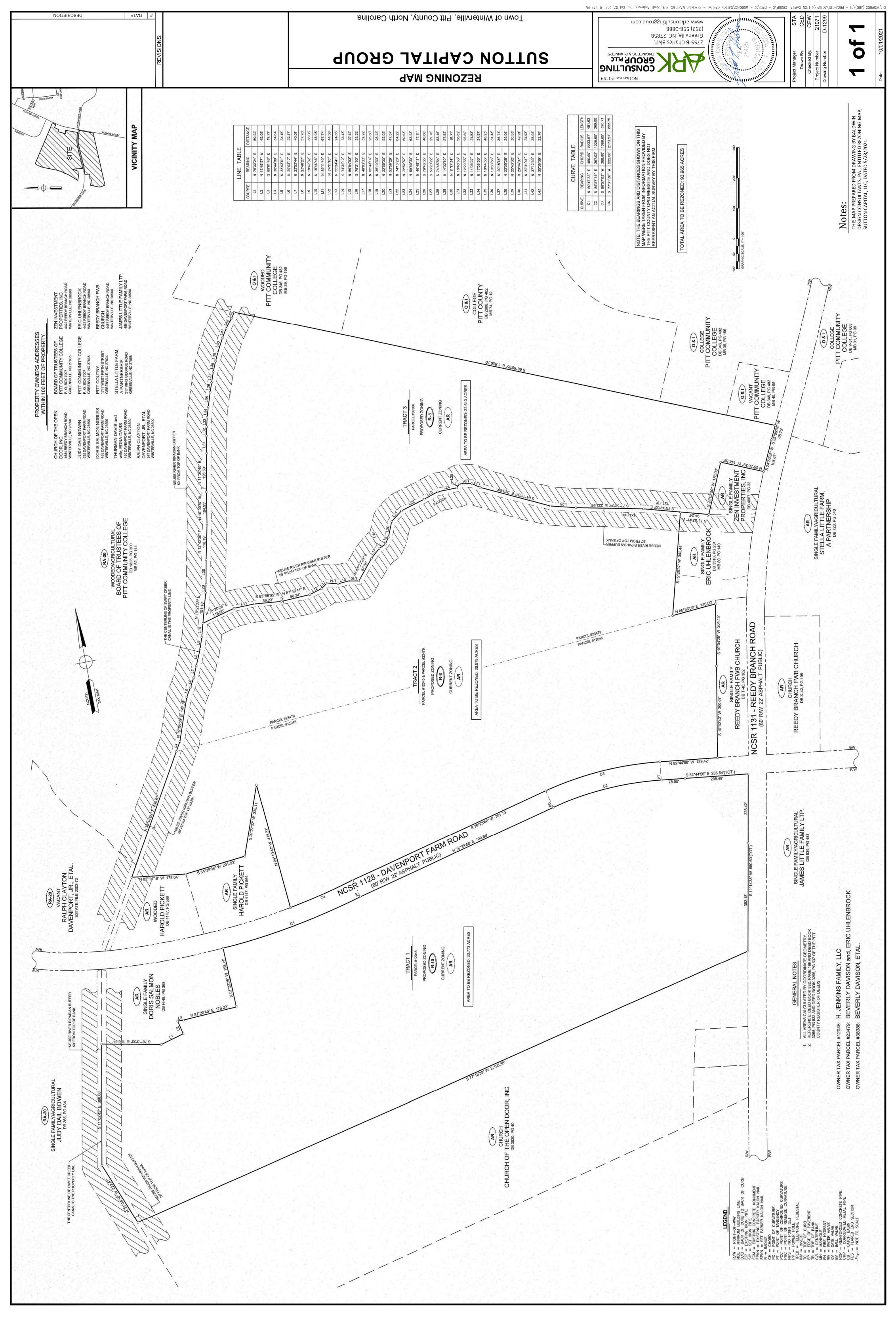
# **OWNER/AGENT STATEMENT**

Ι,	Darren Sutton	, being the Owner or Agent (if Agent, complete
section belo	ow) request that the attache	ed rezoning request be placed on the agenda of the Planning and Zoning
Board meet	ting scheduled for7	/19/_2021
zoning ordi	nance my result in the rez	dress any item in the zoning amendment application requirements of the coning request not meeting the minimum submission requirements and will submission at the next regular review cycle.
72	1 Son	7/19/2021
Signature <sub>48</sub>	7A9D72466	Date
	NOTARIZED STATEM	BEHALF OF THE PROPERTY OWNER MUST HAVE A IENT FROM THE PROPERTY OWNER GIVING THEM THE ON THE OWNER'S BEHALF.
I, _	Beverly Davison, Janet H	Hare, Joan Neitz, & Eric Uhlenbrock, being the Owners of the property
described h	erein, do hereby authorize	<u>Darren Sutton &amp; Scott Anderson</u> as agents for the purpose of
this applica		
	not Have	7-17-2021 Date
Sworn to an	nd subscribed before me, t	this 17 day of July , 2021.
		Lisa ann Bell Notary Public
My Comm	ission Expires:	
12-3	1-2024	MOTARY AND BELL MANAGEMENT OF THE STREET
	•	NOTARY PUBLIC 297 NOTARY PUBLIC 297 NY COMMISSION IN INC.

# **OWNER/AGENT STATEMENT**

	Ι,	Darren Sutton				_, being	the Owner or Agent (if Agent, complete
sectio	n below)	request that the att	ached rezo	oning	request	be placed	d on the agenda of the Planning and Zoning
Board	l meeting	scheduled for	7_/	19	/2	021	·
zonin be ret	g ordinan	stand that failure to ace my result in the me for revision and	rezoning	reque	st not me	ecting the	amendment application requirements of the eminimum submission requirements and will review cycle.  7/21/21  Date
NOT	NO		EMENT	FRO	M THE	PROPE	RTY OWNER MUST HAVE A RTY OWNER GIVING THEM THE ALF.
	I, _ <del>Bc</del>	verly Davison, Jan	et Hare, Jo	an N	eitz, & <del>I</del>	Bric Uhle	anbrock, being the Owners of the property
descri	bed here	in, do hereby autho	rize Darre	en Su	tton & Se	cott Ande	as agents for the purpose of
Signa	//	an New	to	7		·	JUN 7-23-21 Date
Sworr	n to and s	ubscribed before m	Hotan	1000	3 IIIIIIIIIIIIIIIIIIIIIIIIIIIIIIIIIIII	_day of_ ma B.	July , 20 21.
		on Expires:	County County	Vini	otary	Public	

OWNER/AG	ENTSTATEME	11				
Ť.	Darren Sutton			beir	ng the Owne	er or Agent (if Agent, complete
*>			ning ted	uest he plac	ced on the a	genda of the Planning and Zoning
	scheduled for					
Zoning ordina	stand that failure to nce my result in the me for revision an	rezoning r	equest no	ot meeting	ine minimui Iar review c	nt application requirements of the m submission requirements and wil ycle.
$\mathcal{D}$	1 Atta	_			7/	27/21
Signature	0. 2700				Date	
NO AU	TARIZED STAT THORITY TO A	EMENT F	ROM T IE OWN	HE PROP	ERTY OW HALF.	NER MUST HAVE A NER GIVING THEM THE
						eing the Owners of the property
described herein	, do hereby autho	rize_Darre	Sutton	& Scott Ar	derson	as agents for the purpose of
this application						
6 2						
Signature					_ 7	-20-21
					Date	
Sworn to and sub	scribed before m	e, this	20	day o	f July	, 20 <u>21</u>
			No	tary Public	5	Inen
My Commission E	хрігеs:					
12-16.20	023			STATE A	NY DIVEN	A CONTRACTOR OF THE PARTY OF TH
				WWW. P.T.	AUBLIO COUNTY	ON MAIN



# LEGAL DESCRIPTION OF PROPERTY TO BE REZONED FROM AR TO R-10 SUTTON CAPITAL, LLC TRACT 1 WINTERVILLE TOWNSHIP, PITT, NC MAY 28, 2021

Beginning at a point on the western right-of-way of NCSR 1131 (Reedy Branch Road), said point being the northeastern corner of the Church of the Open Door, Inc. Property as described in Deed Book 3930, Page 40 of the Pitt County Register of Deeds, said point also being located S 11°14'38" W 580.60' as measured along the western right-of-way of NCSR 1131 (Reedy Branch Road) from a point where the western right-of-way of NCSR 1131 (Reedy Branch Road) intersects the southern right-of-way of NCSR 1128 (Davenport Farm Road). From the above described beginning, so located, running thence as follows:

Leaving the western right-of-way of NCSR 1131 (Reedy Branch Road) and with the northern line of above referenced Church of the Open Door, Inc. Property, S 77°15'38" W 2,196.36', thence N 21°04'34" W 222.47', thence N 11°02'43" E 398.00', thence S 78°13'33" E 196.64', thence N 75°02'24" E 80.22', thence N 12°48'57" W 45.08', thence S 89°01'48" E 19.71', thence N 87°20'49" E 178.23', thence N 01°22'25" W 198.14' to a point on the curved southern right-of-way of NCSR 1128 (Davenport Farm Road), thence with the curved southern right-of-way of NCSR 1128 (Davenport Farm Road), an arc distance of 481.63', said curve to the left having a radius of 2,233.57' and a chord bearing N 80°47'33" E 480.69' to the point of tangency, thence N 76°23'48" E 700.66' to the point of curvature, thence with a curve to the right an arc distance of 369.00', said curve having a radius of 1,026.65' and a chord bearing N 86°57'16" E 367.02' to the point of tangency, thence S 82°44'56" E 78.05', thence leaving the southern right-of-way of NCSR 1128 (Davenport Farm Road), S 11°11'48" W 228.82', thence S 82°51'42" E 208.33' to a point on the western right-of-way of NCSR 1131 (Reedy Branch Road), thence with the western right-of-way of NCSR 1131 (Reedy Branch Road), S 11°14'38" W 352.18' to the point of beginning containing 32.682 acres and being a portion of the property described in Deed Book 882, Page 199 of the Pitt County Register of Deeds.

# LEGAL DESCRIPTION OF PROPERTY TO BE REZONED FROM AR TO R-8 SUTTON CAPITAL, LLC TRACT 2 WINTERVILLE TOWNSHIP, PITT, NC MAY 28, 2021

Beginning at a point on the northern right-of-way of NCSR 1128 (Davenport Farm Road), said point being the southwestern corner of the Reedy Branch FWB Church as described in Deed Book T-40, Page 302 of the Pitt County Register of Deeds. From the above-described beginning, so located, running thence as follows:

With the northern right-of-way of NCSR 1128 (Davenport Farm Road), N 82°44'56" W 189.42' to the point of curvature, thence with a curve to the left an arc distance of 390.71', said curve having a radius of 1,086.65' and a chord bearing S 86°57'03" W 388.60' to the point of tangency, thence S 76°23'48" W 701.73' to the point of curvature, thence with a curve to the right an arc distance of 222.75', said curve having a radius of 2,173.57' and a chord bearing S 77°31'36" W 388.60', thence leaving the northern right-of-way of NCSR 1128 (Davenport Farm Road), N 04°19'44" W 418.31', thence S 20°27'52" W 238.11', thence S 84°39'36" W 201.92', thence N 82°14'18" W 178.64', thence N 30°44'09" E 439.61', thence N 30°44'09" E 34.64', thence N 19°56'50" E 147.78', thence N 33°03'01" E 34.15', thence N 29°03'17" E 32.17', thence N 23°53'44" E 40.01', thence N 23°48'27" E 57.70', thence N 18°47'32" E 38.03', thence N 15°46'46" E 45.98', thence N 75°30'25" E 113.66', thence N 89°11'40" E 67.74', thence S 83°58'05" E 89.23', thence N 87°49'41" E 96.34', thence N 74°11'10" E 44.56', thence N 55°24'41" E 24.83', thence S 74°32'12" E 36.13', thence N 86°54'53" E 37.12', thence S 79°21'53" E 32.32', thence N 40°21'25" E 87.05', thence N 49°03'33" E 39.92', thence N 65°43'14" E 25.50', thence N 35°19'30" E 25.23', thence N 22°55'00" E 53.03', thence N 53°56'29" E 47.57', thence N 74°13'20" E 84.22', thence N 72°52'57" E 50.63', thence N 89°50'30" E 63.23', thence N 46°48'11" E 17.11', thence S 79°43'35" E 40.06', thence S 53°20'22" E 29.76', thence S 64°11'04" E 240.69', thence S 74°45'54" E 83.46', thence S 77°52'04" E 222.95', thence S 73°47'02" E 121.19', thence S 15°25'37" W 342.44', thence N 85°58'08" E 146.00', thence S 10°04'25" W 204.15', thence S 10°32'42" W 300.67' to the point of beginning containing 37.579 acres and being a portion of the properties described in Deed Book 3265, Page 532 and Deed Book 882, Page 199 both of the Pitt County Register of Deeds.

# LEGAL DESCRIPTION OF PROPERTY TO BE REZONED FROM AR TO R-6 SUTTON CAPITAL, LLC TRACT 3 WINTERVILLE TOWNSHIP, PITT, NC MAY 28, 2021

Beginning at a point on the western right-of-way of NCSR 1131 (Reedy Branch Road), said point being the southeastern corner of the Pitt Community College Property as described in Deed Book 346, Page 482 and recorded in Map Book 49, Page 95 both of the Pitt County Register of Deeds. From the above-described beginning, so located, running thence as follows:

With the western right-of-way of 1131 (Reedy Branch Road), S 25°50'32" W 48.75' and S 24°50'56" W 108.87', thence leaving the western right-of-way of NCSR 1131 (Reedy Branch Road), N 66°26'39" W 144.82', thence S 24°03'50" W 176.06', thence N 73°53'34" W 94.24', thence N 73°47'02" W 121.19', thence N 77°52'04" W 222.95', thence N 74°45'54" W 83.46', thence N 64°11'04" W 240.69', thence N 53°20'22" W 29.76', thence N 79°43'35" W 40.06', thence S 46°48'11" W 17.11', thence S 89°50'30" W 63.23', thence S 72°52'57" W 50.63', thence S 74°13'20" W 84.22', thence S 53°56'29" W 47.57', thence S 22°55'00" W 53.03', thence S 35°19'30" W 25.23', thence S 65°43'14" W 25.50', thence S 49°03'33" W 39.92', thence S 40°21'25" W 87.05', thence N 79°21'53" W 32.32', thence S 86°54'53" W 37.12', thence N 74°32'12" W 36.13', thence S 55°24'41" W 24.83', thence S 74°11'10" W 44.56', thence S 87°49'41" W 96.34', thence N 83°58'05" W 89.23', thence S 89°11'40" W 67.74', thence S 75°30'25" W 113.66', thence N 16°21'28" E 101.18', thence N 14°02'10" E 27.83', thence N 11°17'34" E 81.71', thence N 12°42'30" E 118.19', thence N 10°00'57" E 104.93', thence N 11°30'49" E 126.50', thence N 10°48'53" E 58.62', thence N 12°29'35" E 28.89', thence N 14°05'27" E 31.83', thence N 17°05'33" E 34.87', thence N 18°44'53" E 48.23', thence N 19°30'56" E 31.43', thence N 20°18'18" E 36.74', thence N 23°05'28" E 35.06', thence N 25°43'32" E 30.53', thence N 29°04'07" E 49.91', thence N 32°41'41" E 31.93', thence N 37°12'33" E 38.03', thence N 35°36'39" E 22.76', thence S 66°58'35" E 1.820.79' to the point of beginning containing 22.613 acres and being a portion of the property described in Deed Book 3265, Page 537 of the Pitt County Register of Deeds.

# LEGAL DESCRIPTION OF PROPERTY TO BE REZONED FROM AR TO NC SUTTON CAPITAL, LLC TRACT 4 WINTERVILLE TOWNSHIP, PITT, NC MAY 28, 2021

Beginning at a point where the southern right-of-way of NCSR 1128 (Davenport Farm Road) intersects the western right-of-way of NCSR 1131 (Reedy Branch Road). From the above-described beginning, so located, running thence as follows:

With the western right-of-way of NCSR 1131 (Reedy Branch Road), S 11°14'38" W 228.42', thence leaving the western right-of-way of NCSR 1131 (Reedy Branch Road), N 82°51'42" W 208.33', thence N 11°11'48" E 228.82' to a point on the southern right-of-way of NCSR 1128 (Davenport Farm Road), thence with the western right-of-way of NCSR 1128 (Davenport Farm Road) S 82°44'56" E 208.49' to the point of beginning containing 1.091 acres and being a portion of the property described in Deed Book 882, Page 199 of the Pitt County Register of Deeds.



#### **MEMORANDUM**

To: Mr. Darren Sutton Sutton Capital Group

From: Kevin Dean, P.E.

Kimley-Horn and Associates, Inc.

Date: August 2, 2021

Subject: Davenport Farm Road Residential - Traffic Assessment



8/2/2021

Kimley-Horn has performed a Traffic Assessment for the proposed Davenport Farm Road Residential project located on the north and south sides of Davenport Farm Road west of Reedy Branch Road in Winterville, North Carolina. As currently envisioned the project proposes the construction of approximately 215 single family homes with access along Reedy Branch Road and Davenport Farm Road, and project build-out is anticipated in 2027.

This report presents trip generation, distribution, traffic analyses, and recommendations for transportation improvements required to meet anticipated traffic demands in conjunction with the proposed development in the 2027 study year.

## Study Area

The following intersections were included in this analysis:

- Davenport Farm Road at Reedy Branch Road
- Reedy Branch Road at Site Driveway
- Davenport Farm Road at Site Driveway

**Figure** 1 shows the existing laneage at the intersection of Reedy Branch Road and Davenport Farm Road.

# **Existing and Background Traffic**

Weekday 13-hour (6:00 AM to 7:00 PM) turning movement counts collected on February 14, 2019 were obtained from the North Carolina Department of Transportation (NCDOT) online traffic count database. Based on discussion with Town staff and NCDOT, a 2% annual growth rate was applied to the count volumes up to the baseline year 2021 to estimate existing year volumes. It should be noted that while these counts were collected prior to the opening of the NC 11 Bypass, these counts were determined to be more appropriate for use in this evaluation than collecting counts in current conditions when schools are not in session.

To calculate projected background traffic volumes, a 2% annual growth rate was applied up to the study year 2027. Town staff indicated that no specific approved development traffic was required for inclusion beyond that background growth.



**Figure 2** shows the existing peak hour traffic volumes and **Figure 3** shows the projected (2027) background peak hour traffic volumes at the study intersections.

## **Trip Generation and Assignment**

The trip generation potential of the proposed development was determined using the traffic generation data published in the *ITE Trip Generation Handbook* (Institute of Transportation Engineers, Tenth Edition, 2017). As shown below in <u>Table 1</u>, the proposed Davenport Farm Road Residential development is expected to generate 2,104 new trips on a typical weekday, with 157 new trips during the AM peak hour and 212 new trips during the PM peak hour. While there is the potential that portions of the project may be developed as age-restricted or "age-targeted" homes, which have been found to generate fewer trips than traditional single family homes, the analysis was performed assuming all single family units in order to be conservative.

	Table 1 ITE Traffic Generation (Vehicles)							
Land				Daily	AM Pea	ak Hour	PM Pe	ak Hour
Use Code	Land Use	Intensity		Total	ln	Out	In	Out
210	Single Family Detached Housing	215	d.u.	2,104	39	118	134	78

It is our understanding that the current zoning permits the construction of approximately 180 single-family homes, which would be expected to generate approximately 1,786 trips on a typical weekday with 133 trips during the AM peak hour and 179 trips during the PM peak hour. As such, this proposed rezoning is anticipated to result in only 318 additional daily trips, 24 additional AM peak hour trips, and 33 additional PM peak hour trips.

# **Trip Distribution and Assignment**

The proposed generated trips were assigned to the surrounding roadway network. The directional distribution and assignment were based on land uses and existing travel patterns in the area.

- 40% to/from the east on Davenport Farm Road
- 25% to/from the west on Davenport Farm Road
- 20% to/from the north on Reedy Branch Road
- 15% to/from the south on Reedy Branch Road

Figure 4 shows the site traffic distribution and percent assignment for the new site trips.

# Site Trip Development and Build-out Traffic

The site-generated trips were added to the projected (2027) background peak hour traffic volumes to obtain the projected (2027) build-out peak hour traffic volumes.

Figure 5 shows the projected (2027) build-out peak hour traffic volumes at the study intersections.



# **Capacity Analysis**

Capacity analyses were performed using Synchro Version 10 software. Synchro intersection level-of-service (LOS) reports are attached. Table 2 summarizes the LOS for the study intersections.

Table 2 Level-of-Service Summary				
Condition	AM Peak Hour LOS (Delay)	PM Peak Hour LOS (Delay)		
Davenport Farm Road	d at Reedy Branch Ro	pad		
Existing (2021) Traffic – All-Way Stop	F (78.3)	F (89.1)		
Background (2027) Traffic – All-Way Stop	F (140.3)	F (144.6)		
Build-out (2027) Traffic – All-Way Stop	F (182.7)	F (180.8)		
Build-out (2027) Traffic – Signalized	C (28.6)	C (27.4)		
Reedy Branch Road at Site Driveway (Unsignalized)				
Build-out (2027) Traffic	EB – B (13.6) NBL – A (7.9)	EB – B (13.9) NBL – A (8.4)		
Davenport Farm Road at Site Driveway (Unsignalized)				
Build-out (2027) Traffic	NB – C (17.2) SB – C (23.3) EBL – A (8.1) WBL – A (8.7)	NB – C (20.3) SB – D (30.3) EBL – A (8.6) WBL – A (8.7)		

Analyses indicate that the existing intersection of Reedy Branch Road at Davenport Farm Road currently operates with long delays and queues in the peak hours. Long delays and queues are expected to continue in the future traffic conditions if the intersection remains in the current all-way stop configuration. However, based on the turning movement count data from February 2019, a preliminary traffic signal warrant analysis indicate that the Manual on Uniform Traffic Control Devices 4-hour vehicular volume warrants are currently satisfied at this intersection. The intersection is projected to meet the 8-hour vehicular volume warrants at build-out of the proposed development. With a traffic signal in place, this intersection is expected to operate acceptably at project build-out.

Analyses indicate that the site driveways are also expected to operate at acceptable LOS and with no queuing issues at project build-out.



#### Recommendations

Based on the analysis presented herein, the following improvement is recommended to be performed to address existing network conditions and accommodate anticipated site-generated traffic:

#### Reedy Branch Road at Davenport Farm Road:

Install a traffic signal if warranted and approved by the Town and NCDOT

**Figure 6** shows the future roadway laneage.

Should you have any questions or comments, please do not hesitate to contact me at (919) 678-4185 or <a href="mailto:kevin.dean@kimley-horn.com">kevin.dean@kimley-horn.com</a>.

Attachments: Conceptual Site Plan, Figures 1-6, Traffic Count Data, Trip Generation, Volume

Development Worksheets, Synchro LOS Reports



# Town of Winterville Planning Department Zoning Staff Report

### **GENERAL INFORMATION**

APPLICANT	Sutton Capital Group, LLC	
HEARING TYPE	Rezoning Request	
REQUEST	Agricultural-Residential (AR) to R-10 CD and R-8 CD	
CONDITIONS	n/a	
LOCATION	Intersection of Reedy Branch Rd. and Davenport Farm Rd.	
PARCEL ID NUMBER(S)	12045; 23479; 38386	
PUBLIC NOTIFICATION	Adjacent property owners were mailed notification of the rezoning request on October 12, 2021. Notification was posted on site on October 11, 2021. 20 properties were mailed notification.	
TRACT SIZE	94.372 acres	
TOPOGRAPHY	Flat	
VEGETATION	Partially Cleared / Agricultural; Partially Wooded	

# **SITE DATA**

EXISTING USE	Agricultural / Vacant

ADJACENT PROPERTY	ZONING	ADJACENT LAND USE
N	O&I	PCC/Wooded
E	AR	Single Family/Church
W	AR/RA-20 (Greenville Zoning)	Single Family/Agricultural
S	AR	Church

#### **ZONING DISTRICT STANDARDS**

DISTRICT SUMMARIES	EXISTING	REQUESTED
ZONING DISTRICT DESIGNATION	AR	R-10 CD; R-8 CD
MAX DENSITY	n/a	n/a
TYPICAL USES	Low-density residential and agricultural uses; where urban development is expected.	Medium Density; single-family residential; single-family; limited home occupations.



#### **SPECIAL INFORMATION**

OVERLAY DISTRICT	N/A
ENVIRONMENTAL / SOILS	Potential wetlands
FLOODPLAIN	N/A
STREAMS	(50' Riparian Buffer along tributary off of Swift
	Creek) Stream feature located internally and
	along western property line.
OTHER	If >1 acre is disturbed, site must meet Phase 2
	stormwater requirements and provide Soil
	Erosion and Sedimentation Control Permit
SITE PLAN REQUIREMENTS	Subdivision plan required

<sup>\*\*</sup>These regulations may not reflect all requirements for all situations. See the Town of Winterville Zoning Ordinance for all applicable regulations for site requirements for this zoning district.

#### **LANDSCAPING & BUFFER REQUIREMENTS**

Development must meet requirements of the Zoning Ordinance (Article X-A. Vegetation and Buffering Requirements).

#### **TRANSPORTATION**

STREET CLASSIFICATION	Reedy Branch/Davenport Farm— NCDOT Roads
SITE ACCESS	All access must be designed and constructed to
	meet the Town of Winterville / NCDOT standards.
TRAFFIC COUNTS	Davenport Farm Rd- 8500
(per NCDOT Annual Average Daily Traffic Map)	Reedy Branch Rd- 6700
TRIP GENERATION	N/A
SIDEWALKS	Required.
TRAFFIC IMPACT STUDY (TIS)	Recommended. (submitted)
STREET CONNECTIVITY	N/A
OTHER	N/A



#### **MPACT ANALYSIS**

#### **Land Use Compatibility**

The proposed R-10 and R-8 zoning districts would allow land uses that are compatible with the general character of the area.

#### **Town of Winterville Comprehensive Land Use Plan Policies**

The Future Land Use Map designates this property as an Urban Neighborhood character area. The requested **R-10 and R-8** zoning districts are generally consistent with this character area as defined by the future land use designation.

#### Comprehensive Land Use Plans - Recommendations & Implementation

#### **Urban Neighborhood - General Character:**

• Somewhat higher density, predominantly single family detached residential housing. This land use type was identified as one that is appropriate and valued. This flexible land use type is appropriate for many parts of the planning area.

#### Land Use – 5.2 Encourage open space and amenities in new development:

• The applicant is proposing an amenity area with pool and cabana (condition 7).

Economic Development – 3.1 Support rezonings to residential uses in the Suburban Residential and Urban Neighborhood areas identified on the future land use map.

#### **Economic Development – Policy 5 – Promote retirement-focused living:**

 The applicant has stated that a portion of the R-8 CD will be retirement age targeted housing.

Infrastructure and Mobility – 1.5 Coordinate with NCDOT and private development to upgrade four-way stop intersections with traffic lights and/or turn lanes as needed.

• The applicant has committed to installing a traffic signal at the four-way intersection located at Reedy Branch Road and Davenport Farm Road (condition 10).

#### Infrastructure and Mobility – 2.4 Require sidewalks in new developments.

• The proposed development will provide sidewalks on both sides of the streets (condition 9).

Parks and Natural Resources – 5.6 Obtain greenway easements wherever possible, including in sewer and public utility corridors; a minimum easement width of 30 feet wide wherever shown on the greenway master plan.



• The applicant is dedicating a 30' Greenway Easement along Swift Creek (condition 6).

#### Parks and Natural Resources - Policy 6: Encourage quality open space.

 Conservation subdivision design includes open space and amenities. The applicant is utilizing a conservation subdivision design and maximizing open space and providing amenities.

#### STAFF ANALYSIS AND RECOMMENDATION

#### **Community Outreach**

Applicant is encouraged to discuss this proposed rezoning with owners of surrounding properties.

#### **Traffic Impact / Analysis**

The existing traffic patterns on Davenport Farm Road and Reedy Branch Road tend to be congested, especially during peak hours. This is due to the roads being two lane and having a four-way stop at the intersection. The applicant has provided a traffic impact assessment, which recommends the installation of a traffic signal at the intersection of Reedy Branch Road and Davenport Farm Road. The applicant has made this a condition of the rezoning request and plans to install the traffic signal upon NCDOT review and approval.

#### **Staff Analysis**

The 94.372-acre property is currently being used for agriculture. The property North of the request is zoned O&I and is partially wooded but also used for a college campus (PCC). West of the request is zoned AR/RA-20(Greenville Zoning), partially being vacant and partially containing single-family homes. South of the request is zoned AR and is being used as a church campus (Open Door Church). East of the request is zoned AR and is single-family residential.

The R-10 and R-8 rezoning request is consistent with the intent and purpose of the Zoning Ordinance, the Future Land Use Plan and is generally compatible with the existing development and trends in the surrounding area. The combination of the proposed R-10 and R-8 zoning districts fall within the density recommendations provided within the Urban Neighborhood character area.

#### Staff Recommendation

Staff recommends **approval** of the rezoning request for the 94.372 acres from AR to R-10 CD and R-8 CD.



Item Section: Consent Agenda

Meeting Date: November 8, 2021

Presenter: Bryan Jones, Planning Director

#### Item to be Considered

Subject: Kenneth Allen Annexation - 386 Vernon White Road (Parcel 33103).

Action Requested: Direct Town Clerk to Investigate the Sufficiency of Annexation.

Attachment: Annexation Petition, Annexation Map, Legal Description, Resolution 21-R-111, and Draft

Certification of Sufficiency.

Prepared By: Bryan Jones, Planning Director

Date: 10/27/2021

#### **ABSTRACT ROUTING:**

☑ TC: <u>11/1/2021</u> ☑ Final: <u>tlp - 11/3/2021</u> ☑ Final

# **Supporting Documentation**

Kenneth Allen, property owner of 386 Vernon White Road (Parcel 33103), is applying for annexation into the Town limits.

Location: Vernon White Road west of its intersection with Old Tar Road.

Size: 0.727 Acres

Zoned: AR

#### Annexation Process:

- ❖ 1<sup>st</sup> Council Meeting: Direct Town Clerk to Investigate the Sufficiency of the Annexation (11/8/21).
- ❖ 2<sup>nd</sup> Council Meeting: Schedule a Public Hearing for the Annexation (12/13/21).
- ❖ 3<sup>rd</sup> Council Meeting: Hold Public Hearing on the Annexation (1/10/22).

**Budgetary Impact: TBD** 

**Recommendation**: Direct Town Clerk to Investigate Sufficiency of Annexation.

#### PETITION REQUESTING ANNEXATION

Date:	2	24/2021	
_			

To the Mayor and Town Council of the Town of Winterville:

- 1. We the undersigned owners of real property respectfully requested that the area described in Paragraph 2 below be annexed to the Town of Winterville.
- 2 The area to be annexed is contiguous to the Town of Winterville and the boundaries of such territory are as follows:

Description

SEE ATTACHED LEGAL DESCRIPTION

Name Kenneth Allen Signature Kent Allen	Address 386 Vermon White Rd. Winterville, NC 28690
Name Sally H. Allen Signature Sally H. Ollen	Address 386 Vermon White Pd. Winterville, NC 28590
Name	Address
Signature	





# Kenneth & Sally Allen Property Annexation Legal Description


LYING AND BEING IN WINTERVILLE TOWNSHIP, PITT COUNTY, NORTH CAROLINA NEAR THE INTERSECTION OF VERNON WHITE ROAD (NCSR 1130) AND BRASELTON DRIVE, SAID PROPERTY BEING MORE PARTICULARLY DESCRIBED AS FOLLOWS:

BEGINNING AT AN EXISTING IRON PIPE IN THE SOUTHERN RIGHT-OF-WAY OF VERNON WHITE ROAD, SAID POINT LYING S-78-25-06 E 3664.84 FEET FROM N.C.G.S.M. "REEDY" HAVING NAD 83(2001) GRID COORDINATES N (Y) = 656,283.99 E (X) 2,474,446.87; THENCE ALONG SAID RIGHT-OF-WAY S 61-18-22 E 155.00 FEET TO A NEW PK NAIL; THENCE LEAVING SAID RIGHT-OF-WAY S 10-28-18 W 215.00 FEET TO AN EXISTING IRON PIPE; THENCE N 61-25-09 W 154.66 FEET TO AN EXISTING IRON PIPE; THENCE N 10-24-40 E 215.40 FEET TO THE POINT AND PLACE OF BEGINNING CONTAINING 0.727 ACRES MORE OR LESS.

Corporate Offic

324 Evans St Greenville NC 27858 www.eastgroup.com

Tel 252.758.3746 Fax 252.830.3954



ENGINEERING

ARCHITECTURE

SURVEYING

TECHNOLOGY

# RESOLUTION DIRECTING THE TOWN CLERK TO INVESTIGATE A PETITION RECEIVED UNDER NCGS 160A-31

# KENNETH ALLEN ANNEXATION - 386 VERNON WHITE ROAD PARCEL 33103

**WHEREAS**, a petition requesting annexation of an area described in said petition was received February 24, 2021 by the Town Council; and

**WHEREAS**, NCGS 160A-31 provides that the sufficiency of the petition shall be investigated by the Town Clerk before further annexation proceedings may take place; and

**WHEREAS**, the Town Council of the Town of Winterville seems it advisable to proceed in response to this request for annexation.

**NOW, THEREFORE, BE IT RESOLVED** by the Town Council of the Town of Winterville that:

The Town Clerk is hereby directed to investigate the sufficiency of the above-described petition and to certify as soon as possible to the Town Council the result of the investigation.

Adopted this the 8th day of November 2021.

	Douglas A. Jackson, Mayor			
ATTEST:				
Donald Harvey, Town Clerk				

#### **CERTIFICATE OF SUFFICIENCY**

#### HOLLY GROVE, SECTION 2 PARCELS 07841 AND 85535

To the Town Council of the Town of Winterville, North Carolina:

I, Donald Harvey, Town Clerk, do hereby certify that I have investigated the petition attached hereto and have found as a fact that said petition is signed by all owners of real property lying in the area described herein, in accordance with NCGS 160A-58.1.

In witness whereof, I have hereunto set my hand and affixed the seal of the Town of Winterville this the 9<sup>th</sup> day of November 2021.

ATTEST:		
Donald Harvey, Tow	vn Clerk	



Item Section: Consent Agenda

Meeting Date: November 8, 2021

Presenter: Chief Ryan Willhite, Winterville Police.

### Item to be Considered

Subject: Noise Ordinance-Update.

Action Requested: Schedule the Public Hearing for December 13, 2021.

Attachment: N/A.

Prepared By: Terri L. Parker, Town Manager Date: 10/27/2021

ABSTRACT ROUTING:

☑ TC: <u>11/1/2021</u> ☑ TM: <u>10/7/2021</u> ☑ Final: <u>tlp - 10/7/2021</u>

# **Supporting Documentation**

Chief Willhite and Staff is updating the Town's Noise Ordinance. A Public Hearing on applicable Ordinance amendment(s) is to be scheduled for December 13, 2021.

**Budgetary Impact:** TBD.

**Recommendation**: Schedule the Public Hearing for December 13, 2021.



Item Section: Consent Agenda

Meeting Date: November 8, 2021

Presenter: David Moore, Fire Chief

#### Item to be Considered

Subject: Appointment to Local Firefighter's Relief Fund Board of Trustees.

Action Requested: Appointment.

Attachment: None.

Prepared By: David Moore, Fire Chief Date: 11/1/2021

**ABSTRACT ROUTING:** 

☑ TC: <u>11/1/2021</u> ☑ TM: <u>11/3/2021</u> ☑ Final: <u>tlp - 11/3/2021</u>

# **Supporting Documentation**

In accordance with General Statute §58-84-30, the Mayor and Board of Aldermen elect two members of the Local Firefighter's Relief Fund Board of Trustees.

One seat must be filled due to the vacancy left by the loss of David Hooks. The following is the General Statute that relates to appointments to the Local Firefighters Relief Fund Board of Trustees.

§ 58-84-30. Trustees appointed; organization. For each county, town or city complying with and deriving benefits from the provisions of this Article, there shall be appointed a local board of trustees, known as the trustees of the local Firefighters' Relief Fund, to be composed of five members, two of whom shall be elected by the members of the local fire department who are qualified as beneficiaries of such fund, two of whom shall be elected by the mayor and board of aldermen or other local governing body, and one of whom shall be named by the Commissioner of Insurance. Their selection and term of office shall be as follows: (1) The members of the fire department shall hold an election to elect two representatives to the board to serve at the pleasure of the members of the department. The elected representatives may serve until their resignation or until the department holds an election to replace them. Board members elected pursuant to this subdivision shall be either (i) residents of the fire district or (ii) active or retired members of the fire department. (2) The mayor and board of aldermen or other local governing body shall appoint two representatives to the board to serve at the pleasure of the governing body. Board members appointed pursuant to this subdivision shall be residents of the fire district. (3) The Commissioner of Insurance shall appoint one representative to serve as trustee who shall serve at the pleasure of the Commissioner. The member appointed pursuant to this subdivision shall be either (i) a resident of the fire district or (ii) an active or retired member of the fire department. All of the above trustees shall hold office for their elected or appointed time, or until their successors are elected or appointed, and shall serve without pay for their services. They shall immediately after election and appointment organize by electing from their members a chairman and a secretary and treasurer, which two last positions may be held by the same person. The treasurer of said board of trustees shall give a good and sufficient surety bond in a sum equal to the amount of moneys in his hand, to be approved by the Commissioner of Insurance. The cost of this bond may be deducted by the Insurance Commissioner from the receipts collected pursuant to G.S. 58-84-10 before distribution is made to local relief funds. If the chief or chiefs of the local fire departments are not named on the board of trustees as above provided, then they shall serve as ex officio members without privilege of voting on matters before the board. (1907, c. 831, s. 6; C.S., s. 6068; 1925, c. 41; 1945, c. 74, s. 1; 1947, c. 720; 1949, c. 1054; 1973, c. 1365; 1985, c. 666, s. 64; 1987, c. 174, ss. 1, 5; 2007-246, s. 3; 2012-45, s. 2; 2014-64, s. 1(a); 2016-51, s. 3.)

Budgetary Impact: None.

**Recommendation**: Town Staff recommends that Anthony Klontz be appointed to the Local Firefighter's Relief Fund Board of Trustees for the Winterville Fire-Rescue-EMS Department.



Item Section: Old Business

Meeting Date: November 8, 2021

Presenter: Terri L. Parker, Town Manager

#### Item to be Considered

Subject: Cemetery Expansion Project Update.

Action Requested: Council Direction.

Attachment: Information of Cemetery Plot pricing and Associated Regulations.

Prepared By: Terri L. Parker, Town Manager Date: 10/27/2021

**ABSTRACT ROUTING:** 

☑ TC: <u>11/1/2021</u> ☑ TM: <u>11/3/2021</u> ☑ Final: <u>tlp - 11/3/2021</u>

# **Supporting Documentation**

- (A) Town Staff will give an update on the status of the Cemtery Expansion Project.
- (B) ) Discussion of Cemtery rules and regulations regarding the selling of plots and pricing thereof. Attached please find the rules and regulations that Council enacted regarding how cemetery plots are sold and to whom. Council will need to decide whether any changes are warranted for the new area. Staff has also contacted several area entities to get pricing information so that Council can also discuss and direct what plots are to be sold for moving forward once the expansion site is opened.

Staff stands ready to assist Council with said discussion and move forward with and associated changes.

**Budgetary Impact:** TBD.

Recommendation: Council Direction.



Town of Winterville November 8, 2021 Town Council Meeting

# X. OLD BUSINESS.

5. Cemetery Expansion Update and Recommendations:

SUBSECTION (A)

# Town of Winterville Cemetery Purchasing Policy

Cemetery plots will be sold to individuals who currently reside within the corporate limits and the extraterritorial jurisdiction of the Town of Winterville. An individual authorized to purchase cemetery plots pursuant to this section of the policy may purchase no more than four (4) cemetery plots annually.

Cemetery plots will also be sold to individuals who reside outside the corporate limits or the extraterritorial jurisdiction and who have a spouse, child, sibling or parent interred within the cemetery and can provide documentation to establish that relationship. An individual authorized to purchase cemetery plots pursuit to this section of the policy may purchase no more than two (2) cemetery plots.

No cemetery plot will be sold to any business corporation, company or commercial enterprise.

Note - Forms of acceptable documentation related to paragraph #2 of this regulation:

- ≈ Certified copy of birth certificate
- ≈ Certified copy of death certificate
- ≈ Affidavit from Purchaser
- ≈ Sworn statement from current Mayor, Councilmember or Town staff person

Adopted this 14th day of May, 2012.

Douglas A. Jackson, Mayor

ATTEST:

Jasman J. Smith, Town Clerk

CORPORAL SEAL

Final Draft Dated - 5-14-2012

				Fance				P
			Not for Sale	Not for Sale	n.	Not For Sale	Not For Sale	
			0	0	1021	0	0	0701
			0	0		0	0	
			0	0		0	0	
í-	Dail Jefant	1	Grubbs,	Grubbs,	1-1		Weathington,	1-
∞ Daughte	Dail, Infant Daughter	133	James Edwards	Charles A	34	0	John Lewis	149
	Dail, Walter Ashley		Grubbs, Doris Ormond	Grubbs, Annie W		0	Wethington, Lois Smith	
	0		Grubbs, Cora Clair	Houle, Maurice J		0	Tripp, Wilry J	
	0		McLawhorn, Lizzie G	Houle, Julia G		0	Tripp, Bessie Lewis	
į.		1.	<u></u>	la a	las i			1.
119	Hardison, John Thurman	132	May, Gladys Adell	Smith, Charlie C	135	May, Ella V	0	148
	0		May, David W	Smith, Mary Elizebeth		May, Hazard H	0	
	0		May, John R	Nobles, John Donald		May, Ada Credle	0	
	0		Hardy, Mary	Joseph		May, Sue Credle	0	
	Brann, William Allen			I IIIIII				•
120	0	131	Boyd, Angela	Letchworth, Joe	136	Howard	McLawhorn, R.L. Fate	147
	0		Boyd, Shelby	0		Bulluck, J	McLawhorn,	١
	Briley, Herman R		Ann	Carr, Ruffin		Mchlon Bulluck, Emma Mae	Beulah 0	
	0		0	Carr, Carrie B		0	0	
	Robison,	ı			Į			1
121	Queen H Robison,	Drive 130	McLawhom,	0	137	Rouse,	0	146
Γ	George W Savage,	6	Myrtle L Letchworth,	0	ľ	George L Rouse,	0	
	William Arthur Savage, Inez		Marcellus Letchworth,	Letchworth,		Malissa L Hall, Robert	0	
	Oglesby Savage,		Rosa Lee Letchworth,	Ada Gray Letchworth.		Virgil Hall, Hattie	Hall, Jr Robert	
	Edward	J	Luby J	Gordon Gray	ļ	Rouse Harrington,	Virgil	
_		1-	Crisp Charles	Upton, James	l÷	Claude Harrington,	0 Tucker, J	-ا
122	0	29	E	Haywood	38	Lillie W	Brooks Tucker, Letha	45
	Tripp, Linwood E		Dail, Eliza Crisp	Upton, Ruby Dail		Harrington, Letha B	Belle	
	Tripp, Mary Jo		Dail, Titus	Dail, William T		Ray	Brown, Robert Lee	ı
	Tripp, Judy Elaine		Suber, Robert Dale	Dail, Thomas Eugene		0	Brown, Bertha Briley	
123	Norris, Sallie	128	Tucker, Bruce	Worthington,	139	0	0	14
ω	Norris, Joe	"	Warren Tucker, B.W.	Lafayette Tucker, Mahlon		Worthington,	0	ľ
	Norris, Hazel		Tucker, Hattie	Guicker		Mary Dail		
	Bowen		M Tucker,	Thelma Goldock,		Harry Lafavette Worthington,	0	
	Norris, Tom		Nannis Loy	Margaret Tucker		Vera Hardee	0	
124	Forbes, Allen	127	0	0	140	0	0	143
	Forlines, Emmis D		0	0		Dempsey, Levy N	Mizelle, Sylvia Dempsey	
	Forlines, Mary Forbes		Buck, James E	0		Dempsey, Mamie Butts	0	
	0		Buck, Rippie J	0		0	0	
			Hodges, James A		1:			1
125	Rouse, Infant	126	0	0	141	0	0	142
	Rouse, Linwood		Hodges, Noah	0		Mclawhorn,	0	
	Ishmal		Oswald		ı	Cora Waiston		1

Mini - centery expansions Murch 8, 2017 - PCRS March 8, 2017 - PCRS March 1, 2017 cmail - higher in Yellow.

#### Terri Parker

From:

Rhonda Barnes

Sent:

Friday, October 01, 2021 4:13 PM

To:

Terri Parker

Subject:

FW: Reedy Branch Cemetery - Additional Plots Grave Yard - 20140603 - minor expansion.pdf

Importance:

**Attachments:** 

High

Rhonda Barnes
Utility Billing Coordinator
Town of Winterville
2571 Railroad Street/P.O. Box 1459
Winterville, NC 28590
(252) 756-2221 - Phone
(252) 321-8455 - Fax
rhonda.barnes@wintervillenc.com

From: Terri Parker <terri.parker@wintervillenc.com>

Sent: Tuesday, March 07, 2017 10:39 AM

To: Mayor and Town Council < Mayorand Town Council@wintervillenc.com >

Cc: Finance Department <FinanceDepartment@wintervillenc.com>; Ben Williams <Ben.Williams@wintervillenc.com>;

Travis Welborn <travis.welborn@wintervillenc.com>; Robert Sutton <robert.sutton@wintervillenc.com>

Subject: FW: Reedy Branch Cemetery - Additional Plots

Importance: High

#### Good afternoon:

Attached please see the map that Staff has put together outlining twelve (12) plots that are available after abandoning the access drive/ROW at the southwestern corner as previously directed by Council. Please see the information highlighted below in yellow as that encompasses the stipulations outlining how said plots will be sold and the fact that they will be available starting at 8 am tomorrow, March 8, 2017. These plots will be sold on a "first come first serve" basis until gone.

Please let me know if you have any questions.

Have a great and I will see you tonight.

Terri

Terri L. Parker
Town Manager
Town of Winterville
2571 Railroad Street/P.O. Box 1459
Winterville, NC 28590

### (252) 215-2340 - Phone (252) 215-2451 - Fax terri.parker@wintervillenc.com



The contents of this e-mail (and any attachments) are confidential, may be privileged and may contain copyright material. You may only reproduce or distribute material if you are expressly authorized by us to do so. If you are not the intended recipient, any use, disclosure or copying of this email (and any attachments) is unauthorized. If you have received this e-mail in error, please notify the sender and immediately delete this e-mail and any copies of it from your system.



Think GREEN before you print

From: Ben Williams

Sent: Monday, March 06, 2017 11:23 AM

To: Terri Parker <terri.parker@wintervillenc.com>

Cc: Anthony Bowers <anthony.bowers@wintervillenc.com>; Travis Welborn <a travis.welborn@wintervillenc.com>;

Robert Sutton <robert.sutton@wintervillenc.com> Subject: Reedy Branch Cemetery - Additional Plots

#### Terri,

Attached is the updated map of the Reedy Branch Cemetery illustrating the twelve (12) additional plots (block 1020 and 1021) created as a result of abandoning the access drive/ROW at the southwestern corner as directed by Council. Finance Dept. will use this map for documenting the purchasing of the new plots.

As directed by Council, the plots are to be sold to Town residents only. In addition, only one plot can be purchased by each resident.

We do not have a "waiting/notification list" for residents interested in purchasing a plot. Therefore, I would recommend posting the availability of the new plots on the website making them available for purchase on Wednesday, 3/8/17 at 8:00am.

Let me know your thoughts.

-Ben

Ben E. Williams, AICP CEP **Assistant Town Manager** Town of Winterville 2571 Railroad Street/P.O. Box 1459 Winterville, NC 28590 (252) 215-2420 - Phone (252) 215-2465 - Fax ben.williams@wintervillenc.com

Pursuant to North Carolina General Statutes Chapter 132, Public Records, this electronic mail message and any attachments hereto, as well as any electronic mail message(s) that may be sent in response to it may be considered public record and as such are subject to request and review by anyone at any time.

The contents of this e-mail (and any attachments) are confidential, may be privileged and may contain copyright material. You may only reproduce or distribute material if you are expressly authorized by us to do so. If you are not the intended recipient, any use, disclosure or copying of this email (and any attachments) is unauthorized. If you have received this e-mail in error, please notify the sender and immediately delete this e-mail and any copies of it from your system.

# Winterville Town Council May 14, 2012 Regular Meeting Minutes

The Winterville Town Council met in a regular meeting on the above date at 7:00 PM in the Town Hall Assembly Room, with Mayor Douglas A. Jackson presiding. The meeting was called to order, followed by the invocation by Councilman Johnny Moye, which was followed by the pledge of allegiance. The following were present:

Mayor Douglas Jackson Mayor Pro-Tem Mark Smith Councilman Johnny Moye Councilman Ronald Cooper, Sr. Councilman Tony Moore Councilwoman Veronica Roberson Terri L. Parker, Town Manager Jasman Smith, Town Clerk Keen Lassiter, Town Attorney Alan Lilley, Planning Director Anthony Bowers, Finance Director Billy Wilkes, Police Chief Brad Black, IT Director Eric Lucas, Parks/Recreation & Public Works Director Mervin Taylor, Electric Utility Director Tom Harwell, Town Engineer

<u>APPROVAL OF AGENDA</u>: A motion was made by Councilwoman Roberson and seconded by Councilman Moye to approve the agenda as presented. Motion carried unanimously.

**WELCOME**: Mayor Jackson welcomed the public.

**RECOGNITION:** Parks/Recreation & Public Works Director Eric Lucas introduced the A.G. Cox Envirothon Club and distributed awards to the members.

#### INTRODUCTION OF NEW EMPLOYEES: None.

#### **PRESENTATIONS:**

 Update on the Depot Project – Jane Power, President, Winterville Historical and Arts Society, Inc. and Scott Power, NC Department of Cultural Resources, Historical Resources. Mrs. Jane Power, President of the Winterville Historical and Arts Society, Inc. and Mr. Scott Power of North Carolina Department of Cultural Resources, Historical Resources gave an update on the Depot Project. Mrs. Jane Power. Councilman Cooper asked how much money is needed to get the Depot running. Councilman Moore commented that the Depot looks good. No action was taken by the Council. the Planning and Zoning Board unanimously recommended adoption at their April 16, 2012 meeting.

Questions from the Town Council were addressed and answered concerning the Proposed Amendment of Zoning Ordinance Article VI, Section 6.5, Special Requirement 19. Mayor declared public hearing open and comments were solicited from the audience. No one spoke in favor of the amendment. Mr. T.C. Gaylord, Jr. spoke in opposition of the amendment. He stated that the Pilgreens Business was storing wrecked and salvaged vehicles. Mr. T.C. Gaylord, Jr. requested that the Town Council deny the proposed Amendment of Zoning Ordinance Article VI, Section 6.5, Special Requirement 19. Mayor declared the public hearing closed.

Discussion was held about the Zoning Ordinance Amendment to Zoning Ordinance Article VI, Section 6.5, and Special Requirement 19. Councilman Cooper commented that he visited the Pilgreens business and observed that they made several changes. He further commented on the posted sign that warned customers to keep their noise/music down because of surrounding neighbors. Councilman Moore commented that no one spoke in favor of the amendment. A motion was made by Councilman Moore and seconded by Mayor Pro-Tem Smith to deny the Zoning Ordinance Amendment to Zoning Ordinance Article VI, Section 6.5, and Special Requirement 19. Motion carried all.

PUBLIC COMMENT: Mayor Jackson read the public comment policy aloud.

Non-Town Agencies Funding Requests:

- a. Ms. Shelia Parson, President of Winterville Chamber of Commerce: Ms. Shelia Parson spoke on behalf of the Winterville Chamber of Commerce and explained their request of \$30,000 for Fiscal Year 2012-2013. No Action was taken by the Town Council.
- b. Mr. Jay Faron, Executive Director of the Pitt County Boys & Girls Club: Mr. Faron expressed the Pitt County Boys & Girls Club's request of \$5,000 for funding to support the Transportation Program in Fiscal Year 2012-2013. No Action was taken by the Town Council.
- c. Ms. Barbara Manning, Director of Senior Adult Fellowship- Ms. Barbara Manning spoke on behalf of the Senior Adult Fellowship and explained their request of \$3,000 for Fiscal Year 2012-2013. No Action was taken by the Town Council.
- d. Mr. Calvin Henderson and Ms. Barbara Mills, Advisors of Winterville Senior Citizens Club- Mr. Calvin Henderson and Ms. Barbara Mills stated the history of the club and their request of \$5,000 for Fiscal Year 2012-2013. No Action was taken by the Town Council.
- Mr. James Evans Boy Scouts Request for Shooting BB Guns: Mr. Evans requested that the Town allow the BB gun and Archery Activity at the Pitt District Club Scout Twilight Camp from 6-9 pm on July 9<sup>th</sup>-13<sup>th</sup>. A motion was made by Mayor Pro-Tem Smith and seconded by Councilman Moore to approve the BB gun and Archery Activity at the Pitt District Club Scout Twilight Camp from 6-9 pm on July 9<sup>th</sup>-13<sup>th</sup>. Motion carried all.
- 3. Mr. Robert Beddard, Jr. Church and Sylvania Street Traffic & Parking. Mr. Beddard addressed the Town Council about Church and Sylannia Street Traffic and Parking issues. Councilman Smith stated the best solution is to have parking on one side. Town Manager Terri L. Parker stated that this item will be added to a future agenda.

Cooper and seconded by Councilman Moore to approve the final policy. Motion carried unanimously.

#### **NEW BUSINESS:**

- 1. Analysis of Proposed Girls Softball Program: Parks/Recreation & Public Works Director Eric Lucas presented the item. He stated that at the March 12, 2012 Regular Meeting, Councilman Moye requested staff to research the cost of implementing a girls' softball program by Winterville Parks & Recreation. Staff has researched the cost analysis and pros and cons of implementing a girls' softball league. The monetary impact varies depending upon the actual number of players and teams that may participate. For example, in a four (4) team league the revenue would be approximately \$4,076 with expenditures of \$5,125. In an eight (8) team league the revenue would be approximately \$8,252 with expenditures of \$10,201. These projections do not take concession sales into consideration. The major drawbacks of implementing a Girls Softball program are as follows (in no particular order): Cost; Current existence of PCGSL in Winterville; and Lack of Facilities/Space. Staff recommends that the Town not pursue implementation of a Girls Softball program at this time due to reasons outlined. Discussion was held concerning the proposed softball program. A motion was made by Councilwoman Roberson and seconded by Councilman Moye to send out a questionnaire about the formation of a Softball League Program next year. Motion carried unanimously.
- 2. Approval of Agreement with Run the East, LLC for 5k Run: Parks/Recreation & Public Works Director Eric Lucas presented the item. He noted that the Parks and Recreation Department has proposed in the 2012-2013 budget a co-sponsored 5k Road Race with Riley's Army. Riley's Army is a local organization aimed at providing support to children with cancer and their families in Eastern North Carolina. Road Races such as the one Staff is proposing must have a company such as Run the East, LLC involved so that the event will be an officially sanctioned race with proper race logistics support and event timing. Failure to have a properly sanctioned event would ultimately result in cancellation. Parks/Recreation & Public Works Director Eric Lucas further stated that the scheduled date for the Race is September 8, 2012. Due to the popularity of road races in Eastern North Carolina we need to approve and sign a contract with Run The East, LLC as soon as possible. Staff has reviewed the contract and recommends approval. A motion was made by Councilman Moore and seconded by Councilman Cooper to approve the agreement. Motion carried unanimously.
- 3. Planning and Zoning Board Member Vacancy: Planning Director Alan Lilley presented the item. He informed the Town Council that due to a work related scheduling conflict; Mr. Kevin Hill is no longer available to serve on the Planning & Zoning Board. Mr. Hill served as an "in-town" regular member. It has been the customary practice of the Council to appoint the existing alternate member to fill a vacant unexpired term and seek a new alternate. The current "in-town" alternate member is Mr. David Webb. If the Council so desires, the action under consideration would be to appoint Mr. David Webb as a regular member to the remainder of an unexpired term, which will expire June 30, 2013. If this action is taken, a new person will need to be appointed as the "intown" alternate member. A motion was made by Councilman Moye and seconded by Councilwoman Roberson to appoint Mr. David Webb as a regular member to the remainder of an unexpired term, which will expire June 30, 2013. Motion carried unanimously.
- 4. <u>Petition Requesting Annexation of West Winterville Industrial Park, Lot 8</u>: Planning Director Alan Lilley presented the item. He informed the Town Council that the Town has received a petition requesting annexation of West Winterville Industrial Park, Lot 8. The annexation area is a 2 acre

A motion was made by Councilman Moore and seconded by Councilwoman Roberson to unseal Closed Session Minutes for 11/8/2010; 12/13/2010; 3/3/2011; 3/14/2011; 3/29/2011; 4/11/2011; 5/9/2011; 6/13/2011; 7/11/2011; and 12/12/2011. Motion carried unanimously.

### <u>ADJOURN</u>

Having no further business to come before the Council, a motion was made by Mayor Pro-Tem Smith and seconded by Councilwoman Roberson to adjourn at 9:22 pm. Motion carried unanimously.

Adopted this the  $q^{-1}$  day of  $\overline{J_{11}}$  2012.

mith

Douglas A. Jackson, Mayor

ATTEŞT:

Jasman J. Smith, Town Clerk



### PROCLAMATION EMERGENCY MEDICAL SERVICES WEEK MAY 20-26, 2012

WHEREAS, emergency medical services is a vital public service; and

WHEREAS, the members of emergency medical services teams are ready to provide lifesaving care to those in need 24 hours a day, seven days a week; and

WHEREAS, access to quality emergency care dramatically improves the survival and recovery rate of those who experience sudden illness or injury; and

WHEREAS, the emergency medical services system consists of emergency physicians, emergency murses, emergency medical technicians, paramedics, firefighters, educators, administrators and others; and

WHEREAS, the members of emergency medical services teams, whether career or volunteer, engage in thousands of hours of specialized training and continuing education to enhance their lifesaving skills; and

WHEREAS, it is appropriate to recognize the value and the accomplishments of emergency medical services providers by designating Emergency Medical Services Week; now

**NOW, THEREFORE, I,** Douglas A. Jackson, Mayor of the Town of Winterville, recognize the week of May 20-26, 2012 as Emergency Medical Services Week.

Dated this 14th day of May, 2012.

Douglas A. Jackson, Mayor

Attest:

Jasman J. Smith, Town Clerk

12-R-288

### Resolution Directing The Clerk To Investigate A Petition Received Under G.S. 160A-31

#### West Winterville Industrial Park, Lot 8

WHEREAS, a petition requesting annexation of an area described in said petition was received on May 14, 2012 by the Town Council; and

WHEREAS, G.S. 160A-31 provides that the sufficiency of the petition shall be investigated by the Town Clerk before further annexation proceedings may take place; and

WHEREAS, the Town Council of the Town of Winterville deems it advisable to proceed in response to this request for annexation;

NOW, THEREFORE, BE IT RESOLVED by the Town Council of the Town of Winterville that:

The Town Clerk is hereby directed to investigate the sufficiency of the above described petition and to certify as soon as possible to the Town Council the result of her investigation.

Adopted this 14th day of May, 2012.

Douglas, A. Jackson, Mayor

ATTEST:

# Winterville Town Council April 9, 2012 Regular Meeting Minutes

The Winterville Town Council met in a regular meeting on the above date at 7:00 PM in the Town Hall Assembly Room, with Mayor Douglas A. Jackson presiding. The meeting was called to order, followed by the invocation by Mayor Douglas A. Jackson, which was followed by the pledge of allegiance. The following were present:

Mayor Douglas Jackson Mayor Pro-Tem Mark Smith Councilman Johnny Moye Councilman Ronald Cooper, Sr. Councilman Tony Moore Councilwoman Veronica Roberson Terri L. Parker, Town Manager Jasman Smith, Town Clerk Keen Lassiter, Town Attorney Alan Lilley, Planning Director Anthony Bowers, Finance Director Billy Wilkes, Police Chief Brad Black, IT Director Eric Lucas, Parks/Recreation & Public Works Director Mervin Taylor, Electric Utility Director Tom Harwell, Town Engineer

<u>APPROVAL OF AGENDA</u>: Town Manager Terri L. Parker requested the removal of the closed session. A motion was made by Mayor Pro-Tem Smith and seconded by Councilman Moore to approve the agenda with the removal of the closed session. Motion carried unanimously.

WELCOME: Mayor Jackson welcomed the public.

**RECOGNITION:** None.

INTRODUCTION OF NEW EMPLOYEES: Parks/Recreation & Public Works Director Eric Lucas, introduced Utility Maintenance Mechanic Cliff McGuffin of the Water and Sewer Department and Parks Maintenance Worker, Dennis Meshaw of the Parks and Recreation Department.

#### **PRESENTATIONS:**

 Watermelon Festival Fundraiser – April 18th -22nd – Tim Avery. Tim Avery, Chairman of the festival presented the Watermelon's request of a fundraiser to be held on April 18th -22<sup>nd</sup>. A motion was made by Councilman Moore and seconded by Councilwoman Roberson to approve the fundraiser. Motion carried unanimously.

#### **OLD BUSINESS:**

 Discussion of Revised Purchasing Policy of Winterville Cemetery Lots: Town Manager Terri L. Parker presented the item. She reminded the Town Council that

This item was a carryover from the February 13, 2012 Regular Council Meeting. The Town Council directed Staff to draft some language amending the current purchasing policy for cemetery lots to allow for people to purchase lots in the Winterville Cemetery if they have "immediate" family buried in the cemetery. Attorney Lassiter has drafted some language attempting to encompass the Council's direction. Town Staff requested the Council's discussion and ultimate direction on the draft amendment.

Discussion was held A motion was made by Mayor Pro-Tem Smith and seconded by Councilwoman Roberson to allow cemetery plots to be sold to individuals who currently reside within the corporate limits at \$450 per lot and the extraterritorial jurisdiction of the Town of Winterville for \$650 per lot; Cemetery plots will also be sold at \$1,000 per lot to individuals who have a spouse, child, sibling, or parent (not including grandparents) buried within the cemetery and can provide documentation to establish that relationship; and No cemetery plots will be sold to any business corporation, company or commercial enterprise. An individual authorized to purchase cemetery plots by this policy may purchase no more than two (2) cemetery plots in a lifetime. Motion carried unanimously.

2. <u>Discussion of Local Vendor Preference Policy</u>: Town Manager Terri L. Parker presented the item. Mayor Pro-Tem Smith states that he does not think that there is a way to improve the policy and that the policy should be left as is. A motion was made by Councilwoman Roberson and seconded by Councilman Moore to approve not to revise the Local Vendor Preference Policy.

#### **NEW BUSINESS:**

1. Discussion of Proposed Amendment to Winterville Code of Ordinances Chapter 95
Section 15: Weeds, Vegetation and Other Public Health Nuisances: Planning Director
Alan Lilley presented the item. He stated that the Code of Ordinances Chapter 95,
Section 95.015, C, describes conditions that are declared to constitute unlawful public
nuisances. Item C, 13, states: Any building, structure, fence, or retaining wall declared to
be unsafe by the County Building Inspection Official, and which is in danger of
collapse so that it may fall and injure members of the public or damage public or private
property.

Staff recommended that this provision be changed from County Building Inspection Official to Code Compliance Officer or his or her designee. This would allow such determination to be made by Planning Staff in cases where the danger of collapse is very obvious. This would greatly aid our ability to address dilapidated accessory buildings. A motion was made by Mayor Pro-Tem Smith and seconded by Councilman Moore to approve the amendment to the Winterville Code of Ordinances Chapter 95 Section 15: Weeds, Vegetation and Other Public Health Nuisances. Motion carried unanimously.

#### **OTHER AGENDA ITEMS: None.**

#### ITEMS FOR FUTURE AGENDAS/FUTURE WORK SESSIONS: None.

#### REPORTS FROM TOWN ATTORNEY, TOWN MANAGER, AND DEPARTMENT HEADS:

<u>Town Attorney</u>- Town Attorney Keen Lassiter reported on the remaining easement for signature on the Nobel Canal issue.

Town Manager-Town Manager Terri Parker had no report.

The Electric Department, Information Technology Department, Planning Department, Parks and Recreation/Public Works Department, and Town Clerk had no report.

<u>Police Department</u>- Councilman Moye asked the robberies at the No.1 Chinese Restaurant. Police Chief Billy Wilkes reported on the robberies in Winterville.

<u>Town Engineer</u>- Town Engineer reported on sidewalks. A motion was made by Councilman Moore and seconded by Mayor Pro-Tem Smith to proceed with sidewalks except for those requiring right-of-way encroachment easements. Motion carried unanimously.

<u>Finance Department-</u> Councilwoman Roberson asked about. Finance Director Anthony Bowers explained about the balance of the Powell Bill funds.

#### REPORTS FROM THE MAYOR AND TOWN COUNCIL:

Mayor Jackson, Mayor Pro-Tem Smith, and Councilman Cooper had no report.

Councilwoman Roberson thanked Commissioner Jimmy Garris for support to keep the Boyd Street Railroad Crossing open.

Councilman Moye asked about the Summer Program. Parks/Recreation & Public Works Director Eric Lucas updated the Town Council on the Summer Program.

Councilman Moore stated that he enjoyed the Easter Egg Hunt provided by the Winterville Parks and Recreation.

CLOSED SESSION PER N.C.G.S 143-318.11(a)(1): To prevent the disclosure of information that is privileged or confidential pursuant to the law of this State or of the United States, or not considered a public record within the meaning of Chapter 132 of the General Statutes. A motion was made by Mayor Pro-Tem Smith and seconded by Councilman Moore to table the closed session until the May 14<sup>th</sup> Regular Meeting. Motion carried unanimously.

#### **ADJOURN**

Having no further business to come before the Council, a motion was made by Councilman Moore and seconded by Councilwoman Roberson to adjourn at 8:09 PM. Motion carried unanimously.



# PROCLAMATION

MUNICIPAL CLERKS WEEK
APRIL 29 THROUGH MAY 5, 2012

WHEREAS, THE OFFICE OF THE MUNICIPAL CLERK, A TIME HONORED AND VITAL PART OF LOCAL GOVERNMENT EXISTS THROUGHOUT THE WORLD, AND

WHEREAS, THE OFFICE OF THE MUNICIPAL CLERK IS THE OLDEST AMONG PUBLIC SERVANTS, AND
WHEREAS, THE OFFICE OF THE MUNICIPAL CLERK PROVIDES THE PROFESSIONAL LINK BETWEEN THE
CITIZENS, THE LOCAL GOVERNING BODIES AND AGENCIES OF GOVERNMENT AT OTHER LEVELS, AND

WHEREAS, MUNICIPAL CLERKS HAVE PLEDGED TO BE EVER MINDFUL OF THEIR NEUTRALITY AND IMPARTIALITY, RENDERING EQUAL SERVICE TO ALL.

WHEREAS, THE MUNICIPAL CLERK SERVES AS THE INFORMATION CENTER ON FUNCTIONS OF LOCAL GOVERNMENT AND COMMUNITY.

WHEREAS, MUNICIPAL CLERKS CONTINUALLY STRIVE TO IMPROVE THE ADMINISTRATION OF THE AFFAIRS OF THE OFFICE OF THE MUNICIPAL CLERK THROUGH PARTICIPATION IN EDUCATION PROGRAMS. SEMINARS, WORKSHOPS AND THE ANNUAL MEETINGS OF THEIR STATE, PROVINCE, COUNTY AND INTERNATIONAL PROFESSIONAL ORGANIZATIONS.

WHEREAS, IT IS MOST APPROPRIATE THAT WE RECOGNIZE THE ACCOMPLISHMENTS OF THE OFFICE OF THE MUNICIPAL CLERK.

NOW, THEREFORE, I, DOUGLAS A. JACKSON, MAYOR OF THE TOWN OF WINTERVILLE, RECOGNIZE THE WEEK OF APRIL 29 THROUGH MAY 5, 2012, AS MUNICIPAL CLERKS WEEK, AND FURTHER EXTEND APPRECIATION TO JASMAN J. SMITH FOR THE SERVICE AS TOWN CLERK TO THE TOWN OF WINTERVILLE.

DATED THIS 9" DAY OF APRIL, 2012.

Douglas A. Jackson, Mayor

ATTEST:

Jasman J. Smith, Town CLERK



#### Winterville Town Council February 13, 2012 Regular Meeting Minutes

The Winterville Town Council met in a regular meeting on the above date at 7:00 PM in the Town Hall Assembly Room, with Mayor Douglas A. Jackson presiding. The meeting was called to order, followed by the invocation by Councilman Johnny Moye, which was followed by the pledge of allegiance. The following were present:

> Mayor Douglas Jackson Mayor Pro-Tem Mark Smith Councilman Johnny Moye Councilman Ronald Cooper, Sr. Councilman Tony Moore Councilwoman Veronica Roberson Terri Parker, Town Manager Jasman Smith, Town Clerk Keen Lassiter, Town Attorney Alan Lilley, Planning Director Anthony Bowers, Finance Director Billy Wilkes, Police Chief Brad Black, IT Director David Moore, Fire Chief Eric Lucas, Parks/Recreation & Public Works Director Mervin Taylor, Electric Utility Director Mike Stec, Planner

APPROVAL OF AGENDA: A motion was made by Councilman Moye and seconded by Mayor Pro-Tem Smith to approve the agenda as presented. Motion carried unanimously.

**WELCOME**: Mayor Jackson welcomed the public.

**RECOGNITION: None.** 

INTRODUCTION OF NEW EMPLOYEES: Police Chief Billy Wilkes introduced intern Matt Beryl to the Council.

PRESENTATIONS: None. PUBLIC HEARINGS: None.

PUBLIC COMMENT: Mayor Jackson read the public comment policy aloud.

1. Mr. T.C. Gaylord: Mr. T.C. Gaylord expressed his concerns of the Pilgreens business, located at 5107 Reedy Branch Road. He implied that he was speaking on behalf of his neighbors concerning lack of Town Code Enforcement. Mr. T. C. Gaylord expounded on the documents and pictures given to the Town Council that illustrated junk vehicles at Pilgreens. In conclusion, Mr. T. C. Gaylord requested that the Town Council adopt a noise and public nuisance policy to protect their citizens against current and future noise problems; and possibly adopt the Pitt County noise and public nuisance policy. He reiterated that the Pilgreens have shown no respect to their neighbors and if the Town does not want to apply the code of ordinances equally within Town limits and ETJ, then do away with the ETJ.

# PROCLAMATION OF THE TOWN OF WINTERVILLE IN HONOR OF BLACK HISTORY MONTH

WHEREAS, February has been designated as Black History Month and will be observed in our community; and

WHEREAS, this observance affords special opportunity to become more knowledgeable about black heritage, and to honor the many black leaders who have contributed to the progress of our nation; and

WHEREAS, such knowledge can strengthen the insight of all our citizens regarding the issues of human rights, the great strides that have been made in the crusade to eliminate the barriers of equality for minority groups, and the continuing struggle against racial discrimination and poverty;

NOW, THEREFORE, BE IT RESOLVED, that I, Douglas A. Jackson, Mayor of the Town of Winterville, do hereby proclaim the month of February, 2012 as

#### **BLACK HISTORY MONTH**

In the Town of Winterville and express special commendation to the dedicated volunteers who have labored so diligently to make this observance a reality in our area; and

NOW, THEREFORE, BE IT FURTHER RESOLVED, that I urge all residents to make special note of the various exhibits displayed in public buildings, attend scheduled activities, and join together in making this a period of rededication to the principles of justice and equality for all people.

This 13<sup>th</sup> day of February 2012.

Douglas A. Jackson, Mayor

Attest:

Jasman J. Smith, Town Clerk

#### ITEMS REMOVED FROM THE CONSENT AGENDA: None

#### **OLD BUSINESS:**

- 1. Volunteer Board Vacancies: Planning Director Alan Lilley presented the item. He stated that the Town had the following volunteer board vacancies: one (1) Planning and Zoning Board out-of-town alternate member, one (1) in-town alternate member, and one (1) Board of Adjustment out-of-town alternate member. Planning Director Alan Lillev reminded the Town Council that In-town members are appointed by the Winterville Town Council and Out-of-town members are appointed by the Pitt County Board of Commissioners. Ads soliciting applicants were published in "The Daily Reflector" on January 29 & February 5, 2012. The ad is also posted on the Town web site. Councilwoman Roberson questioned the status of applicants that were previously on file that were not appointed. Mayor Jackson asked how long the applications are kept on file. Town Manager Terri Parker responded that the applications are kept on file usually for six (6) months. Councilman Moore commented that when the make-up of the Volunteer Board consists of one race, then this is a poor representation in our Town. A motion was made by Councilman Moore and seconded by Councilman Moye to appoint Mr. Alfred Phillips as an in-town alternate member to the Board of Adjustment. Members of the Council voting in favor of the motion were Moore, Moye, Cooper, and Smith. Member of the Council voting in opposition of the motion was Roberson, Motion carried. (4, 1)
- 2. Purchasing Policy of Winterville Cemetery Lots: Councilman Cooper informed the Council that this item was on the agenda at his request. He further explained that an Ayden resident was interested in purchasing Winterville cemetery lots, but could not due to the residency requirement in the purchasing policy for cemetery lots. The Ayden resident also stated that her uncle may own a couple of Winterville cemetery plots. Town Manager Terri Parker reiterated that there are only fifty-four (54) lots left. Discussion was held. Mayor Pro-Tem Smith suggested that Town Attorney Keen Lassiter draft a revision to the cemetery plot policy to include language that would allow a non-resident to purchase a cemetery lot, if their siblings, parents, or grandparents were buried in the Winterville Cemetery. Further discussion was held and questions from the Town Council were addressed. Town Attorney Keen Lassiter responded that he would submit the revised policy for review to the Town Manager and bring back to the Town Council. By co<mark>nsensus</mark> the Town Council directed Town Staff to determine if there were lots available for purchase of the Ayden resident's uncle. Councilman Cooper thanked the Council's attention on this matter.
- 3. Discussion of Local Vendor Preference Policy: Town Manager Terri Parker presented the item. Mayor Pro-Tem Smith suggested that this policy should be revised. Discussion was held. Town Staff was directed to bring back a revised policy to the Town Council.

5. Schedule a Date for the Next Council Retreat Workshop: Town Manager Terri Parker presented the item. She stated that during the February 7th Council Retreat, she requested that the Council consider setting a date for about 1 ½ months from the February 7th Council Retreat to hold discussions on the vision and associated key issues for the Town. Councilman Moore suggested that the Council invite the Winterville Historical Society to the Council Retreat. A motion was made by Councilman Moore and seconded by Mayor Pro-Tem to Smith schedule the Council Retreat for Tuesday, March 27, 2012 and to include the Winterville Historical on the Agenda. Motion carried unanimously.

#### OTHER AGENDA ITEMS:

- 1. NCDOT & CSX Railroad Letter. This item was requested by Councilman Moore. Motion made by Councilman Moore and seconded by Councilman Moye to send a letter to NCDOT and CSX against the closing of the Boyd Street Crossing, Motion carried unanimously.
- 2. Noise Ordinance. This item was requested by Councilman Moore in relation to Public Comment speaker Mr. T.C. Gaylord. Town Manager Terri Parker reminded the Town Council that a community meeting will be held on Thursday, February 16th in the Assembly Room to address this issue. Discussion was held. Councilman Moore directed Police Chief Billy Wilkes to report to the Town Council about this issue next month.

#### ITEMS FOR FUTURE AGENDAS/FUTURE WORK SESSIONS:

### REPORTS FROM TOWN ATTORNEY, TOWN MANAGER, AND DEPARTMENT HEADS:

Town Attorney- Town Attorney Keen Lassiter reminded the Town Council of the Closed Session.

Town Manager-Town Manager Terri Parker had no report.

Finance Department, Information Technology Department, Planning Department, Police Department, and Town Clerk had no report.

Town Engineer-Town Engineer reported on the construction at Boyd Street.

The Electric Department: Councilwoman Roberson asked Mr. Grimes (citizen in the audience) about the wire hanging in his yard. Electric Director Mervin Taylor replied that it is a hanging telephone wire and he would look into the issue.

Fire Department- Councilman Moore asked about the burning of the house on 183 Cooper Street. Fire Chief David Moore stated that he was waiting on some permits and it is still in the process.

Parks and Recreation/Public Works Department- Councilman Moore inquired about the city limit signs at Mangolia Ridge and Manchester, and Vernon-White Road sign. Parks and Recreation/Public Works Director Eric Lucas commented that the Vernon-White Road sign has been ordered and still trying to determine where city limits signs are to be placed.

Town of Winterville November 8, 2021 Town Council Meeting

### X. OLD BUSINESS.

5. Cemetery Expansion Update and Recommendations:

SUBSECTION (B)

Plot Purchases:

	Resident	Nonresident
Greenville	\$700.00	\$900.00
Washington (single)	\$682.50 (plus \$250 p	\$682.50 (plus \$250 perpetual care fee)
(baby / cremation)	\$315.00 (plus \$250 p	\$315.00 (plus \$250 perpetual care fee)
Ayden	\$450.00 (w/in city limits)	\$750.00
Farmville	\$400.00	\$850.00
Tarboro	\$500.00 (plus \$26 recording fee)	\$1,500.00 (plus \$26 recording fee)
Rocky Mount	\$900.00	
Kinston	(Westview) \$935.00 (Southview) \$625.00	
New Bern (single plot) (cremation)	\$400.00	\$900.00
Wilkerson's	\$950 - \$115 (s) 029,1\$	\$950 - \$1150 (interior) \$1,520 (sidewalk)
Winterville	\$450.00	n/a

### City of Greenville Current Cemetery Fees and Charges

	City Resident		Non-Resident
Single Grave Space	\$700		\$900
Four-Grave Lot	\$2200		\$3000
Eight-Grave Lot	\$4400		\$6000
Plaques are included for the following spaces:			
Inside Mausoleum Space	\$5000		\$5200
Outside Mausoleum Space	\$2500		\$2700
Outside Cremation Niche Space	\$1750		\$1950
Hillside West Mausoleum Space	\$2000		\$2200
Grave/Crypt Opening & Closing		\$600 / \$750*	
Cremation Niche Opening & Closing		\$200 / \$250*	
Wait Time Per Hour		\$50	
Tree Removal		\$50	
Shrubbery Removal Per Lot		\$50	
Crypt/Mausoleum Installation Permit		\$100	
Marker/Monument Permit		\$40**	
Certification of Cemetery Lots		\$10	
Trading or Resale of Cemetery Lots		\$25	
Copy of Lot Ownership When Original Deed Is Lost		\$10	

<sup>\*</sup>Monday thru Friday/Weekend and Holiday Rates

### Grave lots are no longer available in Cherry Hill and Brownhill Cemeteries.

Prices are for the hours of 8 a.m. - 5 p.m. For grave opening/closing before 8 AM and after 5 PM, add \$50 per grave. Wait time will be billed at the rate of \$50 per hour when the funeral director does not comply with the scheduled closing time as indicated on the "Request for Opening/Closing Grave".

<sup>\*\*</sup>A permit for a government-issued Veteran's flush-mounted foot marker is required, by the permit fee will be waived for the foot marker. The fee will apply to governmentissued headstones.

# **City of Washington Cemetery Information**

CEMETERY FEE SCHEDULE

LOTS & SPACES:

There is an additional \$250.00 Perpetual Care Fee added to each plot sold.

Standard Plot	\$682.50 (+\$250.00 = \$932.50)
Baby	\$315.00 (+\$250.00 = \$565.00)
Cremation	\$315.00 (\$250.00 = \$565.00)

### OPENING & CLOSING:

On weekday closings after 4pm, there is an additional \$75.00 charge.

	Weekday before 4:00 pm	Weekday after 4:00 pm	Weekend/City Holiday
Spaces	\$600.00	\$900.00	\$1,200.00
Baby *	\$250.00	\$375.00	\$450.00
Cremains/Mausoleum	\$300.00	\$450.00	\$600.00

# **Town of Ayden Cemetery Information**

### CEMETERY FEE SCHEDULE

### LOTS & SPACES:

Plot - Single grave, resident within city limits	\$450
Plot - Single grave, resident outside city limits but on Ayden Utilities	\$550
Plot - Single grave, nonresident	\$750

### OPENING & CLOSING:

Standard Burial	Cremation Burial
Weekdays (before 4pm): \$350	Weekdays (before 4pm): \$125
After 4pm/Weekends/Holidays: \$425	After 4pm/Weekends/Holidays: \$150

### **Farmville Cemetery Information**

#### **Sale of Cemetery Plots**

Cemetery plot sales for Forest Hills Cemetery, Hollywood Cemetery, Sunset Cemetery are conducted by the Developmental Services Department of the Town of Farmville. Current pricing is \$400 per plot for in town residents and \$850 per plot for out of town residents.

To make arrangements to purchase a plot or for additional questions, call 252-753-5921.

### **Opening and Closing of plots**

Cemetery plots are opened and closed through the Public Works Department. We do require a 48 hour notice. Please contact our office to schedule this service. Current pricing is \$400 for normal business hours and \$500 after hours or holidays. The normal business ours are between 8:00am-4:00pm Monday-Friday.

#### **Monuments or Stones**

Prior to installation of any marker at one of the town's cemeteries, you need to contact 252-753-5921 to request a locate. The following fee applies:

Locates – \$25.00 each

### **Tarboro Cemetery Information**

### **CEMETERY FEE SCHEDULE**

### LOTS & SPACES:

Plot - Single grave, resident \$500.00 Plot - Single grave, non-resident \$1,500.00

### OPENING/CLOSING:

Opening and closing is handled by the funeral home so Tarboro does not have any associates fees

### **Rocky Mount Cemetery Information**

### Fees

One grave space: \$900.00
Two grave spaces: \$1650.00
Four grave spaces: \$3000.00
Eight grave spaces: \$5700.00

### **Burial Fees**

Resident Rates	Non-City Resident Rates
Weekdays before 4:00pm: \$750.00	Weekdays before 4:00pm: \$1000.00
Weekdays after 4:00pm: \$900.00	Weekdays after 4:00pm: \$1150.00
Saturday and Sunday: \$1100.00	Saturday and Sunday: \$1350.00

Holidays observed by the city: closed

Burial fees (Less than 4 feet and includes cremations)

Resident Rates	Non-City Resident Rates
Weekdays before 4:00pm: \$400.00	Weekdays before 4:00pm: \$575.00
Weekdays after 4:00pm: \$550.00	Weekdays after 4:00pm: \$675.00
Saturday and Sunday: \$750.00	Saturday and Sunday: \$875.00

Holidays observed by the city: closed

### **City of Kinston Cemetery Information**

CEMETERY FEE SCHEDULE (Effective 07-01-10)

### LOTS & SPACES

	Westview Cemetery	Southview Cemetery
Single Space	\$935.00	\$625.00
2-Grave Lot (10x10)	\$1,565.00	\$1,035.00
5-Grave Lot (20x10)	\$3,125.00	\$2,075.00
Lots over 200 sq ft. (per sq. ft)	\$19.00	n/a

### **OPENING & CLOSING FEES**

	Weekday before	Weekday after 4:00	Weekend/City
	4:00 pm	pm	Holiday
Spaces	\$625.00	\$775.00	\$900.00
Baby *	\$325.00	\$380.00	\$525.00
Cremains/Mausoleum	\$240.00	\$280.00	\$355.00

<sup>\*</sup> For caskets of not more than three (3) feet in length, the price shall be one-half the amount above provided no burial vault is used. If using a burial vault, full price shall apply

### New Bern Cemetery Information (Effective 07/01/20 & Revised 03/23/21)

CEMETERIES: (Code Sections 18-26 and 18-32) FEES

$\sim$		ing/	/CI2	cin	~.
v	ווסע	IIIIK/	CIL	וווכי	ъ.

Weekdays before 4pm, adult	\$500 resident/\$700 nonresident
Weekdays before 4pm, infant/cremations/mausoleum	\$250 resident/\$400 nonresident
Weekdays after 4pm and weekends, adult	\$575 resident/\$900 nonresident
Weekdays after 4pm and weekends, infant/cremations/mausoleum	\$300 resident/\$450 nonresident
Holidays, adult	\$650 resident/\$950 nonresident
Holidays, infant/cremations/mausoleum	\$425 resident/\$525 nonresident
Wait time per hour (for noncompliance for "before 4pm"	\$150 resident/\$250 nonresident

Grave/Lot Sales - New Bern Memorial Cemetery:

services that extend beyond 4pm)

Plot - Single grave, resident	\$600
Plot - Single grave, nonresident	\$900
Plot - 4-Grave lot, resident	\$1,850
Plot - 4-Grave lot, nonresident	\$2,750
Plot - Infant grave, resident	\$100
Plot - Infant grave, nonresident	\$275
Plot - Mausoleum, resident	\$3,500
Plot - Mausoleum, nonresident	\$5,250
Plot - Cremations, resident	\$200
Plot - Cremations, nonresident	\$350
Transfer or resale of Cemetery license	\$25

<sup>\*</sup>This schedule of Fees and Charges establishes most of the fees and charges for services offered by the City of New Bern. It does not contain or establish all fines and penalties for violations of city code provisions, nor does it contain rates and charges for the provision of city utility services. In many instances, it will be necessary to refer to specific city code provisions, or to a specific utility rate-setting ordinance in order to determine when a fee, charge, rate or fine is to be imposed. For ease of reference, citations to applicable city code provisions are provided.

### **Wilkerson Funeral Home Cemetery Information**

### CEMETERY FEE SCHEDULE

### LOTS & SPACES

Interior plot \$975 - \$1150 Sidewalk plot \$1,520

OPENING & CLOSING

Standard grave opening w/out tent \$975.00 Standard grave opening w/ tent \$1,150.00

Cremation opening \$325.00



## Town of Winterville Town Council Agenda Abstract

Item Section: Old Business

Meeting Date: November 8, 2021

Presenter: Ben Williams, Assistant Town Manager

### Item to be Considered

Subject: Traffic Flow and Parking Update.

Action Requested: N/A.

Attachment: N/A.

Prepared By: Terri L. Parker, Town Manager Date: 10/27/2021

**ABSTRACT ROUTING:** 

☑ TC: 11/1/2021 ☑ TM: 11/3/2021 ☑ Final: tlp - 11/3/2021

### **Supporting Documentation**

Staff will give an update on the status of the Traffic Flow and Parking Plan project.

**Budgetary Impact:** TBD.

Recommendation: N/A.



### Town of Winterville Town Council Agenda Abstract

Item Section: Old Business

Meeting Date: November 8, 2021

Presenter: Terri L. Parker, Town Manager

#### Item to be Considered

Subject: 3-Way Stop Sign at Main Street and Brook Lane.

Action Requested: Adopt Ordinance 21-O-113 requiring 3-way Stop Sign at East Main Street and Brook

Lane.

Attachment: Ordinance 21-O-113.

Prepared By: Terri L. Parker, Town Manager

**Date:** 10/27/2021

**ABSTRACT ROUTING:** 

☑ TC: 11/1/2021 ☑ TM: 11/3/2021 ☑ Final: tlp - 11/3/2021

### **Supporting Documentation**

The Town's Stop Sign Ordinance needs updating to include this intersection to slow traffic in the area. This issue was discussed during last month's Regular Meeting. Staff has coordinated and recommends that the Ordinance adopting the 3-way stop sign noted. The Police Department believes that the stop sign is appropriate.

**Budgetary Impact:** NA.

Recommendation: Approve 3-Way Stop Sign Ordinance 21-O-113.

#### **ORDINANCE NO. 21-0-113**

# ORDINANCE AMENDING CHAPTER 74 OF THE CODE OF ORDINANCES OF THE TOWN OF WINTERVILLE, NORTH CAROLINA

BE IT ORDAINED by the Town Council of the Town of Winterville, North Carolina that Title VII Chapter 74 of the Code of Ordinances of the Town of Winterville is hereby amended as follows:

#### **CHAPTER 74: TRAFFIC SCHEDULES.**

#### SCHEDULE II: STOPS REQUIRED.


The following streets are designated as stop intersections, requiring all vehicles to stop before entering the intersections:

Street	Location	Type of Stop	Ord. or Res. No.	Date Passed
East Main Street	At Brook Lane	3-way	21-0-113	11-08-2021

This Ordinance shall be effective upon adoption.

Adopted this the 8<sup>th</sup> day of November 2021.

	Douglas A. Jackson, Mayor	
ATTEST:		
Donald Harvey, Town Clerk		



## Town of Winterville Town Council Agenda Abstract

Item Section: New Business

Meeting Date: November 8, 2021

**Presenter:** Bryan Jones, Planning Director

### Item to be Considered

**Subject:** Blueberry Subdivision – Preliminary Plat. **Action Requested:** Approval of Preliminary Plat.

**Attachment:** Preliminary Plat.

Prepared By: Bryan Jones, Planning Director Date: 10/28/2021

**ABSTRACT ROUTING:** 

☑ TC: <u>11/1/2021</u> ☑ TM: <u>11/3/2021</u> ☑ Final: <u>tlp - 11/3/2021</u>

### **Supporting Documentation**

#### **Blueberry Subdivision – Preliminary Plat**:

**Location**: Church Street Ext. at the intersection with Park Road.

**Parcel Numbers**: 10262 and 82581.

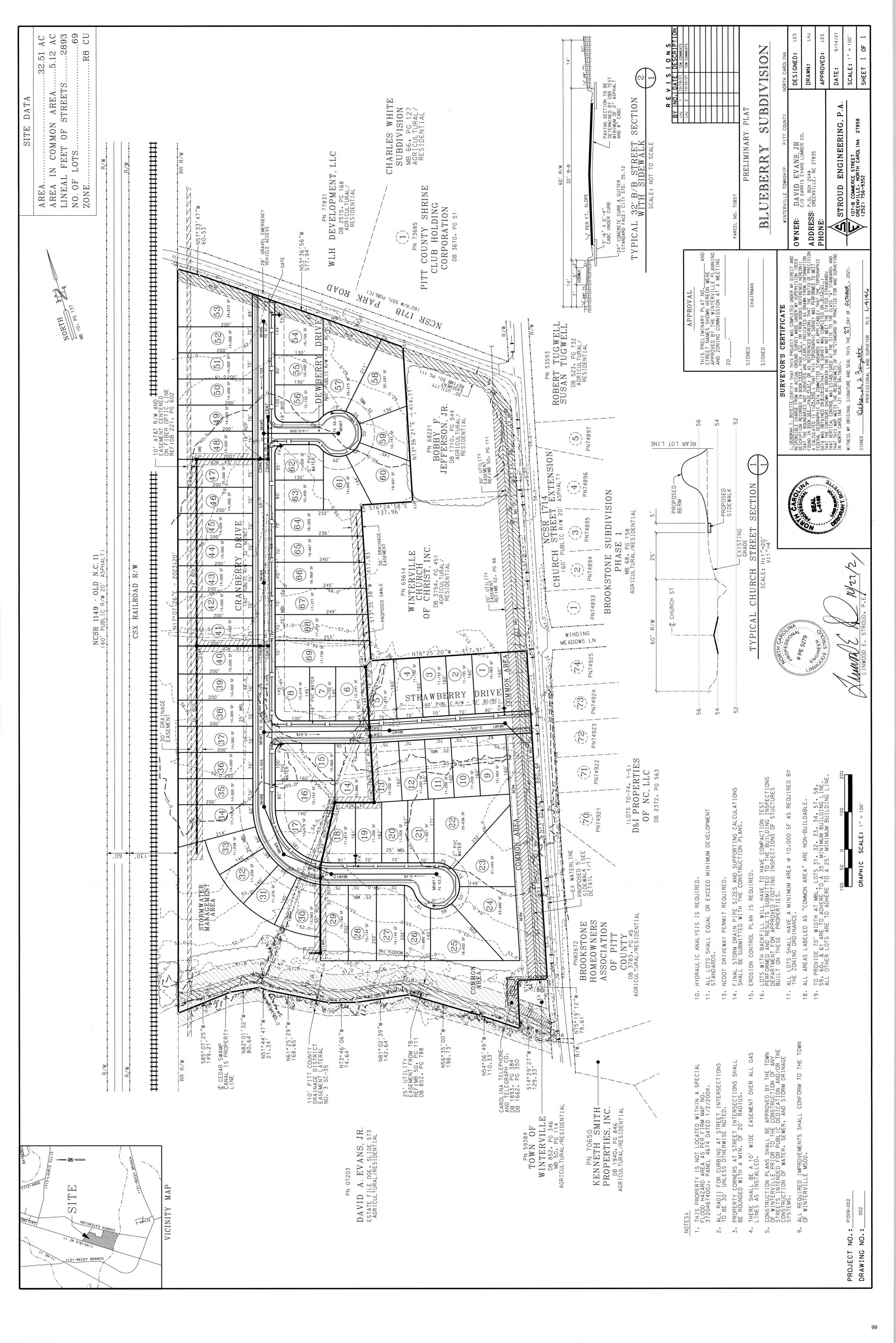
Site Data: 69 Lots, 32.51 Acres.


**Zoning District**: R-8 CD.

- ❖ Winterville Technical Review Committee approved the Preliminary Plat on October 5, 2021.
- Planning and Zoning Board unanimously recommended approval on October 18, 2021.

**Budgetary Impact: TBD** 

**Recommendation**: Approval Preliminary Plat.





### Town of Winterville Town Council Agenda Abstract

Item Section: New Business

Meeting Date: November 8, 2021

Presenter: Ben Williams, Assistant Town Manager

### Item to be Considered

Subject: Wooten Company - General Consulting Services - Engineering.

Action Requested: Approval.

Attachment: Engineering Services Agreement.

Prepared By: Ben Williams, Assistant Town Manager Date: 11/1/2021

ABSTRACT ROUTING:

☑ TC: <u>11/1/2021</u> ☑ TM: <u>11/3/2021</u> ☑ Final: <u>tlp - 11/3/2021</u>

### **Supporting Documentation**

In 2012, Council entered into an agreement with the Wooten Company for general consulting services related to engineering on a case-by-case basis for smaller projects without a defined scope of work. This general services contract is renewed annually. The services provided by Wooten Company through the subject agreement include but are not limited to development plan review. The attached agreement will extend the general consulting services contract through June 30, 2022.

**Budgetary Impact**: Estimated beginning contract amount \$25,000.

**Recommendation**: Staff recommends approval of contract with Wooten Company for general consulting services.

#### Task Order No. 31

In accordance with Paragraph 1.01 of the Agreement between Owner and Engineer for Professional Services – Task Order Edition, dated <u>September 10, 2012</u> ("Agreement"), Owner and Engineer agree as follows:

- 1. Specific Project Data
  - A. Title: 2021-2022 General Consulting Services
  - B. Description: Engineering-related services on a task-by-task basis requested by Owner for small projects not requiring execution of a separate task order.
  - C. Number of Construction Contracts

The Specific Project is anticipated to be constructed under\_\_\_\_\_

Construction Contracts.

- 2. Services of Engineer
  - Study and Report Services

Part 1 of Exhibit A as specifically requested by Owner.

Design Services

Part 2 of Exhibit A as specifically requested by Owner.

- ☐ Bidding or Negotiating Services
- Construction and Commissioning Services
- Resident Project Representative Services

Engineer will provide Resident Project Representative services pursuant to Part 4 of Exhibit A; Exhibit D is attached to this Task Order and expressly incorporated by reference.

Additional Services

Part 5 of Exhibit A as specifically requested by Owner.

Additional Services Requiring an Amendment to Task Order

Part 6 of Exhibit A is incorporated by reference unless otherwise noted.

3. Owner's Responsibilities

Owner shall have those responsibilities set forth in Article 2 and in Exhibit B, subject to the following: **No modifications**.

4. Times for Rendering Services

Phase

Completion Date

**General Consulting Services** 

June 30, 2022

- 5. Payments to Engineer
  - A. Owner shall pay Engineer for services rendered as follows:

Category of Services	Compensation Method	Estimate of Compensation for Services
General Consulting Services	Hourly Rate	\$ 25,000.00

- B. The terms of payment are set forth in Article 4 of the Agreement and in Exhibit C.
- C. Ceiling Fee will not be exceeded without written consent of the Owner.
- 6. Consultants: With written consent of the Owner.
- 7. Other Modifications to Agreement: None.
- 8. Attachments: Appendix 1, Schedule of Fees.
- 9. Documents Incorporated By Reference: None.

10. Terms and Conditions: Execution of this Task Order by Owner and Engineer shall make it subject to the terms and conditions of the Agreement (as modified above), which Agreement is incorporated by this reference. Engineer is authorized to begin performance upon its receipt of a copy of this Task Order signed by Owner.

The Effective Date of this Task Order is July 1, 2021.

WNER: ENGINEER:		
Town of Winterville	L.E. Wooten & Company dba The Wooten Company	
By (Signature):	By (Signature): W.B.	
Typed Name: Douglas (Doug) A. Jackson	Typed Name: W. Brian Johnson, PE	
Title: Mayor	Title: Vice President	
	Engineer License or Firm's  Certificate No. F-0115  State of: North Carolina	
DESIGNATED REPRESENTATIVE FOR TASK ORDER:	DESIGNATED REPRESENTATIVE FOR TASK ORDER:	
Typed Name: Terri Parker	Typed Name: Derrick C. Smith	
Title: Town Manager	Title: Regional Manager	
Address: P. O. Box 1459 Winterville, NC 28590	Address: 310 W. 14th Street Greenville, NC 27834	
E-Mail Address: <u>terriparker@wintervillenc.com</u>	E-Mail Address: dsmith@thewootencompany.com	
Phone: (252) 215-2340	Phone: (252) 757-1096	
Fax: (252) 321-8455	Fax: (252) 757-3221	



#### **SCHEDULE OF FEES**


Hourly Rates for Wage Categories

Wage Category	Hourly Billing Rate	
Engineer I	\$	108
Engineer II	\$	137
Engineer III	\$	163
Engineer IV	\$	194
Engineer V	\$	235
Architect II	\$	141
Designer I	\$	75
Designer II	\$	95
Designer III	\$	117
Designer IV	\$	142
Construction Admin I	\$	112
Construction Admin II	\$	170
Construction Admin III	\$	210
Construction Observer / Resident Project Representative	\$	102
Utility Coordinator II	\$	125
Utility Coordinator III	\$	160
Survey Technician I	\$	50
Survey Technician II	\$	65
Survey Technician III	\$	85
Survey Technician IV	\$	120
Surveyor II	\$	110
Surveyor III	\$	129
Surveyor IV	\$	174
GIS Analyst II	\$	83
GIS Analyst III	\$	117
GIS Analyst IV	\$	122
Funding Coordinator I	\$	116
Funding Coordinator II	\$	131
Funding Coordinator III	\$	141
Community Development Coordinator	\$	133
Project Assistant	\$	79

Reimbursables: Mileage will be billed at the current IRS Standard Mileage Rate, Subcontracted Services and other expenses at cost plus 10%.

Annual adjustments are made on July 1st of each year. The above hourly rates reflect current rates for the period through June 30, 2022. Hourly billing rates will change next on July 1, 2022 to reflect Direct Payroll Costs (salaries) being paid at that time.

Effective Rates July 1, 2021 through June 30, 2022



## Town of Winterville Town Council Agenda Abstract

Item Section: New Business

Meeting Date: November 8, 2021

Presenter: Terri L. Parker, Town Manager

### Item to be Considered

**Subject:** Renewal of Application/Designation of Certified Retirement Community.

Action Requested: Approval of Renewal of Application/Designation of CRC.

Attachment: Email Dated November 2, 2021 from Andre Nabors, Partner Relations Manager, NCRetire.

Prepared By: Terri L. Parker, Town Manager

Date: 10/27/2021

**ABSTRACT ROUTING:** 

☑ TC: <u>11/1/2021</u> ☑ Final: <u>tlp - 11/3/2021</u> ☑ Final

### **Supporting Documentation**

The Town is up for Renewal for the Certified Retirement Community Program in January 2022. The cost for a five (5) year commitment is \$15,000 (\$3,000 per year). Staff is requesting Council approval for submission of a renewal application and Designation Fee. Staff believes this Designation has been a beneficial marketing tool for Winterville and we believe a continued designation is of paramount importance.

**Budgetary Impact:** \$15,000 commitment. Funds were not included in the FY 2021-2022 Annual Budget and Staff requests a budget amendment for this purpose.

**Recommendation**: Council Approval.

#### Terri Parker

From: Nabors, Andre <andre.nabors@visitnc.com>

Sent: Tuesday, November 02, 2021 3:34 PM

**To:** Stephen Penn; Terri Parker **Subject:** RE: Retire NC renewal

Be Advised: This email originated from outside of the Town of Winterville, NC

Thanks Stephen, let me know if you need anything.

Andre'

From: Stephen Penn <stephen.penn@wintervillenc.com>

Sent: Tuesday, November 2, 2021 2:54 PM

To: Nabors, Andre <andre.nabors@visitnc.com>; Terri Parker <terri.parker@wintervillenc.com>

Subject: RE: Retire NC renewal

Thanks Andre!

We certainly plan on renewing- We will place it on a Council Agenda just to make sure we have Council's support.

Thank you,

Stephen Penn

From: Nabors, Andre <andre.nabors@visitnc.com>

Sent: Thursday, October 28, 2021 4:27 PM

To: Terri Parker < terri.parker@wintervillenc.com >; Stephen Penn < stephen.penn@wintervillenc.com >

**Subject:** Retire NC renewal

Be Advised: This email originated from outside of the Town of Winterville, NC

Good afternoon Terri,

Hope you guys are doing well. Winterville is up for renewal for the Certified Retirement Community Program in January 2022. I have attached the application and new Legislation. The changes are now a \$3,000 per year with a (5) year commitment. Looking forward to you guys attending the show this winter and let me know if you have any questions.

**NC**Andre Nabors, TMP

Partner Relations Manager Visit North Carolina 150 Fayetteville St., Suite 1200 Raleigh, North Carolina 27601 desk > 919 447 7771 mobile > 919 703 5362 <u>visitnc.com</u> retirenc.com



Email correspondence to and from this address is subject to the North Carolina Public Records Law and may be disclosed to third parties.

This email has been scanned for email related threats and delivered safely by Mimecast. For more information please visit <a href="http://www.mimecast.com">http://www.mimecast.com</a>

This email has been scanned for email related threats and delivered safely by Mimecast. For more information please visit <a href="http://www.mimecast.com">http://www.mimecast.com</a>