

WINTERVILLE TOWN COUNCIL AGENDA MONDAY, DECEMBER 9, 2024 - 6:00 PM WINTERVILLE TOWN HALL ASSEMBLY ROOM

- I. CALL TO ORDER.
- II. INVOCATION.
- III. PLEDGE OF ALLEGIANCE.
- IV. WELCOME.
- V. ROLL CALL.
- VI. APPROVAL OF AGENDA.
- VII. RECOGNITION OF EMPLOYEES:
 - 1. Tomeka Stevens Customer Service Representative; Finance Department.
 - 2. Andrew Jones Equipment Operator; Public Works Department.
 - 3. Anthony Smith Utility Pump Maintenance Mechanic; Public Works Department.
 - 4. Brandon Smith Utility Pump Maintenance Mechanic; Public Works Department.
 - 5. John Casey Electric Line Technician: 1st Class; Electric Department.
 - 6. Haley Camden Paramedic; Fire → Rescue → EMS.
 - 7. Allana Head Office Manager; Fire ◆ Rescue ◆ EMS.
- VIII. APPOINTMENT OF MAYOR PRO-TEM.
- IX. PRESENTATIONS:
 - 1. 2023-2024 Audit Austin Eubanks with Thompson, Price, Scott, Adams & Co., P.A.
- X. PUBLIC HEARINGS:
 - 1. Villa Grande Phase 3 Annexation.
 - 2. Southbrook Planned Unit Development (PUD) Rezoning/Amendment.
 - 3. Southbrook Annexation.
- XI. PUBLIC COMMENT: The Public Comment period of thirty minutes provides an opportunity for residents to comment on any item included in the agenda or to address the Town Council on any other matter related to the Town of Winterville. For an item included in the Public Hearing section of the agenda, residents should address the Council at the time the Mayor invites public comment on the item. No public comment may be made to the Council during the meeting, except during the Public Comment period or as part of a Public Hearing. Individual speakers are limited to a maximum of three minutes, and no more than three speakers may address the Council on a single matter. The Town Council may elect to take no action on the matter addressed by a speaker, may schedule the matter for further consideration at a future Council meeting, or may refer the matter to Town staff for disposition. Copies of the Town Public Comment Policy are available in the rear of the Assembly Room.
 - 1. Rebecca Caveness Winterville Chamber of Commerce what they do for the community.
 - 2. Glenn Johnson Traffic and Pedestrian concerns.

- XII. CONSENT AGENDA: The following items are considered routine in nature and will not be discussed by the Town Council unless a Councilman or citizen requests that an item be removed from the Consent Agenda for further discussion. The Mayor may allow citizens to address an item or ask questions.
 - 1. Approval of the following set of Council Meeting Minutes:
 - November 4, 2024 Regular Meeting Minutes.
 - 2. Approval of 2024 calendars.
 - Draft 2025 Regular Council Meeting Calendar; and
 - Draft 2025 Agenda Review Council Meeting Calendar; and
 - Draft 2025-2026 Budget Calendar.
 - 3. Release and Refund of Taxes.
 - 4. Budget Amendment 2024-2025-4.
 - 5. Copper Creek Phase 3 Annexation Direct Town Clerk to Investigate Sufficiency.
 - 6. Hunsucker Rezoning Schedule Public Hearing for January 13, 2025 Council Meeting.

XIII. OLD BUSINESS:

1. NCLM Memorandum of Agreement – Human Resource Management Service.

XIV. NEW BUSINESS:

- 1. Copper Creek Phase 3 Preliminary Plat.
- 2. Cornerstone Section 2 Phase 3 Final Plat.
- 3. Southbrook Phase 2 Preliminary Plat.

XV. OTHER AGENDA ITEMS:

- 1. Accessory Dwelling Units. (Councilwoman Smith).
- 2. Street parking ordinance. (Councilwoman Smith).
- 3. Downtown Revitalization. (Councilwoman Smith).
- 4. Limited Special Occasion and Special One-Time Permit processes (Mayor Pro Tem Harrell).
- 5. Agency assessment: Winterville Police Department. (Mayor Pro Tem Harrell).
- 6. Updating Citizens on Intersection of Mill Street and Boyd Street. (Councilwoman Hawkins).
- 7. Black History Program: February 2025. (Councilwoman Hawkins).
- 8. Community Roundtable. (Councilwoman Hawkins).
- 9. Year-End Review of Other Agenda Items Submitted by Councilwoman Hawkins in 2024: Results and Current Progress. (Councilwoman Hawkins).

XVI. ITEMS FOR FUTURE AGENDAS/FUTURE WORK SESSIONS:

XVII. ANNOUNCEMENTS:

- January 2025 Newsletter Information Due: Thursday, December 9, 2024.
- Cops on a Roof: Friday, December 13, 2024; 8:00 am 3:00 pm Walmart, 210 Greenville Blvd. SW.
- Town-wide Christmas Activities: Saturday, December 14, 2024.
 - > Parade is at 2:00 pm.
 - ➤ Christmas Market is 2:00 pm 6:00 pm.
 - > Tree Lighting Ceremony is at 5:00 pm.
- Planning and Zoning Board Meeting: Monday, December 16, 2024 @ 7:00 pm Town Hall Assembly Room.
- Board of Adjustment Meeting: Tuesday, December 17, 2024 @ 7:00 pm Operation Center.
- Stormwater Advisory Board: Tuesday, December 24, 2024 @ 6:30 pm Operation Center.
- Coffee with a Cop: Friday, December 20, 2024; 9:00 am 10:30 am Cooper's Cup, 2588 Railroad Street.
- Christmas Holidays Town Offices Closed: Tuesday, December 24, 2024, Wednesday,
 December 25, 2024 and Thursday, December 26, 2024.

- Cancelled Recreation Advisory Board: Tuesday, December 24, 2024 @ 6:30 pm Operation Center.
- Cancelled Human Relations Board Meeting: Thursday, December 26, 2024 @ 7:00 Executive Conference Room.
- New Year's Holiday Town Offices Closed: Wednesday, January 1, 2025.
- January Agenda Abstracts Due: Thursday, January 2, 2025.
- February 2025 Newsletter Information Due: Wednesday, January 8, 2025.
- Agenda Review Meeting: Thursday, January 9, 2025 @4:00 pm Town Hall Executive Conference Room.
- Regular Town Council Meeting: Monday, January 13, 2025 @ 6:00 pm Town Hall Assembly Room.


XVIII. REPORTS FROM THE TOWN ATTORNEY, MAYOR AND TOWN COUNCIL, AND TOWN MANAGER.

XIX. CLOSED SESSION:

NCGS § 143-318.11. (3) To consult with an attorney employed or retained by the public body in order to preserve the attorney-client privilege between the attorney and the public body, which privilege is hereby acknowledged. General policy matters may not be discussed in a closed session and nothing herein shall be construed to permit a public body to close a meeting that otherwise would be open merely because an attorney employed or retained by the public body is a participant. The public body may consider and give instructions to an attorney concerning the handling or settlement of a claim, judicial action, mediation, arbitration, or administrative procedure. If the public body has approved or considered a settlement, other than a malpractice settlement by or on behalf of a hospital, in closed session, the terms of that settlement shall be reported to the public body and entered into its minutes as soon as possible within a reasonable time after the settlement is concluded.

XX. ADJOURN.

SPECIAL NOTICE: Anyone who needs an interpreter or special accommodations to participate in the meeting should notify the Town Clerk, Don Harvey at (252) 756-2221 ext. 2344 at least forty-eight (48) hours prior to the meeting. (Americans with Disabilities Act (ADA) 1991.)



Town of Winterville Town Council Agenda Abstract

Item Section: Public Hearings

Meeting Date: December 9, 2024

Presenter: Stephen Penn, Planning and Economic Development Director

Item to be Considered

Subject: Villa Grande Phase 3 Annexation. **Action Requested:** Hold the Public Hearing.

Attachment: Annexation Application, Annexation Map, Legal Description, Resolution Directing Town Clerk to Investigate Petition's Sufficiency, Certificate of Sufficiency, Certified Notice to Adjoining Property Owners.

Prepared By: Stephen Penn, Planning and Economic Development Director Date: 11/25/2024

ABSTRACT ROUTING:

☑ TC: <u>12/3/2024</u> ☑ Final: <u>tlp - 12/3/2024</u> ☑ Final

Supporting Documentation

Applicant: Nolan Commercial Contractors, INC. Nolan W. Sydes.

<u>Location</u>: On Red Forbes Road, north of Villa Grande's existing homes.

Parcel Numbers: 82582, 19880, 80704, 83029.

Site Data: 22.733 Acres of Villa Grande and an additional 0.67 acres of Red Forbes Road in which the

opposite side of the street is also annexed.

Zoning District: R-10.

Staff Analysis:

Villa Grande Phase 3 is currently under construction and will add 40 new residential lots. This annexation will include a small portion of Red Forbes Road in which the opposite side of the Street is within the Town of Winterville.

Anticipated Annexation Schedule:

9/9/24: Direct Town Clerk to Investigate Sufficiency.

11/4/24: Schedule Public Hearing.

12/9/2024: Hold Public Hearing.

Budgetary Impact: TBD.

Recommendation: Hold the Public Hearing and Staff recommends approval of the Annexation Petition.

PETITION REQUESTING ANNEXATION

	Date: November 14, 2023
To the Mayor and Town Council of the	Town of Winterville:
We the undersigned owners of the area described in Paragraph 2 below be anne. All owners of the property must sign.	real property respectfully requested that exed to the Town of Winterville.
2 The area to be annexed is contiguous boundaries of such territory are as follows:	uous to the Town of Winterville and the
<u>Desc</u>	ription
Being all of Pitt County Parcel Numbers 1988 map.	830, 80704, and 82582. See attached legal description and
'n	
SV Pitt County, LLC Nolan Commercial Contractors, Inc. Name By Nolan W. Sydes, President Signature Unit Wyl	754 Ramsey Road, Suite F Address Jacksonville, NC 28546-9484
Name	Address
Signature	
Name	Address
Signature	

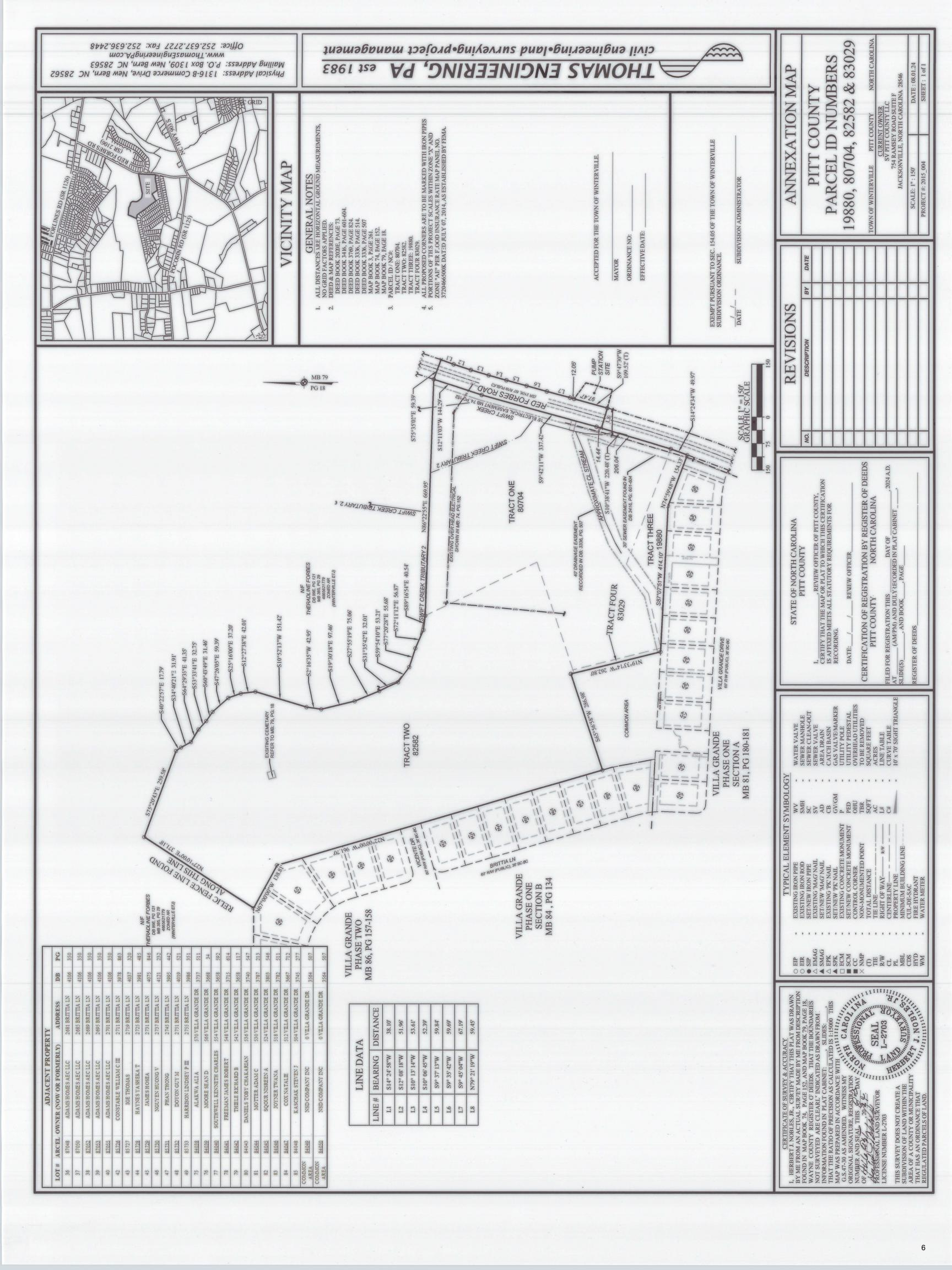


Exhibit "A" Legal Description Parcel Numbers 19880, 80704, 82582 and 83029 Winterville, Pitt County, North Carolina

Beginning at a Point, said Point being the northeastern most corner of Common Area 'B' as shown on that certain plat entitled "Final Plat Villa Grande Phase One Section "A" dated June 14, 2017 as recorded in Book 81, Page 180-181 in the Pitt County Register of Deeds

Thence, from said Point of Beginning, along North 74 degrees 59 minutes 48 seconds West for a distance of 154.33 feet to a point;

Thence, South 87 degrees 07 minutes 51 seconds West for a distance of 414.10 feet to a point;

Thence, North 19 degrees 33 minutes 14 seconds West for a distance of 262.80 feet to a point;

Thence, South 65 degrees 56 minutes 58 seconds West for a distance of 286.98 feet to a point;

Thence, turning to the northwest and along and with the eastern boundary line of the Villa Grande

Phase One Section "B" as recorded in Map Book 84, Page 134 of the Pitt County registry, North 22 degrees 00 minutes 00 seconds West for a distance of 961.70 feet to a point;

Thence, North 67 degrees 00 minutes 00 seconds West for a distance of 138.81 feet to a point;

Thence, North 27 degrees 10 minutes 00 seconds East for a distance of 371.18 feet to a point;

Thence, South 75 degrees 20 minutes 43 seconds East for a distance of 259.58 feet to a point;

Thence, South 40 degrees 22 minutes 57 seconds East for a distance of 17.79 feet to a point;

Thence, South 34 degrees 40 minutes 21 seconds East for a distance of 31.91 feet to a point;

Thence, South 64 degrees 29 minutes 35 seconds East for a distance of 41.35 feet to a point;

Thence, South 53 degrees 33 minutes 41 seconds East for a distance of 32.75 feet to a point;

Thence, South 60 degrees 43 minutes 49 seconds East for a distance of 31.46 feet to a point;

Thence, South 47 degrees 26 minutes 05 seconds East for a distance of 59.39 feet to a point;

Thence, South 25 degrees 16 minutes 00 seconds East for a distance of 37.20 feet to a point;

Thence, South 12 degrees 27 minutes 38 seconds East for a distance of 42.01 feet to a point;

Thence, South 10 degrees 52 minutes 13 seconds West for a distance of 151.42 feet to a point;

Thence, South 02 degrees 16 minutes 35 seconds West for a distance of 42.95 feet to a point;

Thence, South 19 degrees 30 minutes 18 seconds East for a distance of 97.46 feet to a point;

Thence, South 27 degrees 55 minutes 19 seconds East for a distance of 75.06 feet to a point;

Thence, South 31 degrees 35 minutes 42 seconds East for a distance of 32.01 feet to a point;

Thence, South 59 degrees 54 minutes 10 seconds East for a distance of 53.21 feet to a point;

Thence, South 77 degrees 20 minutes 28 seconds East for a distance of 55.68 feet to a point; Thence, South 72 degrees 11 minutes 12 seconds East for a distance of 56.87 feet to a point;

Thence, South 89 degrees 16 minutes 54 seconds East for a distance of 40.54 feet to a point;

Thence, North 86 degrees 22 minutes 55 seconds East for a distance of 669.95 feet to a point on the western right of way of Red Forbes Road;

Thence, and along and with the western right of way of Red Forbes Road, South 12 degrees 11 minutes 03 seconds West for a distance of 144.29 feet to a point;

Thence, South 09 degrees 42 minutes 11 seconds West for a distance of 337.42 feet to a point;

Thence, South 10 degrees 38 minutes 41 seconds West for a distance of 220.48 feet to a point;

Thence, South 14 degrees 24 minutes 34 seconds West for a distance of 49.97 feet to the Point of Beginning.

The above-described tract also being the same as shown on that certain map entitled "Boundary Survey for Nolan Commercial Contractors, Inc." as recorded in Book 87, Page 191 in the Pitt County Register of Deeds.

Containing 22.733 acres, more or less.

Red Forbes Road R/W...

Beginning at a Point, said Point being the following courses and distances from the northeastern most corner of Common Area 'B' as shown on that certain plat entitled "Final Plat Villa Grande Phase One Section "A" dated June 14, 2017 as recorded in Book 81, Page 180-181 in the Pitt County Register of Deeds:

Along and with the western right of way of Red Forbes Road (SR 2106), North 14 degrees, 24 minutes, 34 seconds East for a distance of 49.97 feet;

Thence, North 10 degrees 38 minutes 41 seconds East for a distance of 206.04 feet to the Point of Beginning.

Thence, from said Point of Beginning, along and with the western right of way of Red Forbes Road (SR 2106), North 10 degrees 38 minutes 41 seconds East for a distance of 14.44 feet to a point;

Thence, North 09 degrees 42 minutes 11 seconds East for a distance of 337.42 feet to a point; Thence, North 12 degrees 11 minutes 03 seconds East for a distance of 144.29 feet to a point; Thence, leaving the western right of way of Red Forbes Road (SR 2106), South 75 degrees 35 minutes 02 seconds East for a distance of 59.39' feet to a point in the eastern right of way of Red Forbes Road (SR 2106);

Thence, along and with the eastern right of way of Red Forbes Road (SR 2106), South 14 degrees 24 minutes 58 seconds West for a distance of 38.10 feet to a point:

Thence, South 12 degrees 08 minutes 18 seconds West for a distance of 51.96 feet to a point; Thence, South 10 degrees 13 minutes 14 seconds West for a distance of 53.61 feet to a point; Thence, South 10 degrees 06 minutes 45 seconds West for a distance of 52.39 feet to a point; Thence, South 09 degrees 37 minutes 13 seconds West for a distance of 59.84 feet to a point; Thence, South 09 degrees 35 minutes 42 seconds West for a distance of 59.69 feet to a point; Thence, South 09 degrees 45 minutes 04 seconds West for a distance of 67.19 feet to a point; Thence, South 09 degrees 47 minutes 30 seconds West for a distance of 12.05 feet to a point; Thence, South 09 degrees 47 minutes 30 seconds West for a distance of 97.47 feet to a point; Thence, leaving the eastern right of way of Red Forbes Road (SR 2106), North 79 degrees 21 minutes 19 seconds West for a distance of 59.45 feet to the Point of Beginning.

Containing 0.67 acres, more or less.

End of Legal Description

RESOLUTION DIRECTING THE TOWN CLERK TO INVESTIGATE A PETITION RECEIVED UNDER NCGS 160A-31

VILLA GRANDE PHASE 3 ANNEXATION PARCEL NUMBERS: 82582, 19880, 80704, 83029

WHEREAS, petitions requesting annexation of an area described in said petitions were received November 14, 2023 by the Town Council; and

WHEREAS, NCGS 160A-31 provides that the sufficiency of the petition shall be investigated by the Town Clerk before further annexation proceedings may take place; and

WHEREAS, the Town Council of the Town of Winterville seems it advisable to proceed in response to this request for annexation.

NOW, THEREFORE, BE IT RESOLVED by the Town Council of the Town of Winterville that:

The Town Clerk is hereby directed to investigate the sufficiency of the above-described petition and to certify as soon as possible to the Town Council the result of the investigation.

Adopted this the 9th day of September 2024.

Richard E. Hines, Mayor

ATTEST:

Donald Harvey, Town Cler

CERTIFICATE OF SUFFICIENCY

VILLA GRANDE PHASE 3 ANNEXATION PARCEL NUMBERS: 82582, 19880, 80704, 83029

To the Town Council of the Town of Winterville, North Carolina:

I, Donald Harvey, Town Clerk, do hereby certify that I have investigated the petition attached hereto and have found as a fact that said petition is signed by all owners of real property lying in the area described herein, in accordance with NCGS 160A-58.1.

In witness whereof, I have hereunto set my hand and affixed the seal of the Town of Winterville this the 10th day of September 2024.

ATTEST:

10

Villa Grande Phase 3 Annexation Town Council Public Hearing-Annexation Mailed on 11/18/24

STATE OF NORTH CAROLINA PITT COUNTY

I, Stephen Penn, Director of Planning and Economic Development of the Town of Winterville, North Carolina, do hereby certify that copies of the attached notice and map were mailed, this day by first class mail, postage prepaid, to the owner of the parcel under consideration and to the owners, as shown on the Pitt County Tax Records, of all abutting parcels. A list of these property owners is also attached hereto.

WITNESS my hand this the 19th day of November, 2024.

Director of Planning & Economic Development

STATE OF NORTH CAROLINA PITT COUNTY

I, Donald A. Harvey, a Notary Public, do hereby certify that Stephen Penn, Economic Development Planner, personally appeared before me this day and acknowledged the due execution of the foregoing certification, for the purposes therein expressed.

WITNESS my hand this the 19th day of November, 2024.

Notary Public

My Commission Expires <u>June 8, 2025</u>



2571 Railroad Street PO Box 1459 Winterville, NC 28590

Phone (252)756-2221 Fax (252)756-3109 www.wintervillenc.com

Town Council Annexation Request & Public Hearing Notice

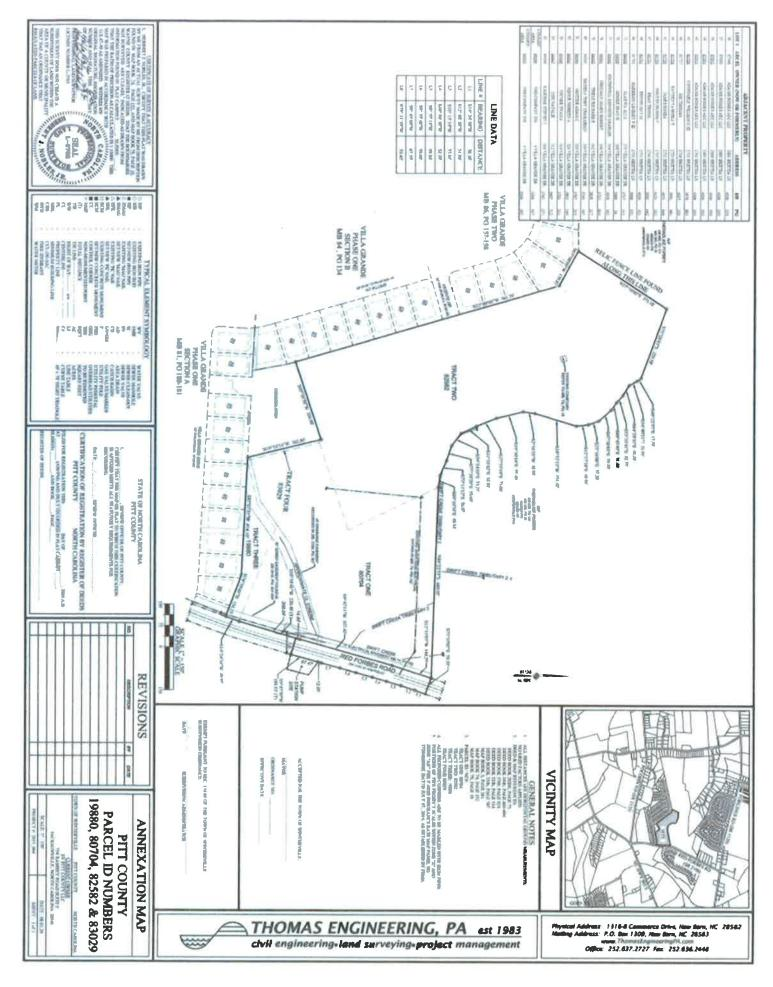
NOTICE IS HEREBY GIVEN that the Winterville Town Council will meet on **Monday December 9**, **2024** at 6:00 pm in the Town Hall Assembly Room at 2571 Railroad Street, for consideration of the following request and to hold a public hearing:

The Town of Winterville has received an **annexation petition for Villa Grande, Phase 3,** Parcel Numbers, 19880, 80704, 83029, and 82582, a 22.733 acre parcel. And a 0.67 portion of the Red Forbes Rd. right-of-way, adjacent to Villa Grande Phase 3. The annexation map is included.

Copies of the Zoning Ordinance and Map are on file at the Planning Department Office in the Town Hall and are available for public inspection by contacting stephen.penn@wintervillenc.com or the Winterville Planning Department at (252) 756-2221 or at wintervillenc.com.

Winterville Citizens are encouraged to attend the meeting and are welcome to speak for or against the proposal at the meeting. Citizens may also view the hearing on the Winterville website at www.wintervillenc.com/videos. If for any reason you have difficulty accessing the Town's video page, please go to the Town's YouTube channel at: www.youtube.com/channel/UChejtVcuiD9O3 zzTrrBj4g.

The public may submit written comments to the Town Clerk's office, 2571 Railroad Street, Winterville, NC 28590, or via email to don.harvey@wintervillenc.com. Please include your name and address.



PO BOX 1863 GREENVILLE NC 27835

LESLIE GUILFORD DILDY 2685 BRITTIA LN WINTERVILLE, NC 28590

ADAMS HOMES AEC LLC 100 WEST GARDEN ST 2ND FL PENSACOLA, FL 32502

YASHEKA HAYNES TRAVIS HAYNES 2725 BRITTIA LN WINTERVILLE, NC 28590

THONG PHAN
DUNG NGOC CAO
2745 BRITTIA LN
WINTERVILLE, NC 28590

ALI ALAKWA 570 VILLA GRANDE DR WINTERVILLE, NC 28590

JAMES FREEMAN 548 VILLA GRANDE DR WINTERVILLE, NC 28590

ADAM MOTTER
MEGAN MOTTER
530 VILLA GRANDE DR
WINTERVILLE, NC 28590

NATALIE COX 512 VILLA GRANDE DR WINTERVILLE, NC 28590

PAMELA MANNING SANDRA MANNING HEIRS 211 APPENZELL LN NEW BERN, NC 28562 WILLIAM RAUH
LYNN RAUH
2677 BRITTIA LN
WINTERVILLE, NC 28590

PAMELA ELLIS 2689 BRITTIA LN WINTERVILLE, NC 28590

WILLIAM C CONSTABLE III SUSAN RESSLER 2711 BRITTIA LN WINTERVILLE, NC 28590

HOSEA JAMES 2731 BRITTIA LN WINTERVILLE, NC 28590

GUY DOYON
DEBORAH DOYON
2751 BRITTIA LN
WINTERVILLE, NC 28590

SEAN MOORE ADRIENNE MOORE 566 VILLA GRANDE DR WINTERVILLE, NC 28590

RICHARD THIELE ELIZABETH THIELE 542 VILLA GRANDE DR WINTERVILLE, NC 28590

NISREEN SQOUR MURAD ALSOUDANY 524 VILLA GRANDE DR WINTERVILLE, NC 28590

CHRISTEN HALL 504 VILLA GRANDE DR WINTERVILLE, NC 28590

DENALI HOMEOWNERS ASSOCIATION INC 106 REGENCY BLVD GREENVILLE, NC 27858 LATISHA GRAY 2681 BRITTIA LN WINTERVILLE, NC 28590

CHRISTOPHER TAGGET MORGAN TAGGETT 2695 BRITTIA LN WINTERVILLE, NC 28590

THOMAS IGE
ABIODUN IGE
2719 BRITTIA LN
WINTERVILLE, NC 28590

HUONG NGUYEN
CHAU NGUYEN
2737 BRITTIA LN
WINTERVILLE, NC 28590

LINDSEY HARRISON III ANNE HARRISON 2755 BRITTIA LN WINTERVILLE, NC 28590

KENNETH SOUTHWELL OLGA SOUTHWELL 554 VILLA GRANDE DR WINTERVILLE, NC 28590

TOBY DANIELS
CHAWATTA DANIELS
536 VILLA GRANDE DR
WINTERVILLE, NC 28590

TWANA JOYNER
518 VILLA GRANDE DR
WINTERVILLE, NC 28590

VILLA GRANDE HOMEOWNERS
ASSOCIATION INC
1612 MILITARY CUTOFF RD SUITE 108
WILMINGTON, NC 28403

TOWN OF WINTERVILLE PO BOX 1459 WINTERVILLE, NC 28590 CONNIE HOOKER
JACQUELINE HOOKER
410 DENALI RD
WINTERVILLE, NC 28590

JONATHAN GUTTENBERGER
ASHLEY GUTTENBERGER
2460 KODIAK DR
WINTERVILLE, NC 28590

ANTHONY COBB
DEMETRISE COBB
2476 KODIAK DR
WINTERVILLE, NC 28590

SV PITT COUNTY LLC 754 RAMSEY RD STE F JACKSONVILLE, NC 28546 DOROTHY LEE 2468 KODIAK DR WINTERVILLE, NC 28590

Town of Winterville

Annexation Ordinance

Ordinance No: 24-0-121

Property Annexed: Villa Grande Phase 3; Parcels 82582, 19880, 80704, 83029. Thomas Engineering, PA. Ordinance Adopted: December 9, 2024

Effective Date: December 31, 2024

Mail to:

Town of Winterville PO Box 1459 Winterville, NC 28590-1459

AN ORDINANCE TO EXTEND THE CORPORATE LIMITS OF THE TOWN OF WINTERVILLE, NORTH CAROLINA

Villa Grande Phase 3; Parcels 82582, 19880, 80704, & 83029.

WHEREAS, the Town Council has been petitioned under NCGS 160A-31 to annex the area described below; and

WHEREAS, the Town Council has, by resolution, directed the Acting Town Clerk to investigate the sufficiency of the petition; and

WHEREAS, the Acting Town Clerk has certified the sufficiency of the petition and a public hearing on the question of annexation was held at the Winterville Town Hall at 6:00 pm on December 9, 2024 after due notice was given by publication on November 20, 2024 and November 27, 2024; and

WHEREAS, the Town Council finds that the petition meets the requirements of NCGS 160A-31;

NOW, THEREFORE, BE IT RESOLVED by the Town Council of the Town of Winterville, North Carolina that:

Section 1. By virtue of the authority granted by NCGS 160A-31, the following described territory is hereby annexed and made part of the Town of Winterville as of December 31, 2024:

Villa Grande Phase 3
Exhibit "A"
Legal Description
Parcel Numbers 19880, 80704, 82582 and 83029
Winterville, Pitt County, North Carolina

Beginning at a Point, said Point being the northeastern most corner of Common Area 'B' as shown on that certain plat entitled "Final Plat Villa Grande Phase One Section "A" dated June 14, 2017 as recorded in Book 81, Page 180-181 in the Pitt County Register of Deeds. Thence, from said Point of Beginning, along North 74 degrees 59 minutes 48 seconds West for a distance of 154.33 feet to a point: Thence, South 87 degrees 07 minutes 51 seconds West for a distance of 414.10 feet to a point: Thence, North 19 degrees 33 minutes 14 seconds West for a distance of 262.80 feet to a point; Thence, South 65 degrees 56 minutes 58 seconds West for a distance of 286.98 feet to a point; Thence, turning to the northwest and along and with the eastern boundary line of the Villa Grande Phase One Section "B" as recorded in Map Book 84, Page 134 of the Pitt County registry, North 22 degrees 00 minutes 00 seconds West for a distance of 961.70 feet to a point; Thence, North 67 degrees 00 minutes 00 seconds West for a distance of 138.81 feet to a point; Thence, North 27 degrees 10 minutes 00 seconds East for a distance of 371.18 feet to a point; Thence, South 75 degrees 20 minutes 43 seconds East for a distance of 259.58 feet to a point; Thence, South 40 degrees 22 minutes 57 seconds East for a distance of 17.79 feet to a point; Thence, South 34 degrees 40 minutes 21 seconds East for a distance of 31.91 feet to a point; Thence, South 64 degrees 29 minutes 35 seconds East for a distance of 41.35 feet to a point; Thence, South 53 degrees 33 minutes 41 seconds East for a distance of 32.75 feet to a point; Thence, South 60 degrees 43 minutes 49 seconds East for a distance of 31.46 feet to a point; Thence, South 47 degrees 26 minutes 05 seconds East for a distance of 59.39 feet to a point; Thence, South 25 degrees 16 minutes 00 seconds East for a distance of 37.20 feet to a point; Thence, South 12 degrees 27 minutes 38 seconds East for a

distance of 42.01 feet to a point; Thence, South 10 degrees 52 minutes 13 seconds West for a distance of 151.42 feet to a point; Thence, South 02 degrees 16 minutes 35 seconds West for a distance of 42.95 feet to a point; Thence, South 19 degrees 30 minutes 18 seconds East for a distance of 97.46 feet to a point; Thence, South 27 degrees 55 minutes 19 seconds East for a distance of 75.06 feet to a point; Thence, South 31 degrees 35 minutes 42 seconds East for a distance of 32.01 feet to a point; Thence, South 59 degrees 54 minutes 10 seconds East for a distance of 53.21 feet to a point; Thence, South 77 degrees 20 minutes 28 seconds East for a distance of 55.68 feet to a point; Thence, South 72 degrees 11 minutes 12 seconds East for a distance of 56.87 feet to a point; Thence, South 89 degrees 16 minutes 54 seconds East for a distance of 40.54 feet to a point; Thence, North 86 degrees 22 minutes 55 seconds East for a distance of 669.95 feet to a point on the western right of way of Red Forbes Road: Thence, and along and with the western right of way of Red Forbes Road. South 12 degrees 11 minutes 03 seconds West for a distance of 144.29 feet to a point; Thence, South 09 degrees 42 minutes 11 seconds West for a distance of 337.42 feet to a point; Thence, South 10 degrees 38 minutes 41 seconds West for a distance of 220.48 feet to a point; Thence, South 14 degrees 24 minutes 34 seconds West for a distance of 49.97 feet to the Point of Beginning. The abovedescribed tract also being the same as shown on that certain map entitled "Boundary Survey for Nolan Commercial Contractors, Inc." as recorded in Book 87, Page 191 in the Pitt County Register of Deeds. Containing 22.733 acres, more or less.

Red Forbes Road R/W.

Beginning at a Point, said Point being the following courses and distances from the northeastern most corner of Common Area 'B' as shown on that certain plat entitled "Final Plat Villa Grande Phase One Section "A" dated June 14, 2017 as recorded in Book 81, Page 180-181 in the Pitt County Register of Deeds: Along and with the western right of way of Red Forbes Road (SR 2106), North 14 degrees, 24 minutes, 34 seconds East for a distance of 49.97 feet; Thence, North 10 degrees 38 minutes 41 seconds East for a distance of 206.04 feet to the Point of Beginning. Thence, from said Point of Beginning, along and with the western right of way of Red Forbes Road (SR 2106), North 10 degrees 38 minutes 41 seconds East for a distance of 14.44 feet to a point; Thence, North 09 degrees 42 minutes 11 seconds East for a distance of 337.42 feet to a point; Thence, North 12 degrees 11 minutes 03 seconds East for a distance of 144.29 feet to a point; Thence, leaving the western right of way of Red Forbes Road (SR 2106), South 75 degrees 35 minutes 02 seconds East for a distance of 59.39' feet to a point in the eastern right of way of Red Forbes Road (SR 2106); Thence, along and with the eastern right of way of Red Forbes Road (SR 2106), South 14 degrees 24 minutes 58 seconds West for a distance of 38.10 feet to a point: Thence, South 12 degrees 08 minutes 18 seconds West for a distance of 51.96 feet to a point; Thence, South 10 degrees 13 minutes 14 seconds West for a distance of 53.61 feet to a point; Thence, South 10 degrees 06 minutes 45 seconds West for a distance of 52.39 feet to a point; Thence, South 09 degrees 37 minutes 13 seconds West for a distance of 59.84 feet to a point: Thence, South 09 degrees 35 minutes 42 seconds West for a distance of 59.69 feet to a point: Thence, South 09 degrees 45 minutes 04 seconds West for a distance of 67.19 feet to a point: Thence, South 09 degrees 47 minutes 30 seconds West for a distance of 12.05 feet to a point; Thence, South 09 degrees 47 minutes 30 seconds West for a distance of 97.47 feet to a point; Thence, leaving the eastern right of way of Red Forbes Road (SR 2106), North 79 degrees 21 minutes 19 seconds West for a distance of 59.45 feet to the Point of Beginning. Containing 0.67 acres, more or less.

End of Legal Description


Section 2. Upon and after December 31, 2024, the above-described territory and its citizens and property shall be subject to all debts, laws, ordinances, and regulations in force in the Town of Winterville and shall be entitled to the same privileges and benefits as other parts of the Town of Winterville. Said territory shall be subject to municipal taxes according to NCGS 160A-58.10.

Section 3. the Mayor of the Town of Winterville shall cause to be recorded in the Office of the Register of Deeds of Pitt County, and in the Office of the Secretary of State in Raleigh, North Carolina, an accurate map of the annexed territory, described in Section 1 above, together with a duly certified copy of this ordinance. Such map shall also be delivered to the County Board of Elections, as required by NCGS 163-288.1.

Adopted th	nis the 9 th day of December 2024.	
	Richard E Hines, Mayor	
ATTEST:		
Donald Harvey, Town Clerk		

Nor	th	Ca	rol	ina
Pitt	C	oun	tν	

I hereby certify that the foregoing is a true and accurate copy of an ordinance duly adopted by the Town Council of the Town of Winterville, North Carolina, at a meeting held on December 9, 2024 at 6:00 pm at the Town Hall in the Town of Winterville.
IN WITNESS WHEREOF I have hereunto set my hand and have caused the official corporate seal of the Town of Winterville to be affixed, this day of December 2024.
Donald Harvey, Town Clerk
North Carolina Pitt County
I, Kristin L. Godley, a Notary Public, do hereby certify that Donald Harvey, Town Clerk, personally appeared before me this day and acknowledged the due execution of the foregoing certification, for the purpose therein expressed.
WITNESS my hand and notarial seal this day of December 2024.
NOTARY PUBLIC
My Commission Expires:



Town of Winterville Town Council Agenda Abstract

Item Section: Public Hearings

Meeting Date: December 9, 2024

Presenter: Stephen Penn, Planning and Economic Development Director

Item to be Considered

Subject: Southbrook Planned Unit Development (PUD) Rezoning/Amendment.

Action Requested: Hold the Public Hearing.

Attachment: Rezoning Application; Metes and Bounds Description; Boundary Survey; Existing PUD Development Standards (Ordinance Number 23-O-011); Proposed/Amended PUD Document, Staff Report; Proposed Rezoning Map with Single Family Attached area change; Certified Notice to Adjoining Property Owners; Planning and Zoning's Consistency and Reasonableness Statements.

Prepared By: Stephen Penn, Planning and Economic Development Director Date: 11/25/2024

ABSTRACT ROUTING:

☑ TC: 12/3/2024 ☑ Final: tlp - 12/3/2024 ☑ Final: tlp - 12/3/2024

Supporting Documentation

Southbrook Subdivision was designed as a Planned Unit Development (PUD). PUDs are Conditional Zoning Districts that allow flexibility in design. Southbrook's land is a perfect candidate for such a development due to its significant amount of environmentally sensitive land. The Southbrook PUD allows the developer to cluster the development into smaller pockets to reach a density in alignment with the Comprehensive Land Use Plan, to create a comprehensive design, and to ensure minimal impact to environmental features.

Southbrook received an R-6 Conditional District and Multi-Family Conditional District PUD rezoning approval on 1.9.23. The Southbrook PUD, Ordinance 23-O-011 contains its own development standards. Anything that is not included and approved within the Southbrook PUD Development standards are subject to normal Town of Winterville Standards.

An overview of Southbrook's Proposed Ordinance Amendments for 12.9.2024 Public Hearing:

- Replacing the existing single-family detached minimum square footage requirement:
 - o From the existing 1,800 heated square feet minimum for all single-family detached homes,
 - To 1,600 heated sf minimum for two story single-family detached homes, and;
 - To 1,500 heated sf minimum for one story single-family detached homes.
- Replacing the existing single-family attached minimum square footage requirement:
 - o From the existing 1,600 heated square feet minimum for single-family attached units,
 - To 1,400 heated square feet minimum for single-family attached units.
- Adding a requirement: that requires each single-family <u>attached</u> home to have at least one, one-car garage.
- Modifying the <u>location</u> of the <u>Single-Family attached</u> homes/ Multi-Family Residential (M-R)
 Zoning District. This request involves the expansion of the Multi-Family Residential Zoning District area; however it would not permit more Single-Family <u>Attached</u> units within the Subdivision. A maximum of 154 Single-family attached units will remain.
- Adding a statement/requirement: that there shall be Multiple Single-Family <u>detached</u> Homes available within the subdivision.

- Adding a "Design/Deviation Flexibility" Statement: Southbrook is requesting Town Staff to be granted
 the authority to approve lot width modifications for all single-family <u>detached</u> lots during Construction
 Drawings review, without further revisions to the zoning districts, PUD Development Plan or Preliminary
 Plat. Provided, they meet the minimum lot widths as detailed within Southbrook Planned Unit
 Development (PUD) Plan. And, that the overall density will not exceed the 612 lots (458 Single Family
 Detached Lots).
 - ** All other aspects of the existing zoning district/PUD are to remain the same.

*Planning and Zoning Unanimously Recommended Approval at their October 21, 2024 meeting.

More information and details may be found within the attachments and the staff report.

***** Please note that this is a separate request than was heard at the September 2024 Planning and Zoning Meeting. The applicant withdrew that request, prior to Town Council's scheduling of the Public Hearing, and thus the applicant was able to revise their request and resubmit.

Budgetary Impact: TBD.

Recommendation: Hold the Public Hearing and Review proposed Amendment to determine if it is "Consistent with the Comprehensive Land Use Plan and is reasonable".



REZONING APPLICATION TOWN OF WINTERVILLE

2571 Railroad Steet P O Box 1459 Winterville, NC 28590 Phone: (252) 756-2221

Sta	ff Use Only	
Appl. #_		

OWNERSHIP INFORMATION:
Applicant: SouthbrookNC, LLC
Address: 4350 Lassiter@ North Hills Ave., Suite 256, Raleigh, NC 27609-5792
Phone #:(704) 995-2507
Owner: _ Chapel Hill Foundation
Address: 300 South Building, CN 1000, Chapel Hill, NC 27599
Phone #:(919) 962-2336
PROPERTY INFORMATION
Parcel #: _11636, 15006, 11638, 82096, 82094_ Area (square feet or acres): _+/-245.43_
Current Land Use: Vacant
Location of Property: Off of Church Street and Laurie Ellis Road
ZONING REQUEST
Existing Zoning: PUD (Ordinance 23-0-011) Requested Zoning: PUD
Reason for zoning change: Requesting minor revisions to the original PUD approval including revisions to
maximize options and flexibility for all housing products.

This application shall be accompanied by the following items:

- A map drawn to a scale of not less than 400 feet to the inch and not more than 20 feet to the inch showing the land covered by the proposed amendment;
- A legal description of the property;
- A list of the names and addresses of all owners of property involved in the map change and all adjoining property owners as shown on County tax records:
- A filing fee according to a regularly adopted Fee Schedule of the Town.

OWNER/AGENT STATEMENT I, Scott Moore , being the Owner or Agent (if Agent, complete section below) request that the attached rezoning request be placed on the agenda of the Planning and Zoning I understand that failure to address any item in the zoning amendment application requirements of the zoning ordinance my result in the rezoning request not meeting the minimum submission requirements and will be returned to me for revision and resubmission at the next regular review cycle. All owners of the property must sign the application. Signature Date AGENTS ACTING ON BEHALF OF THE PROPERTY OWNER MUST HAVE A NOTE: NOTARIZED STATEMENT FROM THE PROPERTY OWNER GIVING THEM THE AUTHORITY TO ACT ON THE OWNER'S BEHALF. All owners of the property must sign the application. athan Knuffman, being the Owner of the property described herein, Scott Moore as agent for the purpose of this do hereby authorize application. Signature _____ day of ___(Sworn to and subsert eme, this ___

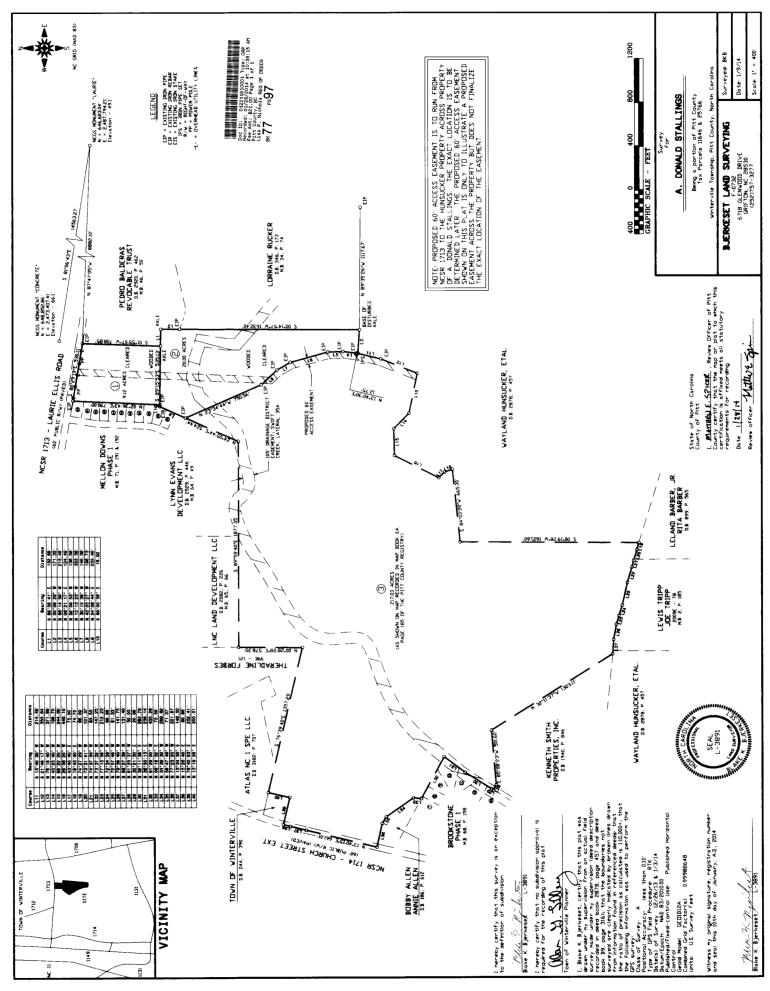
My Commission Expire

Staff Use Only			
Appl. #: Fee Amo	ount Date Pai	d	
Planning Board Recommendation: Al	PPROVED Meeting Date	e:	
Conditions/Comments:			
Town Council Decision: APPROVE DENIE	<i>c</i> =		
Conditions/Comments:			

Legal Description For Chapel Hill Foundation Real Estate Holdings LLC Winterville Township, Pitt County North Carolina

Commencing at a point, said point being an iron pipe found along the eastern right-of-way of Church Street Ext. (SR 1714) in Winterville Township, Pitt County, North Carolina. Point further described as the northwestern corner of the Annie Mae E. Allen Life Estate property as recorded in Deed Book DC108, Page 1, Pitt County Registry. Point also described as a western corner of the Chapel Hill Foundation Real Estate Holdings Inc. property as recorded in Deed Book 3448 Page 378 and the POINT OF BEGINNING. Thence along the eastern right-of-way of Church Street Ext. N 13°49'16" E a distance of 839.61 feet to an iron pipe found. Thence with a curve turning to the right with an arc length of 34.22 feet, with a radius of 970.00 feet, with a chord bearing of N 14°49'55" E, with a chord length of 34.22 feet to an iron pipe found. Thence S 76°40'42" E a distance of 221.56 feet to an iron pipe found. Thence N 13°21'42" E a distance of 199.94 feet to an iron pipe found. Thence S 76°41'35" E a distance of 48.55 feet to an iron pipe found. Thence S 76°43'28" E a distance of 79.97 feet to an iron pipe found. Thence S 76°41'04" E a distance of 80.06 feet to an iron pipe found. Thence S 76°43'38" E a distance of 80.00 feet to an iron pipe found. Thence S 76°38'17" E a distance of 79.88 feet to an iron pipe found. Thence S 76°42'13" E a distance of 95.07 feet to an iron pipe found. Thence S 76°53'54" E a distance of 233.88 feet to an iron pipe found. Thence S 76°11'58" E a distance of 80.03 feet to an iron pipe found. Thence S 76°18'57" E a distance of 79.91 feet to an iron pipe found. Thence S 76°44'16" E a distance of 81.00 feet to an iron pipe found. Thence S 76°02'02" E a distance of 48.73 feet to an iron pipe found. Thence S 77°35'50" E a distance of 31.28 feet to an iron pipe found. Thence S 76°36'08" E a distance of 338.06 feet to an iron pipe found. Thence N 00°31'39" E a distance of 182.63 feet to an iron pipe found. Thence N 00°29'08" E a distance of 330.30 feet to an iron pipe found. Thence N 00°38'02" E a distance of 65.26 feet to an concrete monument. Thence N 89°59'29" E a distance of 114.37 feet to an iron pipe found. Thence N 89°58'14" E a distance of 203.88 feet to an iron pipe found. Thence N 89°58'34" E a distance of 28.92 feet to an iron pipe found. Thence N 89°56'11" E a distance of 114.38 feet to an iron pipe found. Thence S 89°59'31" E a distance of 173.14 feet to an iron pipe found. Thence S 89°54'48" E a distance of 87.40 feet to an iron pipe found. Thence N 89°58'10" E a distance of 172.53 feet to an iron pipe found. Thence S 89°56'54" E a distance of 590.76 feet to an iron pipe found. Thence N 89°50'17" E a distance of 80.27 feet to an iron pipe found. Thence S 89°50'37" E a distance of 79.81 feet to an iron pipe found. Thence S 89°57'59" E a distance of 137.59 feet to an iron pipe found. Thence N 89°56'43" E a distance of 94.24 feet to an iron pipe found. Thence N 24°10'01" E a distance of 80.18 feet to an iron pipe found. Thence N 23°59'09" E a distance of 140.25 feet to an iron pipe found. Thence N 24°08'47" E a distance of 80.05 feet to an iron pipe found. Thence N 24°05'04" E a distance of 79.83 feet to an iron pipe found. Thence N 23°59'17" E a distance of 95.32 feet to an iron pipe found. Thence N 24°13'03" E a distance of 59.81 feet to an iron pipe found. Thence N 24°15'41" E a distance of 95.06 feet to an iron pipe found. Thence N 24°08'17" E a distance of 80.01 feet to an iron pipe found. Thence N 24°06'04" E a distance of 68.97 feet to an iron pipe found. Thence N 25°06'13" E a distance of 44.47 feet to an iron pipe found. Thence N 02°31'42" E a distance of 102.94 feet to an iron pipe found.

Thence N 02°35'22" E a distance of 79.97 feet to an iron pipe found. Thence N 02°40'37" E a distance of 80.02 feet to an iron pipe found. Thence N 02°38'11" E a distance of 79.90 feet to an iron pipe found. Thence N 02°38'58" E a distance of 80.02 feet to an iron pipe found. Thence N 02°37'12" E a distance of 80.03 feet to an iron pipe found. Thence N 02°36'39" E a distance of 65.77 feet to an iron pipe found. Thence N 02°37'37" E a distance of 80.53 feet to an iron pipe found. Thence N 02°34'45" E a distance of 100.31 feet to an iron pipe found along the southern right-of-way of Laurie Ellie Road (SR 1713). Thence across the right-of-way of Laurie Ellis Road N 09°30'52" E a distance of 60.00 feet to a point. Thence down the northern right-of-way of Laurie Ellis Road S 80°29'08" E a distance of 530.03 feet to a point. Thence across the right-of-way of Laurie Ellis Road S 09°30'52" W a distance of 60.00 feet to an iron pipe found. Thence S 01°56'14" W a distance of 708.73 feet to an existing axle. Thence S 88°58'00" E a distance of 152.87 feet to an existing axle. Thence S 00°09'02" W a distance of 171.26 feet to an iron pipe found. Thence S 00°13'41" W a distance of 1632.07 feet to an existing axle. Thence N 86°17'28" W a distance of 215.90 feet to an iron pipe found. Thence S 13°39'00" W a distance of 214.53 feet to an iron pipe found. Thence S 21°51'13" W a distance of 355.50 feet to an iron pipe found. Thence N 78°17'01" W a distance of 371.81 feet to an iron pipe found. Thence N 45°24'01" W a distance of 198.70 feet to an iron pipe set. Thence S 88°23'03" W a distance of 244.59 feet to an iron pipe found. Thence S 26°55'31" W a distance of 449.06 feet to an iron pipe found. Thence S 42°39'50" E a distance of 75.00 feet to an iron pipe found. Thence S 19°34'18" E a distance of 74.12 feet to an iron pipe found. Thence S 84°01'21" W a distance of 665.25 feet to an iron pipe set. Thence S 00°28'33" W a distance of 65.15 feet to a concrete monument. Thence S 00°19'26" W a distance of 1555.90 feet to an iron pipe found. Thence N 74°31'09" W a distance of 65.83 feet to an iron pipe found. Thence N 73°35'21" W a distance of 101.37 feet to an iron pipe found. Thence N 74°41'15" W a distance of 63.53 feet to an iron pipe found. Thence N 73°41'32" W a distance of 147.25 feet to an iron pipe found. Thence N 77°17'38" W a distance of 212.23 feet to an iron pipe found. Thence N 72°38'39" W a distance of 99.96 feet to an iron pipe found. Thence N 73°01'28" W a distance of 81.53 feet to an iron pipe found. Thence N 79°42'20" W a distance of 141.75 feet to an iron pipe found. Thence N 86°31'20" W a distance of 131.43 feet to an iron pipe found. Thence N 32°10'26" W a distance of 1303.35 feet to concrete monument. Thence S 85°20'28" W a distance of 501.60 feet to an iron pipe set. Thence N 61°11'51" W a distance of 51.66 feet to an iron pipe set. Thence N 33°16'57" E a distance of 74.40 feet to an iron pipe found. Thence N 33°16'57" E a distance of 101.95 feet to an iron pipe found. Thence N 33°32'17" E a distance of 202.81 feet to an iron pipe found. Thence N 35°14'59" E a distance of 173.09 feet to an iron pipe set. Thence N 62°59'38" W a distance of 20.21 feet to an iron pipe found. Thence N 62°59'38" W a distance of 97.24 feet to an iron pipe found. Thence N 63°12'47" W a distance of 176.47 feet to an iron pipe found. Thence N 63°11'09" W a distance of 108.02 feet to an iron pipe found. Thence N 63°18'50" W a distance of 31.73 feet to an iron pipe found. Thence N 06°25'46" E a distance of 72.99 feet to an iron pipe found. Thence N 34°39'10" W a distance of 299.54 feet to an iron pipe found. Thence N 58°37'40" W a distance of 71.17 feet to an iron pipe found. Thence N 77°23'18" W a distance of 192.29 feet to an iron pipe found and the POINT OF BEGINNING and containing 246.177 acres (10723486 square feet).



Ordinance No: 23-O-011

AN ORDINANCE TO AMEND CHAPTER 155 ZONING ORDINANCE OF THE CODE OF ORDINANCES OF THE TOWN OF WINTERVILLE, NORTH CAROLINA OFFICIAL ZONING MAP

WHEREAS, The Coley Group has requested amendment of the Zoning Ordinance of the Town of Winterville by rezoning of the property described herein from Agricultural Residential (AR) to PUD Conditional District (R-6 CD and MR CD).

WHEREAS, a public hearing on the question of this zoning amendment was held, at the Winterville Town Hall at 7:00 p.m. on January 9, 2023, after due notice publication on December 28, 2022 and January 4, 2023; and

WHEREAS, due notice of said public hearing was also given by first class mail to the owners of all parcels, as shown on the County Tax Records, adjoining the parcel under consideration, certification of which has been to the Winterville Town Council; and

WHEREAS, due notice of said public hearing was also given by posting a rezoning request notice on the subject property;

WHEREAS, the Winterville Town Council finds that the proposed rezoning is in compliance with the Town of Winterville's Comprehensive Land Use Plan;

NOW, THEREFORE, BE IT ORDAINED by the Town Council of the Town of Winterville, North Carolina that:

Section 1. The Town of Winterville Zoning Ordinance, Official Zoning Map, is hereby amended by rezoning the following described track from Agricultural Residential (AR) to PUD Conditional District (R-6 CD and MR CD) and is governed by the attached PUD document and unified development plan.

The Coley Group, a 245.43-acre tract land located on Laurie Ellis Road and Church Street Ext. Tax Parcels 15006, 11636, 11638, 82094 and 82096, and being more particularly described on the attached legal description provided below.

LEGAL DESCRIPTION OF PROPERTY REZONED FROM R-15 to GB CD THE OVERTON GROUP WINTERVILLE TOWNSHIP, PITT, NC

TAX PARCEL #15006:

The following property acquired by A. Donald Stallings by Deed from Roy C. Mills and wife dated May 5, 2005, recorded in Book 1906, Page 113, Pitt County Registry:

PARCEL 1:

BEING all of the lands (EXCEPTING Tract "A" containing 25.2 acres and Tract "B" containing 2.25 acres and Tract "C" containing 2.06 acres and Tract "D" containing 7.2 acres) as shown and described on that certain "MAP FOR RECORD FOUNTAIN W. CARROLL," dated March 23, 1966, and prepared by R. J. Strickland, R.S., which said map is recorded in Map Book 15 at page 21, Pitt County Registry, reference to which is hereby made for a more accurate description.

The lands herein described and conveyed contain 138.74 acres after excepting Tracts "A", "B", "C" and "D" as hereinabove excepted and specified. Being the identical property conveyed by Mary Frances Albritton Carroll (widow) to Roy Mills and wife, Jean Mills by deed dated January 17, 1968, recorded in Book M37, Page 440, Pitt County Registry.

PARCEL 2:

First Tract.: That certain tract or parcel of land situate, lying and being in Winterville Township, Pitt County, North Carolina, and located 408 feet eastwardly from the "First Tract" described in the deed from R. M. Abbott et ux to Lucy Abbott Hunsucker, dated March 21, 1962, and recorded in Book 0-33 at page 355 of the Pitt County Registry, and connected with said "First Tract" herein referred to by a path as shown on the map recorded in Map Book 10 at page 137 in the Office of the Register of Deeds of Pitt County, to which map reference is hereby made, and beginning at a point in the center of the path 408 eastwardly, when measured along the center of the path, from the "First Tract" herein referred to, and running thence North 26 deg. 15 min. East, 100 feet; thence North 52 deg. East, 134 feet; thence S. 36 deg. East, 181 feet; thence S. 9 deg. 45 min. West, 300 feet; thence North 84 deg. 15 min. West, 218 feet; thence North 19 deg. 30 min. West, 147 feet; thence North 29 deg. 15 min. East, 121 feet to the point of the beginning, and containing 2.25 acres, more or less, and being the "Second Tract" described in the deed recorded in Book 0-33 at page 355 of said Registry and hereinabove referred to.

Second Tract.: That certain tract or parcel of land situate, lying and being in Winterville Township, Pitt County, North Carolina, bounded on the north, east and south by the lands of Roy Mills, and on the west by a ditch and the lands of Lucy Abbott Hunsucker on the west side of said ditch, and beginning at the northeast corner of the 25.2-acre tract of land described as "First Tract" in the deed from R. M. Abbott et al, to Lucy Abbott Hunsucker, recorded in Book 0-33 at page 355 of the Pitt County Registry, in Roy Mills' line, and running thence South 11 deg. West, with Roy Mills' line, 312 feet; thence North 86 deg. 15 min. West, 112 feet, more or less, to the center line of a ditch; thence northwardly, with the center line of said ditch, 315 feet, more or less, to the line of Roy Mills; thence with his line. South 79 deg. 30 min. East, 90 feet, more or less, to the point of beginning and containing of an acre, more or less, and being the easternmost portion of the 25.2 acre tract ofland described in the deed recorded in Book 0-33 at page 355 of the Pitt County Registry.

The above 2 parcels being the identical property conveyed by deed from Wayland L. Hunsucker and wife, Lucy Abbott Hunsucker, to Roy Mills and wife, Jean Mills, dated January 4, 1973, recorded in Book L4 I, Page 179, Pitt County Registry.

PARCEL 3:

Tract 1:

Containing 23.99 acres, more or less and being Tract No. 1 on map entitled Property of A. D. McLawhorn, Jr. and W. L. Hunsucker dated January 30, 1970 and recorded in Map Book 20, Page 2, Pitt County Registry.

Tract 2:

Containing 23.99 acres, more or less, and being Tract No. 2 on map entitled Property of A. D. McLawhorn, Jr. and W. L. Hunsucker dated January 30, 1970 and recorded in Map Book 20, Page 2, Pitt County Registry.

Being the identical property conveyed by deed from Martin Taylor McLawhorn and Katie Marie Farkus to Roy C. Mills and wife, Jean I. Mills dated September 14, 2002, recorded in Book 1364, Page 644, Pitt County Registry.

TAX PARCELS (#11636 and #11638):

The following property acquired by A. Donald Stallings by Deed from Wayland A. Hunsucker et al dated January 20, 2006, recorded in Book 2056, Page 377, Pitt County Registry and by Quitclaim Deed from Elizabeth Abbott Bridgers et al dated April 30, 2010, recorded at Book 2769, Page 148, Pitt County Registry:

Lying and being in Winterville Township, Pitt County, North Carolina and more particularly described as follows:

<u>Tax Parcel #11636; Tract 1</u>: Being all of Tract I consisting of 19.80 I acres of land as the same appears on that map entitled "Survey for A. Donald Stallings" dated September 8, 2005, revised December 29, 2005, prepared by Baldwin and Associates and recorded in Map Book 64, Page 185, of the Pitt County Public Registry.

<u>Tax Parcel #11638; Tract 2</u>: Being all of Tract 2 consisting of 7.513 acres of land as the same appears on that map entitled "Survey for A. Donald Stallings" dated September 8, 2005, revised December 29, 2005, prepared by Baldwin and Associates and recorded in Map Book 64, Page 185, of the Pitt County Public Registry.

TAX PARCEL #82094:

The following property acquired by A. Donald Stallings by Deed from Margaret M. Nemtuda et al dated March 14, 2014, recorded in Book 3219, Page 288, Pitt County Registry and by Quitclaim Deed and Release from Wayland A. Hunsucker et al dated May 6, 2014, recorded at Book 3219, Page 314, Pitt County Registry:

Lying and being in Winterville Township, Pitt County, North Carolina and more particularly described as follows:

Being all of Tract 1 consisting of 9.12 acres of land as the same appears on that map entitled "Survey for A. Donald Stallings" dated January 9, 2014, prepared by Bjerkeset Land Surveying and recorded in Map Book 77, Page 97, of the Pitt County Public Registry.

TAX PARCEL #82096:

The following property acquired by A. Donald Stallings by Deed from Wayland A. Hunsucker et al dated April 1, 2014, recorded in Book 3219, Page 295, Pitt County Registry:

Lying and being in Winterville Township, Pitt County, North Carolina and more particularly described as follows:

Being all of Tract 2 consisting of 20.00 acres of land as the same appears on that map entitled "Survey for A. Donald Stallings" dated January 9, 2014, prepared by Bjerkeset Land Surveying and recorded in Map Book 77, Page 97, of the Pitt County Public Registry.

End of Legal Description

Ordinance No: 23-O-011

Section 2. This action shall be shown on the Official Zoning Map.

Section 3. This ordinance shall become effective upon adoption.

Adopted this 9th day of January 2023.

Richard E. Hines, Mayor

ATTEST:

Donald Harvey, Town Clerk

Page 4 of 4



Town of Winterville

Plan Unit Development

For

Southbrook

Applicant:

Southbrookne, LLC

4350 Lassiter at North Hills Ave, Ste 256

Raleigh, NC 27609

October 20, 2022



Project Development Team:

Project Manager - Southbrooknc, LLC

4350 Lassiter at North Hills Ave, Ste 256 Raleigh, NC 27609

Contact: Scott Moore scott@thecoleygroup.com

1. Definitions and Construction Terms

Conceptual Plan. The Conceptual Plan is a plan that generally identifies the land use patterns, conceptual design, and density for the development of the Southbrook Property and is attached as Appendix 1. The Conceptual Plan serves as the zoning map for the development, is a condition of this planned density residential rezoning application, and, along with this document, serves to form the Development Plan for the proposed development.

Developer. The Developer of this project is Southbrookno, LLC and/or assigns.

Development Plan. This rezoning application with the Conceptual Plan constitutes the Development Plan.

Home Owners Association (HOA). The HOA is a non-profit corporation for the purposes, among other things, of owning and managing the privately owned common areas and providing governance of the development as a homeowner's association.

Open Space. "Open space" refers to areas of the development that allow for light, air, wildlife habitat, stormwater control, and scenic and recreation use. Also included are areas designed to enhance the privacy or general appearance of the development. Open space shall be owned and maintained by the HOA.

Planned Unit Development (PUD). This zoning designation is established to allow for design flexibility of development and is intended to encourage efficient use of the land and public services and to promote high quality design that will provide a variety of dwelling types as well as support services and open space for the residents of the development. These regulations are intended to permit integration with adjacent residential uses and to promote compatibility with existing and emerging patterns of development.

Town. "Town" refers to the Town of Winterville.

Zoning Ordinance. The Zoning Ordinance for the Town of Winterville. Any term not defined in this document will be as defined in the Zoning Ordinance.

2. Development Plan

The plan will meet the Town's Zoning Ordinance (latest edition) and all standards and policies (latest edition) except as noted otherwise.

The maximum number of units proposed is 612 residential homes (with a maximum of 154 Single Family Attached Homes) on the 245-acre subject property. The Conceptual Subdivision Layout shows the general layout of the proposed development with anticipated use areas and how they mingle throughout the development, connected by open spaces and sidewalks along public roads. The Development Plan also shows the general area of Stormwater Control Devices and Recreational Areas. As the plan is further developed, the actual locations of the proposed stormwater devices, residential product types and locations may vary to conform to the Construction Plans.

The proposed rezoning request is beneficial to the Town because it provides a greater tax base. By concentrating more homes on a smaller footprint, we are maximizing the protection of trees and environmentally sensitive areas which is useful to the future residents by concentrating excess open space, that would normally be included in each lot, into larger preservation areas within the subdivision. This gives the new home buyer a smaller lot with less maintenance and also provides a larger area for recreation for all to enjoy. This also results in less long-term infrastructure maintenance for the Town for the same tax base revenue.

Assuming the Town Council finds this rezoning application favorable, the Construction Drawings will provide a much higher level of technical data and detail appropriate for review by the Town, NCDOT, and other agencies having jurisdiction.

The guidelines and zoning regulations for the development and the agreed upon conditions are included in the Development Plan. To account for both technological innovations and unforeseen marketplace changes, this Development Plan is intended to incorporate flexibility concerning design and development.

Should the Developer want to make changes to the Development Plan, the Planning Director can approve specific minor revisions or changes that represent less intensive uses. An example of one such modification is changing the type of residential use that results in a decrease in density. The approval of the Planning Director is an administrative approval only and all other changes to this Development Plan will constitute a rezoning and require City Council approval.

3. Compliance with Town of Winterville's Comprehensive Land Use Plan

The site referenced in this Development Plan is located on both the south side of Laurie Ellis Road and east of Church Street in Winterville. The proposed property contains approximately 245 acres and includes the areas associated with the following Parcel Identification Numbers: 15006, 11636,11638, 82096, 82094.

The site falls under the Town of Winterville's jurisdiction for planning and land use control. According to Town's Comprehensive Land Use Plan from 2019, the site is shown as medium to high on the Residential Land Use Suitability Map as part of the community assessment. Our proposal shall meet the guidelines of the Healthy Neighborhoods and Environment section by "Developing in a way that alleviates impacts to the natural environment including, flood sensitive areas, trees and valuable natural resources". We are also proposing to adhere to the "Connectivity and Mobility section by creating safe connections between neighborhoods, destinations and services. We will utilize existing public street connections with adjacent communities and also provide stub connections to adjacent lands for future connectivity. Our plan shall adhere to the Future Land Use Map as we will provide a "Suburban Residential" community with 2.5 units per acre with smaller lot sizes that will meet standards for open space and amenities.

4. Common Areas

Common Areas may include, but are not limited to, open spaces and shared amenities like butterfly gardens, dog parks, playgrounds, pool, structures, walking trails, etc. Every lot owner will have the right of ingress and egress, use, and enjoyment in and to the Common Areas, subject to the rules and regulations of the HOA, which rights are appurtenant to and pass with title to every lot.

5. Residential Restrictions

The agents and employees of the Developer and the HOA will have the right to enter onto any lots in the development to control certain actions or activities on such lots. These actions include, but are not limited to, the following:

- A. On and off-street parking on common areas and lots,
- B. Erection of signage,
- C. Solicitation by property owners and non-property owners,
- D. Access by non-property owners,
- E. Construction or placement of temporary structures,
- F. Construction of accessory buildings,
- G. Maintenance of lots (both pre- and post-construction), and
- H. Erection of decorative poles for street or non-regulatory signs within public rights of way if Town approval is granted for the same. These are the responsibility of the HOA to install, repair, and replace at no cost to the Town.

More specific guidelines concerning these actions/activities may be adopted by the Developer and/or the HOA. Subsequently, the Developer and/or the HOA will have the right to enforce these actions/activities in accordance with Town rules, regulations, and ordinances.

6. Dimensional Standards

For each subdivided lot, the dimensions of the lot, yard, and setback will be determined by the Developer as stated in Article VII. Table of Area, Yard, Height Requirements; Section 7.1 Dimensional Requirements as shown in Appendix 2.

7. Regulation of Open Space

The regulation of Open Space within the development will be done by the Developer and the HOA. As such, the Developer and/or the HOA may implement policies regarding towing, parking, access, signage, and trespassing within the development.

8. Driveways/Roadway Access and Sidewalks

Concrete will be used to surface all residential driveways. Utility drives, maintenance areas, drives to temporary structures, access drives to public utility services, and other similar drives can use alternative surface options as approved by the Town's Public Works and Fire departments. Sidewalks in the development will be installed at as per the approved street cross sections generally 5' wide and on one side of the street with the exception of cul-desacs.

9. Building & Aesthetics for Single Family Detached Homes

Town ordinances will be met during construction of the development. The HOA will retain authority over the aesthetic aspects of construction such as architectural style elements, appearance, and color through its architectural control mechanisms. All single-family homes will have the following:

- 1. All homes will have a minimum of 1800 heated square feet.
- 2. Dimensional architectural roof shingle.
- 3. 6" min. roof overhang on all sides.
- 4. All homes will include a 2-car garage.
- 5. The same elevation is not allowed to be built (1) side by side, (2) across the street, or (3) diagonally from one another.
- 6. Garage doors will be decorative and/or contain windows.

10. Building & Aesthetics for Single Family Attached Homes

The HOA will retain authority over the aesthetic aspects of construction such as architectural style elements, appearance, and color through its architectural control mechanisms. All single family attached homes will have the following:

- 1. All homes will have a minimum of 1600 heated square feet.
- 2. Dimensional architectural roof shingle.
- 3. 6" min. roof overhang on all sides.

11. Signs (Non-Regulatory)

Entrance signage must be on a parcel that is owned by the HOA or within a signage easement on an owner's property.

The Developer and the HOA will control all applications, permitting, erection and maintenance of all non-regulatory signs within the development. The Town shall permit and inspect all signs that relate to all local, state, and federal building codes.

For all signs (including those that are temporary in nature) erected in public rights-of-way or in view of publicly maintained access, the Developer and the HOA will abide by all sign regulations and limitations as set in the Zoning Ordinance.

12. **District Regulations**

The Developer and the HOA will encourage efficient use of the land and public services and promote high quality design that provides a variety of dwelling types along with adequate support services and open space for the residents of the development. The district regulations are intended to allow for innovative development that is integrated with proposed adjacent uses and compatible with existing patterns of development.

13. Developer and HOA Requirements

The Developer and the HOA will meet the following requirements:

- A. The Developer and the HOA agree to be responsible for the maintenance and perpetual existence of common areas.
- B. When individual lots that are not a part of an approved and platted subdivision are to be sold, a new subdivision construction and final plat shall be submitted to and approved by the Town and recorded in Pitt County Register of Deeds prior to the sale of lots and granting of any building permit.
- C. The Developer or the HOA must authorize the subdivision or recombination of property prior to the required approval by Town staff.
- D. No building permit for any structure within the development shall be issued until all required improvements are completed or bonded in accordance with the approved construction plans and conditionally accepted by the Public Works Department.
- E. The maximum allowable density shall not exceed 2.5 units per gross acre based on the

- total acres in the development.
- F. Land additions to the development may be made in increments of any size and will be subject to this Development Plan.
- G. A variety of dwelling unit styles will be proposed for the development and support uses with adherence to the minimum residential lot areas per Article VII. Table of Area, Yard, Height Requirements; Section 7.1 Dimensional Requirements as shown in Appendix 2.
- H. Setback from public rights-of-way: Any building that is erected, reconstructed, or moved shall be setback a minimum of 20 feet (required by code) from the right-of-way line.
- I. Height Requirements. Maximum building height shall not exceed the heights as stated on the Article VII. Table of Area, Yard, Height Requirements; Section 7.1 Dimensional Requirements.
- J. Open Space Requirement. The proposed overall open space for the project will be no less than 20% of the total project area. The open space will be controlled by the HOA and will be generally located as shown on the Conceptual Subdivision Layout. Within the open space, there will be play areas, stormwater control devices, wooded areas, and grass.

14. Rights-of-Way Width, Street Design, and Improvements Requirements

Streets shall be designed in accordance with Section 4 of the Town's Standards Specifications and Details with the following exception: <u>Typical Street cross sections shall follow the detail</u> shown in Appendix 3.

The Town may allow the construction of private streets and/or parking areas within future phases of the community as appropriate for the type of use, structure and development created. The Developer shall designate any such private streets and/or parking areas as Common Open Space to be owned and maintained by the HOA, with full easement rights of access, ingress and egress, thus granted to all owners of lots within the development. Roadway improvements (turn lanes) on Laurie Ellis Road or Church Street may be required in conjunction with subdivision street access and would be the responsibility of the Developer.

15. Subdivision Improvements

The Developer will meet the following requirements:

- A. Curbs and Gutters. Concrete curbs and gutters shall be installed on all public streets within the development to meet all requirements of the Town of Winterville.
- B. Electric Utility Lines. All public electric utility lines will be installed in accordance with the Town's policy for electric service. Electric lines will be installed underground in easements or rights-of-way outside of curb lines where practical.
- C. Natural Gas Utilities. All public natural gas utility lines within the development will be installed in accordance with the Town's policy for Natural Gas Service. Natural gas service lines shall be installed underground in easements or rights-of-way outside of curb lines where practical.
- D. Special Exceptions for Design Waivers. If at any time before or during the construction of the required improvements, it is demonstrated to the satisfaction of the Public Works Department that unforeseen conditions make it necessary to modify

the location or design of such required improvements as were approved in the Development Plan, the Public Works Department may authorize such modifications, provided these modifications are within the spirit and intent of the Town Council approval and do not substantially alter the function of any improvements required by the conceptual master plan.

- E. Solid Waste Improvements. All residential lots will utilize roll out carts. No specific solid waste improvements are anticipated.
- F. Street Trees. The developer desires to provide a streetscape that contains street trees along the public street right of ways within a designated 7' planting strip. Street trees measuring 8' in height and 1.5" in caliper will be provided along the public street rights-of-way at a rate of one per 40' while accommodating driveways. These trees shall adhere to the Town's approved list of street trees. The HOA and/or homeowner will be completely responsible for the health and well-being of the trees. Maintenance of these trees will be specified within the HOA Community Regulations.
- G. Storm Drainage. All stormwater infrastructure shall be designed and constructed to meet all requirements of the Town of Winterville.
- H. Erosion Control. All erosion control measures shall be designed and constructed to meet all requirements of the Town of Winterville.

16. Approval Processes

Rezoning & Preliminary Plat Approval and Revision Process shall adhere to the following:

- A. The Developer will submit a PUD & Rezoning Plan which indicates the design and development pattern for the community. The PUD & Rezoning Plan will be reviewed by the Planning Board, and voted on by the Town Council. Once approved, these two documents will constitute the official master plan for the development.
- B. The Planning Director and the Public Works Director shall have the authority to approve minor deviations to the PUD and Rezoning Plan provided said deviations remain consistent with the spirit and intent of the approvals.
- C. Major deviations and changes to the PUD and Rezoning Plan will require City Council approval. Changes resulting in less intensive density, minor open space shifts, or minor road revisions shall not be considered major deviations.
- D. After approval of the PUD & Rezoning plan, The Developer will submit a Preliminary Plat which will indicate the lot layout within the approved development pattern for the community. The Preliminary Plat will be reviewed by the Planning Board, and voted on by the Town Council.

Construction Drawing Approval and Revision Processes:

A. Upon approval of the Preliminary Plat, the developer will engage the town and all applicable review agents for Construction Drawing approvals (including but not limited to all planning, engineering and Town/NCDOT reviews).

- B. Upon receipt of Construction Drawing approvals, the Developer may schedule all preconstruction meetings and then begin construction on the required improvements. The Town and all applicable review agents will issue approval letters acknowledging that all required permits have been issued.
- C. The Planning Director and the Public Works Director shall have the authority to administratively approve all minor deviations to the Construction Drawings provided said deviations remain consistent with the spirit and intent of the approved Rezoning and Preliminary Plat.

Final Plat Approval Process:

- A. Upon completion and approval of the required improvements by the State and/or Public Works Department, the developer will submit a Final Plat to the Town and applicable review agents for approval. The Final Plat will conform to the Town's Subdivision Ordinance and approved Construction Drawings.
- B. Once the Final Plat is approved, it will be recorded in the Pitt County Register of Deeds.

Building Permit & Certificate of Occupancy Issuance:

- A. No building permit will be issued to any owner/builder in the Development until the section in which the lot is located has been final platted and meets all the requirements of the approved construction drawings, including the acceptable construction of the Town's roadways.
- B. No Certificate of Occupancy shall be issued until all the required provisions of the Construction Drawings, and applicable local, state and federal regulations are met, except that, provided all other improvements have been completed or bonded and approved by the Town. All bonded improvements shall be completed as approved by the Public Works Department.

17. Project Phasing and Future Property Annexation:

A project of this size requires phased construction. The entrance location(s) and utilities will determine the direction of phasing for this project and all future phases. The Town and Developer recognize that adjacent properties can be included and annexed within this PUD by Southbrooknc, LLC or related entities. The PUD as shown contains more than the allowable open space per the ordinance. The developer reserves the right to annex future properties with the ability to utilize and apply this open space to those properties. This project and any future annexed properties will altogether have no less than 25% open space.

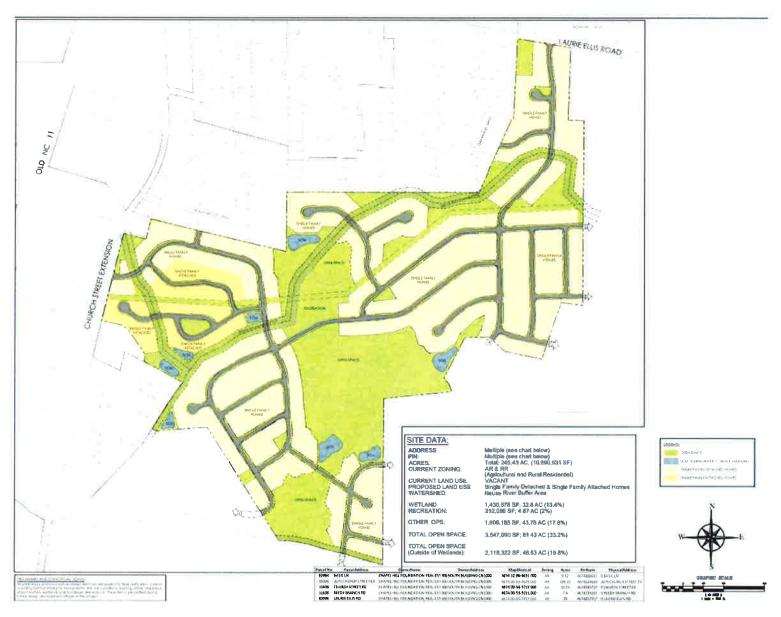
Notes:

Appendix 1 Conceptual Plan

Appendix 2 Dimensional Standards Chart

Appendix 3 Street Cross Sections

Appendix 1 – Conceptual Plan



Appendix 2 - Dimensional Standards Chart

ARTICLE VII. TABLE OF AREA, YARD AND HEIGHT REQUIREMENTS

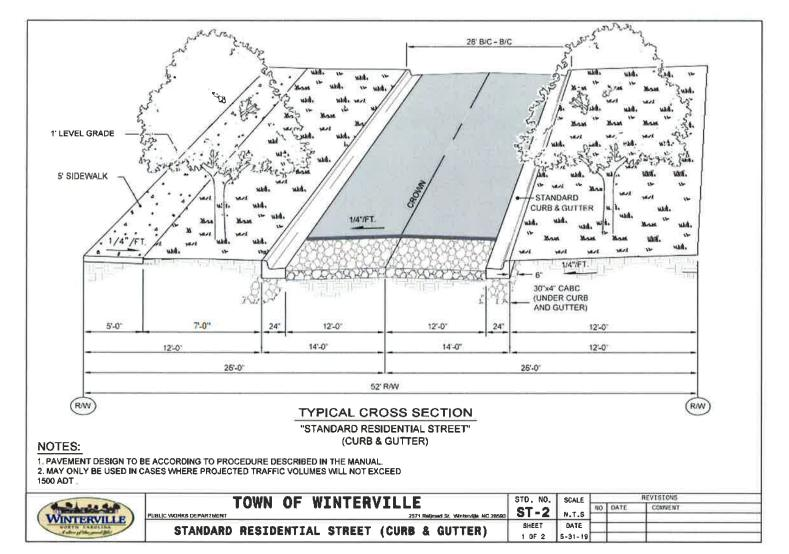
Section 7.1 Dimensional Requirements

Each use shall as a minimum conform to the dimensional requirements of the district in which it is located. In some cases, a specific use may be required to meet the Special Requirements as set forth in Section 6.5.

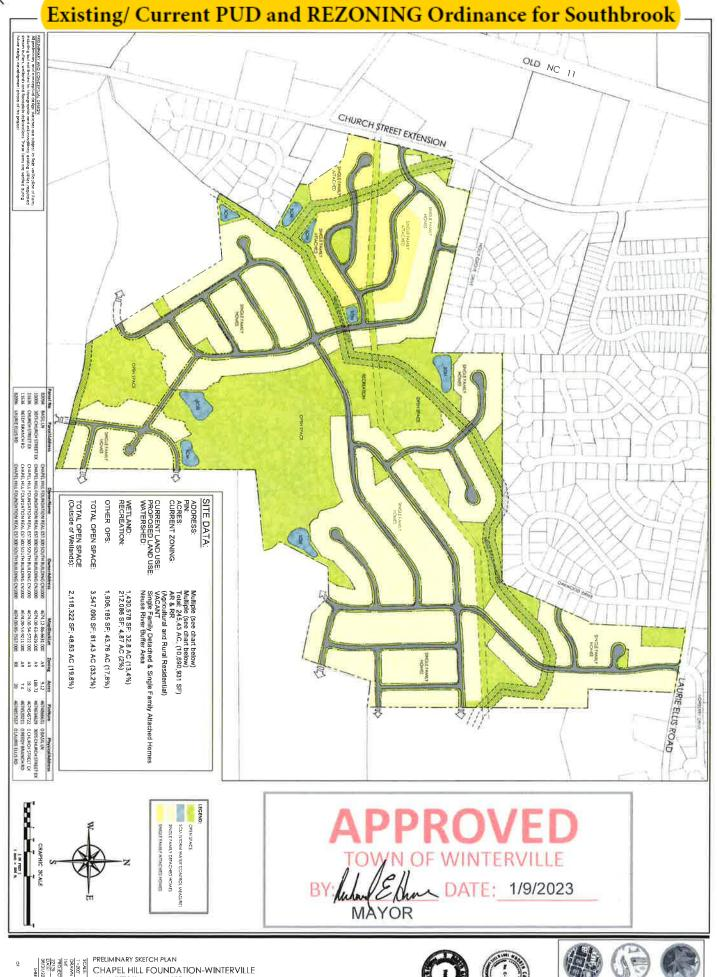
			(See Notes) REQU		IMUM YARD UIREMENTS See Notes)		
	Districts	Lot Area Square Feet	Lot Width (in feet) (1)	Front yard setback (in feet)	Side yard (in feet)	Rear yard (in feet)	Maximum height (in feet)
R-6	Single-family	6,000	50	20	5	20	35
M-R	Single-family attached	2,000	20	20	5	20	35

NOTES:

(1) Lot Width shall be measured at the minimum front yard setback line, provided that lot width for residential lots may be measured at the actual building setback which shall not be less than the minimum and shall not be more than two (2) times the minimum. In addition, frontage on the public street shall conform with Section 3.3 (See definition of lot width).



Appendix 3 - Street Cross Section















Town of Winterville
Plan Unit Development
For

Southbrook

Applicant:

Southbrooknc, LLC

4350 Lassiter at North Hills Ave, Ste 256

Raleigh, NC 27609

Original Approval: 1/9/23 Revision: 9/23/24

47

Project Development Team:

<u>Project Manager – Southbrookne, LLC</u> 4350 Lassiter at North Hills Ave, Ste 256 Raleigh, NC 27609

Contact: Scott Moore scott@thecoleygroup.com





1. Definitions and Construction Terms

Conceptual Plan. The Conceptual Plan is a plan that generally identifies the land use patterns, conceptual design, and density for the development of the Southbrook Property and is attached as Appendix 1. The Conceptual Plan serves as the zoning map for the development, is a condition of this planned density residential rezoning application, and, along with this document, serves to form the Development Plan for the proposed development.

Developer. The Developer of this project is Southbrooknc, LLC and/or assigns.

Development Plan. This rezoning application with the Conceptual Plan constitutes the Development Plan.

Home Owners Association (HOA). The HOA is a non-profit corporation for the purposes, among other things, of owning and managing the privately owned common areas and providing governance of the development as a homeowner's association.

Open Space. "Open space" refers to areas of the development that allow for light, air, wildlife habitat, stormwater control, and scenic and recreation use. Also included are areas designed to enhance the privacy or general appearance of the development. Open space shall be owned and maintained by the HOA.

Planned Unit Development (PUD). This zoning designation is established to allow for design flexibility of development and is intended to encourage efficient use of the land and public services and to promote high quality design that will provide a variety of dwelling types as well as support services and open space for the residents of the development. These regulations are intended to permit integration with adjacent residential uses and to promote compatibility with existing and emerging patterns of development.

Town. "Town" refers to the Town of Winterville.

Zoning Ordinance. The Zoning Ordinance for the Town of Winterville. Any term not defined in this document will be as defined in the Zoning Ordinance.



2. Development Plan

The plan will meet the Town's Zoning Ordinance (latest edition) and all standards and policies (latest edition) except as noted otherwise.

The maximum number of units proposed is 612 residential homes (with a maximum of 154 Single Family Attached Homes) on the 245-acre subject property. The Conceptual Subdivision Layout shows the general layout of the proposed development with anticipated use areas and how they mingle throughout the development, connected by open spaces and sidewalks along public roads. The Development Plan also shows the general area of Stormwater Control Devices and Recreational Areas. As the plan is further developed, the actual locations of the proposed stormwater devices, residential product types and locations may vary to conform to the Construction Plans.

The proposed rezoning request is beneficial to the Town because it provides a greater tax base. By concentrating more homes on a smaller footprint, we are maximizing the protection of trees and environmentally sensitive areas which is useful to the future residents by concentrating excess open space, that would normally be included in each lot, into larger preservation areas within the subdivision. This gives the new home buyer a smaller lot with less maintenance and also provides a larger area for recreation for all to enjoy. This also results in less long-term infrastructure maintenance for the Town for the same tax base revenue.

Assuming the Town Council finds this rezoning application favorable, the Construction Drawings will provide a much higher level of technical data and detail appropriate for review by the Town, NCDOT, and other agencies having jurisdiction.

The guidelines and zoning regulations for the development and the agreed upon conditions are included in the Development Plan. To account for both technological innovations and unforeseen marketplace changes, this Development Plan is intended to incorporate flexibility concerning design and development.

Should the Developer want to make changes to the Development Plan, (Appendix 1 – Zoning Map) the Planning Director can approve specific minor revisions or changes that represent less intensive uses. An example of one such modification is changing the type of residential use that results in a decrease in density. The approval of the Planning Director is an administrative approval only and all other changes to this Development Plan will constitute a rezoning and require City Council approval.



3. Compliance with Town of Winterville's Comprehensive Land Use Plan

The site referenced in this Development Plan is located on both the south side of Laurie Ellis Road and east of Church Street in Winterville. The proposed property contains approximately 245 acres and includes the areas associated with the following Parcel Identification Numbers: 15006, 11636,11638, 82096, 82094.

The site falls under the Town of Winterville's jurisdiction for planning and land use control. According to Town's Comprehensive Land Use Plan from 2019, the site is shown as medium to high on the Residential Land Use Suitability Map as part of the community assessment. Our proposal shall meet the guidelines of the Healthy Neighborhoods and Environment section by "Developing in a way that alleviates impacts to the natural environment including, flood sensitive areas, trees and valuable natural resources". We are also proposing to adhere to the "Connectivity and Mobility section by creating safe connections between neighborhoods, destinations and services. We will utilize existing public street connections with adjacent communities and also provide stub connections to adjacent lands for future connectivity. Our plan shall adhere to the Future Land Use Map as we will provide a "Suburban Residential" community with 2.5 units per acre with smaller lot sizes that will meet standards for open space and amenities.

4. Common Areas

Common Areas may include, but are not limited to, open spaces and shared amenities like butterfly gardens, dog parks, playgrounds, pool, structures, walking trails, etc. Every lot owner will have the right of ingress and egress, use, and enjoyment in and to the Common Areas, subject to the rules and regulations of the HOA, which rights are appurtenant to and pass with title to every lot.

5. Residential Restrictions

The agents and employees of the Developer and the HOA will have the right to enter onto any lots in the development to control certain actions or activities on such lots. These actions include, but are not limited to, the following:

- A. On and off-street parking on common areas and lots,
- B. Erection of signage,
- C. Solicitation by property owners and non-property owners,
- D. Access by non-property owners,
- E. Construction or placement of temporary structures,
- F. Construction of accessory buildings,
- G. Maintenance of lots (both pre- and post-construction), and
- H. Erection of decorative poles for street or non-regulatory signs within public rights of way if Town approval is granted for the same. These are the responsibility of the HOA to install, repair, and replace at no cost to the Town.



More specific guidelines concerning these actions/activities may be adopted by the Developer and/or the HOA. Subsequently, the Developer and/or the HOA will have the right to enforce these actions/activities in accordance with Town rules, regulations, and ordinances.

6. Dimensional Standards

For each subdivided lot, the dimensions of the lot, yard, and setback will be determined by the Developer as stated in Article VII. Table of Area, Yard, Height Requirements; Section 7.1 Dimensional Requirements as shown in Appendix 2.

7. Regulation of Open Space

The regulation of Open Space within the development will be done by the Developer and the HOA. As such, the Developer and/or the HOA may implement policies regarding towing, parking, access, signage, and trespassing within the development.

8. Driveways/Roadway Access and Sidewalks

Concrete will be used to surface all residential driveways. Utility drives, maintenance areas, drives to temporary structures, access drives to public utility services, and other similar drives can use alternative surface options as approved by the Town's Public Works and Fire departments. Sidewalks in the development will be installed at as per the approved street cross sections generally 5' wide and on one side of the street with the exception of cul-desacs.

9. Building & Aesthetics for Single Family Detached Homes

Town ordinances will be met during construction of the development. The HOA will retain authority over the aesthetic aspects of construction such as architectural style elements, appearance, and color through its architectural control mechanisms. All single-family homes will have the following:

- 1. A minimum of 1600 heated square feet for Two-Story Homes and 1500 heated square feet for One-Story Homes.
- 2. Dimensional architectural roof shingle.
- 3. 6" min. roof overhang on all sides.
- 4. All homes will include a 2-car garage.
- 5. The same elevation is not allowed to be built (1) side by side, (2) across the street, or (3) diagonally from one another.
- 6. Garage doors will be decorative and/or contain windows.
- 7. Multiple Single Family Detached Homes and Elevations will be made available by the builder(s).



10. Building & Aesthetics for Single Family Attached Homes

The HOA will retain authority over the aesthetic aspects of construction such as architectural style elements, appearance, and color through its architectural control mechanisms. All single family attached homes will have the following:

- 1. All homes will have a minimum of 1400 heated square feet.
- 2. Dimensional architectural roof shingle.
- 3. 6" min. roof overhang on all sides.
- 4. All homes will have a minimum one-car garage.

11. Signs (Non-Regulatory)

Entrance signage must be on a parcel that is owned by the HOA or within a signage easement on an owner's property.

The Developer and the HOA will control all applications, permitting, erection and maintenance of all non-regulatory signs within the development. The Town shall permit and inspect all signs that relate to all local, state, and federal building codes.

For all signs (including those that are temporary in nature) erected in public rights-of-way or in view of publicly maintained access, the Developer and the HOA will abide by all sign regulations and limitations as set in the Zoning Ordinance.

12. **District Regulations**

The Developer and the HOA will encourage efficient use of the land and public services and promote high quality design that provides a variety of dwelling types along with adequate support services and open space for the residents of the development. The district regulations are intended to allow for innovative development that is integrated with proposed adjacent uses and compatible with existing patterns of development.

13. **Developer and HOA Requirements**

The Developer and the HOA will meet the following requirements:

- A. The Developer and the HOA agree to be responsible for the maintenance and perpetual existence of common areas.
- B. When individual lots that are not a part of an approved and platted subdivision are to be sold, a new subdivision construction and final plat shall be submitted to and approved by the Town and recorded in Pitt County Register of Deeds prior to the sale of lots and granting of any building permit.
- C. The Developer or the HOA must authorize the subdivision or recombination of property prior to the required approval by Town staff.



- D. No building permit for any structure within the development shall be issued until all required improvements are completed or bonded in accordance with the approved construction plans and conditionally accepted by the Public Works Department.
- E. The maximum allowable density shall not exceed 2.5 units per gross acre based on the total acres in the development.
- F. Land additions to the development may be made in increments of any size and will be subject to this Development Plan.
- G. A variety of dwelling unit styles will be proposed for the development and support uses with adherence to the minimum residential lot areas per Article VII. Table of Area, Yard, Height Requirements; Section 7.1 Dimensional Requirements as shown in Appendix 2.
- H. Setback from public rights-of-way: Any building that is erected, reconstructed, or moved shall be setback a minimum of 20 feet (required by code) from the right-of-way line.
- I. Height Requirements. Maximum building height shall not exceed the heights as stated on the Article VII. Table of Area, Yard, Height Requirements; Section 7.1 Dimensional Requirements.
- J. Open Space Requirement. The proposed overall open space for the project will be no less than 20% of the total project area. The open space will be controlled by the HOA and will be generally located as shown on the Conceptual Subdivision Layout. Within the open space, there will be play areas, stormwater control devices, wooded areas, and grass.

14. Rights-of-Way Width, Street Design, and Improvements Requirements

Streets shall be designed in accordance with Section 4 of the Town's Standards Specifications and Details with the following exception: <u>Typical Street cross sections shall follow the detail</u> shown in Appendix 3.

The Town may allow the construction of private streets and/or parking areas within future phases of the community as appropriate for the type of use, structure and development created. The Developer shall designate any such private streets and/or parking areas as Common Open Space to be owned and maintained by the HOA, with full easement rights of access, ingress and egress, thus granted to all owners of lots within the development. Roadway improvements (turn lanes) on Laurie Ellis Road or Church Street may be required in conjunction with subdivision street access and would be the responsibility of the Developer.

15. **Subdivision Improvements**

The Developer will meet the following requirements:

- A. Curbs and Gutters. Concrete curbs and gutters shall be installed on all public streets within the development to meet all requirements of the Town of Winterville.
- B. Electric Utility Lines. All public electric utility lines will be installed in accordance with the Town's policy for electric service. Electric lines will be installed underground in easements or rights-of-way outside of curb lines where practical.
- C. Natural Gas Utilities. All public natural gas utility lines within the development will be installed in accordance with the Town's policy for Natural Gas Service. Natural gas service lines shall be installed underground in easements or rights-of-way outside of curb lines where practical.



- D. Special Exceptions for Design Waivers. If at any time before or during the construction of the required improvements, it is demonstrated to the satisfaction of the Public Works Department that unforeseen conditions make it necessary to modify the location or design of such required improvements as were approved in the Development Plan, the Public Works Department may authorize such modifications, provided these modifications are within the spirit and intent of the Town Council approval and do not substantially alter the function of any improvements required by the conceptual master plan.
- E. Solid Waste Improvements. All residential lots will utilize roll out carts. No specific solid waste improvements are anticipated.
- F. Street Trees. The developer desires to provide a streetscape that contains street trees along the public street right of ways within a designated 7' planting strip. Street trees measuring 8' in height and 1.5" in caliper will be provided along the public street rights-of-way at a rate of one per 40' while accommodating driveways. These trees shall adhere to the Town's approved list of street trees. The HOA and/or homeowner will be completely responsible for the health and well-being of the trees. Maintenance of these trees will be specified within the HOA Community Regulations.
- G. Storm Drainage. All stormwater infrastructure shall be designed and constructed to meet all requirements of the Town of Winterville.
- H. Erosion Control. All erosion control measures shall be designed and constructed to meet all requirements of the Town of Winterville.

16. **Approval Processes**

Rezoning & Preliminary Plat Approval and Revision Process shall adhere to the following:

- A. The Developer will submit a PUD & Rezoning Plan which indicates the design and development pattern for the community. The PUD & Rezoning Plan will be reviewed by the Planning Board, and voted on by the Town Council. Once approved, these two documents will constitute the official master plan for the development.
- B. The Planning Director and the Public Works Director shall have the authority to approve minor deviations to the PUD and Rezoning Plan provided said deviations remain consistent with the spirit and intent of the approvals.
- C. Major deviations and changes to the PUD and Rezoning Plan will require City Council approval. Changes resulting in less intensive density, minor open space shifts, or minor road revisions shall not be considered major deviations.
- D. After approval of the PUD & Rezoning plan, The Developer will submit a Preliminary Plat which will indicate the lot layout within the approved development pattern for the community. The Preliminary Plat will be reviewed by the Planning Board, and voted on by the Town Council.



Construction Drawing Approval and Revision Processes:

- A. Upon approval of the Preliminary Plat, the developer will engage the town and all applicable review agents for Construction Drawing approvals (including but not limited to all planning, engineering and Town/NCDOT reviews).
- B. To allow for design flexibility of development, the following deviations and/or changes can be made at the Construction Drawing Review (without further revision to the Rezoning & PUD or Preliminary Plat):
 - The Developer can establish and/or modify Lot width revisions for all Single Family Detached Lots provided that the lot widths adhere to Appendix 2 - Dimensional Standards Chart and that the overall density will not exceed the 612 Lots (458 Single Family Detached Lots).
- C. Upon receipt of Construction Drawing approvals, the Developer may schedule all preconstruction meetings and then begin construction on the required improvements. The Town and all applicable review agents will issue approval letters acknowledging that all required permits have been issued.
- D. The Planning Director and the Public Works Director shall have the authority to administratively approve all minor deviations to the Construction Drawings provided said deviations remain consistent with the spirit and intent of the approved Rezoning and Preliminary Plat.

Final Plat Approval Process:

- A. Upon completion and approval of the required improvements by the State and/or Public Works Department, the developer will submit a Final Plat to the Town and applicable review agents for approval. The Final Plat will conform to the Town's Subdivision Ordinance and approved Construction Drawings.
- B. Once the Final Plat is approved, it will be recorded in the Pitt County Register of Deeds.

Building Permit & Certificate of Occupancy Issuance:

- A. No building permit will be issued to any owner/builder in the Development until the section in which the lot is located has been final platted and meets all the requirements of the approved construction drawings, including the acceptable construction of the Town's roadways.
- B. No Certificate of Occupancy shall be issued until all the required provisions of the Construction Drawings, and applicable local, state and federal regulations are met, except that, provided all other improvements have been completed or bonded and approved by the Town. All bonded improvements shall be completed as approved by the Public Works Department.



17. Project Phasing and Future Property Annexation:

A project of this size requires phased construction. The entrance location(s) and utilities will determine the direction of phasing for this project and all future phases. The Town and Developer recognize that adjacent properties can be included and annexed within this PUD by Southbrooknc, LLC or related entities. The PUD as shown contains more than the allowable open space per the ordinance. The developer reserves the right to annex future properties with the ability to utilize and apply this open space to those properties. This project and any future annexed properties will altogether have no less than 25% open space.

Notes:

Appendix 1 Zoning Map

Appendix 2 Dimensional Standards Chart

Appendix 3 Street Cross Sections



Appendix 1 – Zoning Map





Appendix 2 - Dimensional Standards Chart

ARTICLE VII. TABLE OF AREA, YARD AND HEIGHT REQUIREMENTS

Section 7.1 Dimensional Requirements

Each use shall as a minimum conform to the dimensional requirements of the district in which it is located. In some cases, a specific use may be required to meet the Special Requirements as set forth in Section 6.5.

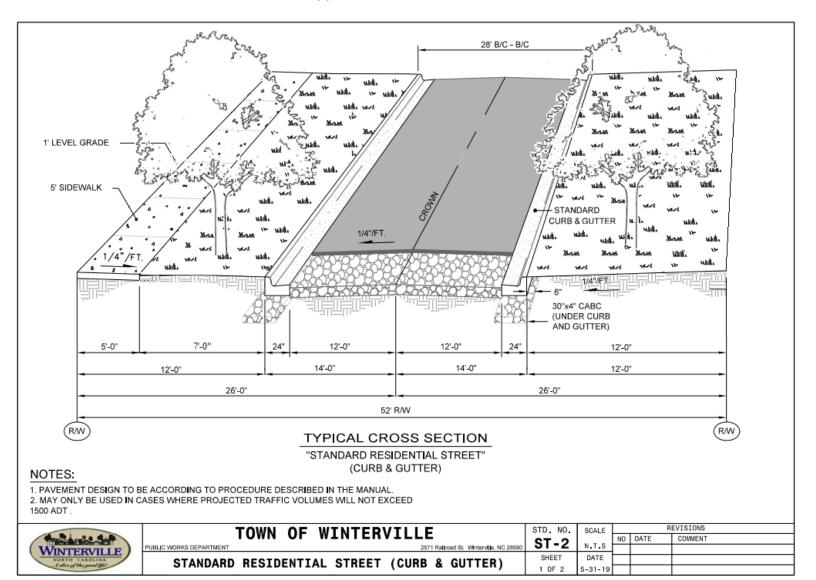
		MINIMUM (See N		REQ	IMUM Y UIREME See Notes	ENTS	
	Districts	Lot Area Square Feet	Lot Width (in feet) (1)	Front yard setback (in feet)	Side yard (in feet)	Rear yard (in feet)	Maximum height (in feet)
R-6	Single-family	6,000	50	20	5	20	35
M-R	Single-family attached	2,000	20	20	5	20	35

NOTES:

(1) Lot Width shall be measured at the minimum front yard setback line, provided that lot width for residential lots may be measured at the actual building setback which shall not be less than the minimum and shall not be more than two (2) times the minimum. In addition, frontage on the public street shall conform with Section 3.3 (See definition of lot width).



Appendix 3 - Street Cross Section





Town of Winterville Planning Department Zoning Staff Report

GENERAL INFORMATION

APPLICANT	Southbrooknc, LLC c/o Scott Moore	
HEARING TYPE	Rezoning Request	
REQUEST	Conditional District – R-6 PUD / MR PUD Amendment	
	*An amendment to an existing Zoning District/ PUD Requirements.	
	* Please note that this is a separate request than was heard at the	
	September 2024 P&Z Meeting. The applicant withdrew that	
	request prior to Town Council's scheduling of the Public Hearing	
	and thus the applicant was able to revise their request and	
	resubmit.	
CONDITIONS	Current conditions may be found within Ordinance No: 23-O-011.	
	This rezoning was approved as a Planned Unit Development –	
	Conditional Zoning District on 1.9.23. This application is requesting	
	to make changes to Ordinance # 23-O-011.	
LOCATION	Church Street Ext. / Laurie Ellis Road	
PARCEL ID NUMBER(S)	15006, 11636, 11638, 82096, 82094	
PUBLIC NOTIFICATION	P&Z Meeting:	
	Adjacent property owners were mailed notification of the rezoning	
	request on October 8, 2024. Notification was posted on site on	
	September 3, 2024 and re-inspected on October 10, 2024. 78	
	property owners were mailed notification.	
TRACT SIZE	245 +/- acres	
TOPOGRAPHY	Flat	
VEGETATION	Agricultural/Wooded	

SITE DATA

EXISTING USE	Agricultural / Vacant/ Wooded
--------------	-------------------------------

ADJACENT PROPERTY	ZONING	ADJACENT LAND USE
N	R-12.5, R-10	Single Family Residential
W	R-10, GB	Agricultural, Commercial
E	AR	Agricultural, Wooded
S	R-15, R-10, AR	Single Family Residential,
		Agricultural



ZONING DISTRICT Proposed Amendments

Amendment Summary	EXISTING	REQUESTED CHANGE
Amendment of Single Family Attached Zoning Location	The current rezoning map shows Single Family Attached Zoned area near the Church Street Extension Entrance.	The applicant is proposing to expand the single family attached zoning area (although the amount of single family attached units will not increase. (**Note- the current Southbrook PUD Development Plan states that a modification in residential type to a more dense product would require a rezoning and require Council Approval.)
MINIMUM HOME SIZE- SINGLE FAMILY DETACHED HOMES	Two-Story: 1,800 heated square feet. One-Story: 1,800 heated square feet.	Two-Story: 1,600 heated square feet. One-Story: 1,500 heated square feet.
MINIMUM HOME SIZE- SINGLE FAMILY ATTACHED HOMES	1,600 heated square feet	1,400 heated square feet
SINGLE FAMILY ATTACHED GARAGE REQUIREMENTS	No Garage Requirements.	All Homes must have at least a one-car garage.
Multiple Single Family Detached homes will be made available by the builder(s).	Staff considers this to be a duplicate statement since the existing ordinance will not allow the same elevations side by side, across the street, or diagonally from each other.	The statement that "Multiple single family detached Homes and elevations will be made available by the builder(s)."
Deviations from Rezoning/PUD Document and Preliminary Plat.	Construction Drawings should greatly resemble the Preliminary Plat that is approved by Town Council. All Preliminary Plats will have some very small changes that do not change the product, such as: * Small size changes in lots. (but not to change the lot count) * Small shifts in infrastructure (but not to change design and layout) *etc.	To allow for design flexibility of development, the following deviations and/or changes can be made at the Construction Drawing Review (without further revision to the Rezoning & PUD or Preliminary Plat): • The Developer can establish and/or modify lot width revisions for all Single Family Detached Lots provided that the



0 0	
Changes other than very small	lot widths adhere to Appendix 2
changes require Council	- Dimensional Standards Chart
Approval.	and that the overall density will
	not exceed the 612 Lots (458
Staff does not view this as a proposed change to our process or the PUD.	Single Family Detached Lots).

SPECIAL INFORMATION

OVERLAY DISTRICT	N/A
ENVIRONMENTAL / SOILS	Potential Wetlands & Other Environmentally
	sensitive sites.
FLOODPLAIN	N/A
STREAMS	Southeast Drainage Lateral SC-35A, Tributary of
	off Swift Creek
OTHER	If >1 acre is disturbed, site must meet Phase 2
	stormwater requirements and provide Soil
	Erosion and Sedimentation Control Permit
SITE PLAN REQUIREMENTS	Subdivision Plan required

^{**}These regulations may not reflect all requirements for all situations. See the Town of Winterville Zoning Ordinance for all applicable regulations for site requirements for this zoning district.

LANDSCAPING & BUFFER REQUIREMENTS

Development must meet requirements of the Zoning Ordinance (Article X-A. Vegetation and Buffering Requirements).

TRANSPORTATION

STREET CLASSIFICATION	Laurie Ellis Road – NCDOT Road & Minor
	Thoroughfare.
	Church Street Ext – NCDOT Road
SITE ACCESS	All access must be designed and constructed to
	meet the Town of Winterville / NCDOT standards.
	The Phase 1 Preliminary Plat showed access from
	Laurie Ellis Road, Church Street Extension,
	Cassena Drive (from Eli's Ridge); and Sparrow Ln.
	(from Mellon Downs).
TRAFFIC COUNTS	Laurie Ellis Rd– 2,800



(per NCDOT Annual Average Daily Traffic Map)	Church Street Ext - 200 (Measured closer to
	Reedy Branch Intersection).
TRIP GENERATION	N/A.
Level Of Service (Transportation Analysis)	Laurie Ellis Road-
Current= 2016 Study; Future= 2045 Projection.	 Current LOS A (Extremely Low A).
	 Future LOS A (Extremely Low A).
* LOS is rated from A-F: A is the best, F the worst.	
	Church Street Extension is not analyzed by the
* Roadway Improvement and street design is	study.
based upon achieving a minimum of LOS D on	
existing facilities and LOS C on new facilities.	
SIDEWALKS	Required.
TRAFFIC IMPACT STUDY (TIS)	TBD if required by NCDOT.
STREET CONNECTIVITY	Development must provide interconnectivity
	within the development and to land on the edge
	of the boundary.
OTHER	N/A

IMPACT ANALYSIS

Town of Winterville Comprehensive Land Use Plan Policies

The Future Land Use Map designates this property as a Suburban Residential character area. The requested **PUD** zoning districts are consistent with this character area as defined by the future land use designation and will be within the density requirements (proposed 2.5 units per acre – Suburban Residential allows 1-3 units per acre.)

Comprehensive Land Use Plans - Recommendations & Implementation

Suburban Residential - General Character:

1. Larger lot, single family detached residential. Generally around 3 dwelling units per acre, with smaller lots occasionally if minimum standards for open space and amenities are exceeded.

(Land Use) Policy 1: Encourage a balanced tax base while managing growth:

Strategy 1.1: Utilize the Future Land Use Map and character areas when considering land use decisions.

• Identified as Suburban Residential Character Area.

Strategy 1.3: Encourage a logical progression of development and extension of utilities and discourage leap-frog development.



 The proposed development is located adjacent to existing subdivisions and would not be considered a leap-frog development.

Policy 5: Maintain and improve neighborhood character:

Strategy 5.2: Encourage open space and amenities in new development.

• The proposed development would provide ample open space and community amenities.

(Economic Development) Policy 3: Reinforce the Town's identity as a family-friendly community.

Strategy 3.1: Support rezonings to residential used in the Suburban Residential areas identified on the Future Land Use Map.

Property identified as Suburban Residential Character Area.

(Infrastructure & Mobility) Policy 2: Coordinate connectivity, street and sidewalk standards.

Strategy 2.2: Require or incentivize the connection of stub streets to adjacent properties to allow for future connection of local or collector streets.

 Per the site development plan, the proposed development will provide seven (7) stub streets for future connection with adjacent properties, in addition to connecting with three (3) existing stub streets in Holly Grove and Melon Downs.

Strategy 2.4: Require sidewalks in new developments.

• The proposed street section will include sidewalks and street trees.

(Parks & Natural Resources) Policy 6: Encourage quality open space.

Conservation subdivision design that includes open space and amenities should be encouraged in Suburban Residential areas.

 The requested PUD design does just that, it will be a Conservation Subdivision Design that will focus on preserving the areas of environmental concern in permanent open space and provide quality open space areas and amenities within the community.



STAFF ANALYSIS AND RECOMMENDATION

Staff Analysis

The 245.43-acre property is currently vacant. The property North of the request is zoned R-12.5 CD and is a single-family residential subdivision consisting of 62 lots (Holly Grove); R-10 CD single-family residential subdivision consisting of 97 lots (Laurie Meadows); R-12.5 single-family residential subdivision consisting of 86 lots (Mellon Downs). West (across Church Street Ext) of the request is zoned R-10 and GB with existing commercial uses. South of the request is zoned R-15 CD, R-10 and AR and consist of a single-family residential subdivision consisting of 82 single-family residential homes/lots(Brookstone). East of the property is zoned AR and is partially wooded/agricultural.

Staff Analysist	REQUESTED CHANGE	Staff Recommendation	Represented On Map
Amendment of Single Family Attached Zoning Location	The applicant is proposing to expand the single family attached zoning area (although the amount of single family attached units will not increase. (**Note- the current Southbrook PUD Development Plan states that a modification in residential type to a more dense product would require a rezoning and require Council Approval.	Staff would support this aspect of an ordinance amendment in order to avoid the crossing/disturbance of environmental features. The existing zoning map (O: 23-O-011), shows a desire to add Multi-Family Zoning District/Single Family Attached in a location that would require the crossing of a creek/stream and would require the disturbance of a Neuse River Riparian Buffer. The applicant has determined that they have enough usable land to shift this Single Family Attached into an area in which they can avoid environmental disturbances. The existing 154 Single Family Attached maximum will remain for this project. (The added Multi-family	Represented on attached map with yellow highlighter.



	0 0	7	1
		Zoning proposal is shown within the	
		Middlecrest Drive area	
		of the map).	
	Two-Story: 1,600 heated	Staff will defer to P&Z	
MINIMUM HOME	square feet	and Town Council to	
SIZE- SINGLE FAMILY	One-Story: 1,500 heated	determine the proposed	
DETACHED HOMES	square feet	amendments	
		consistently and	
		reasonableness.	
MINIMUM HOME	1,400 heated square feet	Staff will defer to P&Z	
SIZE- SINGLE FAMILY	1,400 Heated square feet	and Town Council to	
ATTACHED HOMES		determine the proposed	
		amendments	
		consistently and	
		reasonableness.	
	All Cingle Family	Staff will defer to P&Z	
SINGLE FAMILY	All Single-Family Attached Homes will	and Town Council to	
ATTACHED GARAGE	have at least one one-car	determine the proposed	
CHANGE	garage.	amendments	
	886.	consistently and	
		reasonableness.	
AALU TIDI E CINICI E	The state of the t	Claff days and assess	
MULTIPLE SINGLE FAMILY HOMES WILL	The statement that	Staff does not see an issue with the addition	
BE MADE AVALIABLE	"Multiple single family detached Homes and	of this statement.	
DE WIADE AVALIABLE	elevations will be made	or this statement.	
	available by the		
	builder(s)."	However, Staff will	
		defer to P&Z and Town	
	(**Note- the existing	Council to determine	
	PUD Document states	the proposed	
	that The same elevation	amendments	
	is not allowed to be built side by side, across the	consistently and reasonableness.	
	street or diagonally from	ו במטטוומטובוופטט.	
	one another. Thus we		
	consider this a duplicate		
	comment).		
Deviations from	To allow for design	Staff does not have a	



Rezoning/PUD Document and Preliminary Plat.

flexibility of development, the following deviations and/or changes can be made at the Construction Drawing Review (without further revision to the Rezoning & PUD or Preliminary Plat):

• The Developer can establish and/or modify lot width revisions for all Single Family Detached Lots provided that the lot widths adhere to Appendix 2 - Dimensional Standards Chart and that the overall density will not exceed the 612 Lots (458 Single Family Detached Lots).

concern with this added statement- extremely small changes in lot lines and infrastructure is expected between the Preliminary Plat Design and Construction Drawing Designs.

Staff has informed the applicant that the statement does not change the procedures of the town in any way, in regard to subdivision review, and thus this subdivision shall be treated as any other subdivision.

Though Southbrook has a PUD Zoning, the nature of the development moving forward is similar to other subdivision in Winterville and must meet the processes and procedures of the Town and the State.

Additional Note:

 Any changes to the Construction
 Drawings or Final Plat must go back before
 P&Z and Town
 Council Review for approval. The relocation, removal, or redesign of any lots, roads, infrastructure, etc, shall be reviewed by the P&Z Board and



		Town Council.			

Heated SF of Homes in existing subdivisions that will have direct interconnectivity with Southbrook:

* To provide a heated square foot reference for P&Z and Town Council, the following subdivisions will have direct interconnectivity with Southbrook.

Subdivision	Relationship	Minimum	Average Size	Zoning
Suburision	neidionsp	Home Size	of all	District
		(Heated SF)	existing	Square
		(1100100 01)	homes	Footage of
			(Heated SF)	home
			(Requirements
Holly Grove.	Adjoining/Adjacent/Connected	1821sf	2,370sf. (Avg	R-12.5 CD-
(On Church Street	Via Cassena Dr; Existing homes	heated	of all 61	Minimum of
Ext).	will be back to back to		homes in the	1,800sf
	proposed Single Family		subdivision;	heated
	Detached in Southbrook; on		heated sf.)	homes.
	the same street.			
Mellon Downs.	Adjoining/ Adjacent/	1,490sf	2,082sf (Avg	R12.5 Not a
(On Laurie Ellis	Connected via Sparrow Ln.	heated	of all 84	conditional
Road)	Proposed Single Family	square	homes in the	district and
	Detached homes will be built	foot.	subdivision;	doesn't have
	directly behind existing homes		heated sf.)	a minimum
	on the same street.			requirement.
Brookstone (On	Neighboring and will connect to	2032 sf	2,511sf (Avg	Phase 1: R-15
Church Street Ext).	the second phase of	heated	of all 32	CD. Minimum
	Brookstone once developed.		existing	of 2,000sf.
	Phase 1 has been built; the		homes in the	
	next phase is under		subdivision;	Phase 2 does
	Construction Drawing Review).		heated sf.)	not have a
	We do not know the size of the			minimum
	homes that will be in the			home size as
	second phase.			a condition.

***Pitt County Online Parcel System (OPIS) was used to determine the Square footage of each home- except 416 Holly Grove Drive which shows conflicting Square Footage Calculations per out Building Inspection and the MLS Listing. Opis shows 1792 heated square footage while other town documents show the home was built with 1821 sf of heated space.



Staff Recommendation:

Staff Recommends that Town Council consider the proposed changes for its reasonableness and consistency in relation to existing and future residents, Town Documents, the Comprehensive Land Use Plan, Zoning Ordinance, surrounding properties/zones, and other details provided within the Staff Report. Staff also recommends that Town Council Consider the Planning and Zoning Board's Vote and any public comments that may be held at the Public Hearing.

The Planning and Zoning Board Unanimously Recommended Approval at their October 21, 2024 meeting.





Southbrook PUD Rezoning Town Council Public Hearing-Rezoning Mailed on 11/18/24

STATE OF NORTH CAROLINA PITT COUNTY

I, Stephen Penn, Director of Planning and Economic Development of the Town of Winterville, North Carolina, do hereby certify that copies of the attached notice and map were mailed, this day by first class mail, postage prepaid, to the owner of the parcel under consideration and to the owners, as shown on the Pitt County Tax Records, of all abutting parcels. A list of these property owners is also attached hereto.

WITNESS my hand this the 19th day of November, 2024.

Director of Planning & Economic Development

Notary Public

STATE OF NORTH CAROLINA PITT COUNTY

I, Donald A. Harvey, a Notary Public, do hereby certify that Stephen Penn, Economic Development Planner, personally appeared before me this day and acknowledged the due execution of the foregoing certification, for the purposes therein expressed.

WITNESS my hand this the 19th day of November, 2024.

My Commission Expires June 8, 2025



2571 Railroad Street PO Box 1459 Winterville, NC 28590

Phone (252)756-2221 Fax (252)756-3109 www.wintervillenc.com

Town Council Annexation and Rezoning Request Public Hearing Notice

NOTICE IS HEREBY GIVEN that the Winterville Town Council will meet on **Monday December 9**, **2024** at 6:00 pm in the Town Hall Assembly Room at 2571 Railroad Street, for consideration of the following request(s) and to hold public hearings on the following <u>Rezoning Request and Annexation Request. The request involves land, most commonly referred to as the <u>Southbrook Subdivision or the Chapel Hill Foundation Real Estate Holding Inc. land, and lies adjacent to Laurie Ellis Road and Church Street Extention. Details below:</u></u>

- Rezoning Request: The Town of Winterville has received a rezoning application to amend the existing Planned Unit Developing (PUD) Ordinance/ Zoning requirements of parcel numbers 82094; 82096; 15006; 11636 and 11638- located on Laurie Ellis Road and Church Street Extension. The 245.43 acre site is currently zoned R-6 CD and MR CD- PUD Conditional District. The conditions of the existing zoning district are laid out in Ordinance 23-O-011 and can be obtained by contacting the Winterville Planning Department. The rezoning proposal is requesting the following changes to their existing R-6 CD and MR CD- PUD Conditional District:
 - Replacing the existing single-family <u>detached</u> minimum square footage requirement:
 - From the existing 1,800 heated square feet minimum for all single-family detached homes,
 - To 1,600 heated sf minimum for two story single-family detached homes, and;
 - To 1,500 heated sf minimum for one story single-family detached homes.
 - Replacing the existing single-family <u>attached</u> minimum square footage requirement:
 - From the existing 1,600 heated square feet minimum for single-family attached units,
 - To 1,400 heated square feet minimum for single-family attached units.
 - Adding a requirement: that requires each single-family <u>attached</u> home to have at least one, one-car garage.
 - Modifying the <u>location</u> of the <u>Single-Family attached</u> homes/ Multi-Family Residential (M-R) Zoning District. This request involves the expansion of the Multi-Family Residential Zonining District area, however it would not permit more Single-

Family <u>Attached</u> units within the Subdivision. A maximum of 154 Single-family <u>attached</u> units will remain.

- Adding a statement/requirement: that there shall be Multiple Single-Family <u>detached</u> Homes available within the subdivision.
- Adding a "Design/Deviation Flexibility" Statement: Southbrook is requesting Town Staff to be granted the authority to approve lot width modifications for all single-family detached lots during Construction Drawings review, without further revisions to the zoning districts, PUD Development Plan or Preliminary Plat. Provided, they meet the minimum lot widths as detailed within Southbrook Planned Unit Development (PUD) Plan. And, that the overall density will not exceed the 612 lots (458 Single Family Detached Lots).
- ** All other aspects of the existing zoning district/PUD are to remain the same.

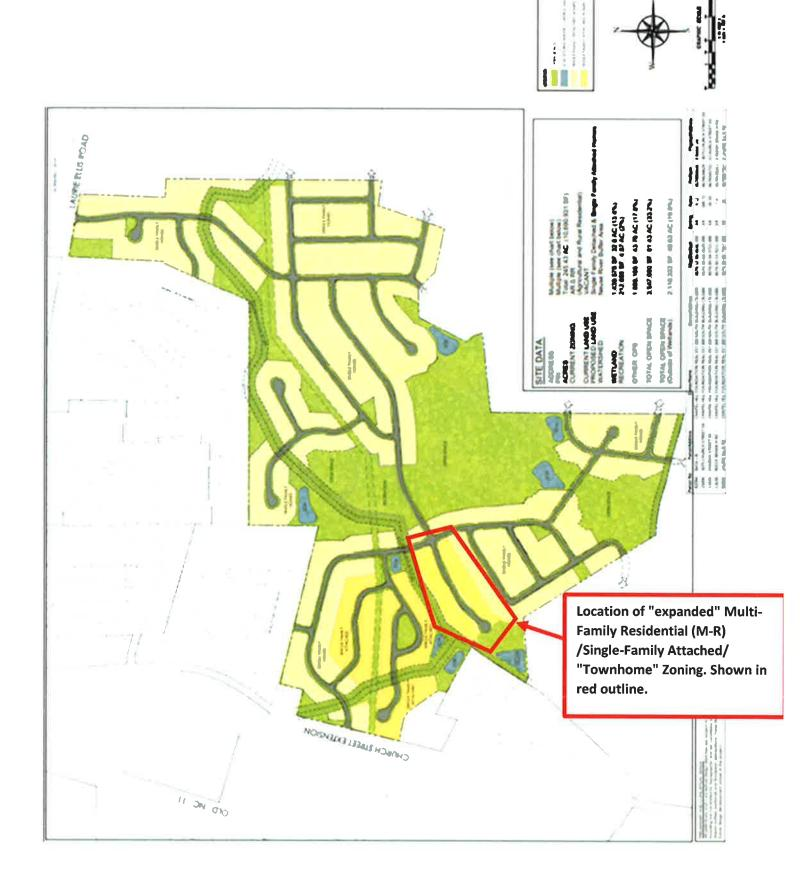
Annexation Request: The Town of Winterville has received an annexation petition for parcel numbers 82094; 82096; 15006; 11636 and 11638- located on Laurie Ellis Road and Church Street Extension. This site is commonly referred to as the Southbrook Subdivision. The 246.177 acre site incluses the parcel numbers, provided above, and a small portion of Laurie Ellis Road Right of Way. The annexation map is included.

Copies of the Zoning Ordinance and Map are on file at the Planning Department Office in the Town Hall and are available for public inspection by contacting stephen.penn@wintervillenc.com or the Winterville Planning Department at (252) 756-2221 or at wintervillenc.com.

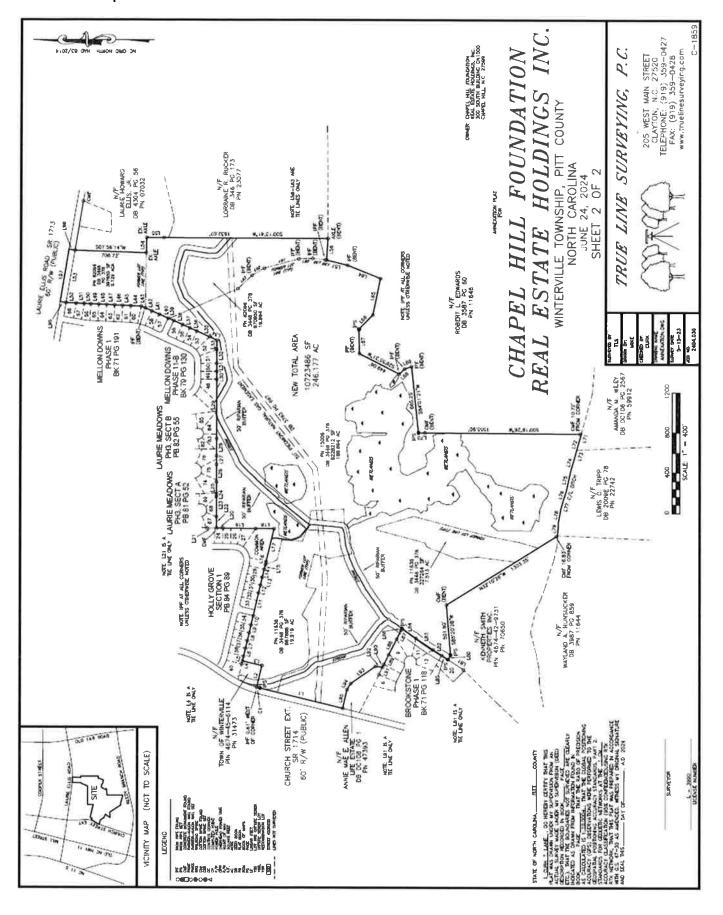
Winterville Citizens are encouraged to attend the meeting and are welcome to speak for or against the proposal at the meeting. Citizens may also view the hearing on the Winterville website at www.wintervillenc.com/videos. If for any reason you have difficulty accessing the Town's video page, please go to the Town's YouTube channel at: www.youtube.com/channel/UChejtVcuiD9O3 zzTrrBj4g.

The public may submit written comments to the Town Clerk's office, 2571 Railroad Street, Winterville, NC 28590, or via email to don.harvey@wintervillenc.com. Please include your name and address.

Rezoning Map:



Annexation Map:



Site Aerial:



CHAPEL HILL FOUNDATION REAL ESTATE HOLDINGS INC 300 SOUTH BUILDING CN1000 CHAPEL HILL, NC 27599

> DEBORAH LUNDIN MATTHEW LUNDIN 2919 OAKWOOD DR WINTERVILLE, NC 28590

KENNETH SMITH PROPERTIES INC 1588 NC 102 E AYDEN, NC 28513

TARRUS CARR
TOMEKA CARR
3004 CASSENA DR
WINTERVILLE, NC 28590

HUEY SWINDELL JOANN SWINDELL 2899 OAKWOOD DR WINTERVILLE, NC 28590

JAMES ROACH TERESA ROACH 2851 OAKWOOD DR WINTERVILLE, NC 28590

NICHOLS EUGENE JOHN JR NICHOLS MARY 2971 CALLA LILLY LN WINTERVILLE, NC 28590

CHRISTOPHER TAGGART
OLIVIA TAGGART
336 HOLLY GROVE DR
WINTERVILLE, NC 28590

LAUREN WICKS
JOSHUA PATE
376 HOLLY GROVE DR
WINTERVILLE, NC 28590

MELLON DOWNS HOMEOWNERS
ASSOCIATION INC
1302 E FIRETOWER RD
GREENVILLE, NC 27858

ANITRA ADAMS DOMANICK SMITH 370 HOLLY GROVE DR WINTERVILLE, NC 28590

SCOTT GRABOSKI MYRA GRABOSKI 404 HOLLY GROVE DR WINTERVILLE, NC 28590

ROBERT EDWARDS 417 AVALON RD WINSTON SALEM, NC 27104

WHITE CHARLES VERNON 3024 CHURCH STREET EX WINTERVILLE, NC 28590

THOMAS HEATH
KAYLA HEATH
400 HOLLY GROVE DR
WINTERVILLE, NC 28590

RILEY DAVIS KAYLA DAVIS 3100 STREAMSIDE LN WINTERVILLE, NC 28590

BROOKFIELD HOMEOWNERS
ASSOCIATION OF WINTERVILLE INC
2625 CHARLES BLVD
GREENVILLE, NC 27834

JASMINE GUISADO 2831 OAKWOOD DR WINTERVILLE, NC 28590

SHANNON DANIELS
PAULA TYRE
2807 OAKWOOD DR
WINTERVILLE, NC 28590

ERICA MCDONALD
TIMOTHY MCDONALD
2909 VERBENA WY
WINTERVILLE, NC 28590

BRIAN WATERWALL 3001 FOX GLOVE DR WINTERVILLE, NC 28590

WLH DEVELOPMENT LLC 237 CHURCHILL DR GREENVILLE, NC 27858

NATHAN ROSILLO CAITLIN ROSILLO 2865 OAKWOOD DR WINTERVILLE, NC 28590

ARTIS YVONNE LEWIS 2861 OAKWOOD DR WINTERVILLE, NC 28590

HANE ABULEBDEH 619 N. BERKELEY BLVD GOLDSBORO, NC 27534

MUKHTAR ALI ETIDAL ALBANNA 2927 OAKWOOD DR WINTERVILLE, NC 28590

BRANDON KYLE
MELANIE KYLE
2887 OAKWOOD DR
WINTERVILLE, NC 28590

CORTNEY JAHRSDOFER 2915 OAKWOOD DR WINTERVILLE, NC 28590

KENNETH WILSON
JULIE WILSON
3106 STREAMSIDE LN
WINTERVILLE, NC 28590

NATHANIEL BRYAN 2905 VERBENA WY WINTERVILLE, NC 28590 HOLLY GROVE HOMEOWNERS
ASSOCIATION INC
106 REGENCY BLVD
GREENVILLE, NC 27834

LEAHY IRENE ROMA 416 HOLLY GROVE DR WINTERVILLE, NC 28590

ANNIE ALLEN MAE E LIFE ESTATE ALLEN JEFFERY HUDSON REMAINDER ETAL

3107 CHURCH STREET EXT WINTERVILLE, NC 28590

ORVILLE FLEMMINGS
GLENDA FLEMMINGS
420 HOLLY GROVE DR
WINTERVILLE, NC 28590

SONJA VERDIN MARK VERDIN 318 HOLLY GROVE DR WINTERVILLE, NC 28590

JAVON BRUMSEY DARNESHA BRUMSEY 2873 OAKWOOD DR WINTERVILLE, NC 28590

WAYLAND HUNSUCKER
BRIDGERS SUE ELLEN TRUSTEE
PO BOX 1896
WINTERVILLE, NC 28590

ROMAN PAWLAK
JIN KANG
3105 STREAMSIDE LN
WINTERVILLE, NC 28590

HAYDEN MORRIS
TERESA MORRIS
2904 VERBENA WY
WINTERVILLE, NC 28590

KEITH RICHARDS
NICHOLE RICHARDS
2943 OAKWOOD DR
WINTERVILLE, NC 28590

YULIYA GORBACHOVA DOYLE MANESS 3112 STREAMSIDE LN WINTERVILLE, NC 28590

TOWN OF WINTERVILLE PO BOX 1459 WINTERVILLE, NC 28590

QUENICIA NOBLES 2909 OAKWOOD DR WINTERVILLE, NC 28590

MONICA RICKS 2827 OAKWOOD DR WINTERVILLE, NC 28590

DAVID SOPRANO
MARLENE SOPRANO
505 NORBERRY DR
WINTERVILLE, NC 28590

RANDY GARRIS BRENDA GARRIS 2931 OAKWOOD DR WINTERVILLE, NC 28590

NGUYEN JANET REMAINDER BROCK ROBERT D LIFE ESTATE ETAL 2857 OAKWOOD DR WINTERVILLE, NC 28590

TYNCH ALLEN WAYNE JR 330 HOLLY GROVE DR WINTERVILLE, NC 28590

RUSSELL CLIFTON
RANDI CLIFTON
2969 CALLA LILLY LN
WINTERVILLE, NC 28590

JERRY MATKINS
BARKSDALE MATKINS
1540 MANNING RD
JAMESVILLE, NC 27846

RICHARD GINN MARLA HADDOCK 2839 OAKWOOD DR WINTERVILLE, NC 28590

MARK MATURO
MARGARET TOMAINO
2813 OAKWOOD DR
WINTERVILLE, NC 28590

ELLIS LAURIE HOWARD JR TRUSTEE LAURIE HOWARD ELLIS JR TRUST 1036 MADISON AVE SAN DIEGO, CA 92116

> JOE TRIPP JOE TRIPP 4809 BOAT LANDING DRIVE ST AUGISTINE, FL 32092

ANDREW GLINIAK RACHEAL GLINIAK 2968 CALLA LILLY LN WINTERVILLE, NC 28590

JOSEPH WELLS KAITLYN WELLS 324 HOLLY GROVE DR WINTERVILLE, NC 28590

MARTY BAKER
HEATHER BAKER
364 HOLLY GROVE DR
WINTERVILLE, NC 28590

LORRAINE RUCKER 4433 NORRIS STORE RD AYDEN, NC 28513

AFTOAZ LLC 331 WEST MEATH DR WINTERVILLE, NC 28590

AMANDA WILEY 6207 REEDY BRANCH RD WINTERVILLE, NC 28590 COTTEN MCLOYD FOUNTERLOY BELL COTTEN GLENDA DIANNE 312 HOLLY GROVE DR WINTERVILLE, NC 28590

> CAROL GATES 2845 OAKWOOD DR WINTERVILLE, NC 28590

> SARAH HARRIS 382 HOLLY GROVE DR WINTERVILLE, NC 28590

ROBYN VICTORIA BOND 9099 MAIL SERVICE CENTER ACP 143 NC CENTRALIZED MAILING NC 276

> LAMONT DANIELS 526 NORBERRY DR WINTERVILLE, NC 28590

> LAUREN JONES
> CHRISTOPHER JONES
> 386 HOLLY GROVE DR
> WINTERVILLE, NC 28590

JAMI MOSS
JAMES BEST
3124 STREAMSIDE LN
WINTERVILLE, NC 28590

PATRICIA MERIZIO 200 PRANCER DR BEAUFORT, NC 28516

SCARLETT WALSTON WILLIAM LOWERY III 3101 STREAMSIDE LN WINTERVILLE, NC 28590

PITT COUNTY SHRINE CLUB HOLDING
CORPORATION
PO BOX 1845
WINTERVILLE, NC 28590

HARLAND ZENO II TAMMY ZENO 522 NORBERRY DR WINTERVILLE, NC 28590

ERICA WELLS
MARKUS WELLS
408 HOLLY GROVE DR
WINTERVILLE, NC 28590

RODNEY MCNEIL GERALD MCNEIL 2908 VERBENA WY WINTERVILLE, NC 28590 ODIS JOYNER
LOTTIE JOYNER
3118 STREAMSIDE LN
WINTERVILLE, NC 28590

JEAN MAXIME
BEATRICE MAXIME
351 WINDING MEADOWS LN
WINTERVILLE, NC 28590

CHERYL GILL 2893 OAKWOOD DR WINTERVILLE, NC 28590

MAURICE SMITH SR NORKINA SMITH 2819 OAKWOOD DR WINTERVILLE, NC 28590

TEMIAS GAVIN
JALYSA GAVIS
2905 OAKWOOD DR
WINTERVILLE, NC 28590

RACHEL P ELISE PROPERTY LLC 343 WINDING MEADOWS LANE WINTERVILLE, NC 28590



Town of Winterville Rezoning Request Statement of Consistency & Reasonableness

Southbrook R-6 CD & MR CD (PUD) October 21, 2024- Planning and Zoning Board Meeting

Consistency:

The proposed rezoning request **is consistent with the Town of Winterville's Comprehensive Land Use Plan** as parcels 82094, 82096, 15006, 11638, and 11636 are designated as "Suburban Residential" on the Future Land Use Map.

*The Town of Winterville governing boards must approve written statements documenting their consideration of the plans when making rezoning and zoning text amendment decisions, although they do not have to take actions that are consistent with the plan.

Decision: In review of the Winterville Comprehensive Land Use Plan, the Southbrook PUD Rezoning Amendment was found to be consistant with the Town of Winterville Comprehensive Plan on October 21, 2024. (Unanimous Decision (7-0)).

Chairman Signature: Chairman Signature:

Reasonableness:

The rezoning request **is** reasonable and in the public interest, in that it allows for land uses that are harmonious with surrounding land uses and land uses in close proximity:

- The Town of Winterville governing boards must adopt a statement of reasonableness for each rezoning. These factors are suggested and not mandated, as not all factors will be relevant to all zoning decisions. The following list of factors should be considered in a reasonableness analysis. **The Town of Winterville is considering:**
 - i. The size, physical conditions, and other attributes of the area proposed to be rezoned;

Applicable? Y/N	If applicable, is the proposal reasonable:
	Decision

ii. The benefits and detriments to the landowners, the neighbors, and the surrounding community;

Applicable? Y/N	If applicable, is the proposal reasonable:
	Decision

iii.	-	ween the current, actual, and permissible and the development that would be perm	*
	Applicable? Y/N	If applicable, is the proposal reasonable:	
		Decision	
iv.	Why the action takes	n is in the public interest; and	
	Applicable? Y/N	If applicable, is the proposal reasonable:	
		Decision	
v.	Any changed conditi	ions warranting the amendment	
	Applicable? Y/N	If applicable, is the proposal reasonable:	
		Decision	
reasonable a with surrour	nd in the public inte nding land uses and l	D Rezoning Amendment, the rezoning rest, in that it allows for land uses that and uses in close proximity as found of Zonign Board. (Unanimous Decision Chairman Signature:	t are harmonious on October 21, 2024
Vote to Approve	or Deny Rezoning	g:	
Planning and Zoning 245.43 acres of prope Extension and Laurie	Board recommends a erty (Parcel #'s 82094, Ellis Road from Ordick CD (PUD) as as an a	posal's, Consistency and Reasonableness, pproval of the rezoning request by Sout 82096, 15006, 11638, and 11636) adjactinance 23-O-011 (R-6 CD & M-R CD (lattachement to this document at the Octosion (7-0)).	hbrookNC, LLC, to rezone ent to Church Street PUD), to an amended version

Chair, Town of Winterville Planning and Zoning Board

82

Date

Appendix/Other Considerations Specific to this Particular Rezoning:

**This Southbrook rezoning is proposed as a Planned Unit Development (PUD) and Conditional District Rezoning. PUD's and Conditional Districts contain additional considerations for their review:

- **PUD:** Application for PUD shall be approved only if the following findings area made:
 - a. That application of planned unit development requirements to the property will produce a development of equal or higher quality than otherwise required by the strict application of district regulations that would otherwise govern;
 - b. That application of planned unit development requirements to the property will encourage innovative arrangement of buildings and open spaces to provide efficient, attractive, flexible, and environmentally sensitive design;
 - c. The application of planned unit development requirements to the property will produce a development functioning as a cohesive, unified project; and
 - d. That application of planned unit development requirements to the property will not substantially injure or damage the use, value, and enjoyment of surrounding property nor hinder or prevent the development of surrounding property in accordance with the adopted plans and policies of the Town.
- **Conditional Districts:** In approving a Conditional District, the Town Council shall make the following affirmative findings:
 - 1. That the Use(s) requested is among those listed as an eligible Use in the corresponding General Zoning District.
 - 2. That the Use Limitations and Conditions as proposed and/or imposed for the Conditional District meet or exceed and/or are at least as restrictive as the minimum standards for the corresponding General Zoning District.
 - 3. That the Use Limitations and Conditions as proposed and/or imposed for the requested Conditional District can reasonably be implemented and enforced for the subject property.
 - 4. That when implemented the proposed and/or imposed use limitations and conditions will mitigate specific land development issues that would likely result if the subject property were zoned to accommodate all those uses and the minimum standards of the corresponding General Zoning District.
 - 5. That the applicant has agreed to the use limitations and conditions as proposed and/or imposed for the requested Conditional District.

Document Links:

- Zoning Ordinance: https://www.wintervillenc.com/Data/Sites/1/media/departments/planning/21-o-112_zoning_ordinance_amend-7.1_executed.pdf
 - Zoning Districts and Table of Uses: Article V.
 - Rezoning Amendment Procedures: Article XIII.
- Land Use Plan: https://www.wintervillenc.com/Data/Sites/1/media/departments/planning/winterville-land-use-plan-adopted-10-14-2019-reduced.pdf
 - Future Land Use Map & Character areas: Section 4; beginning on page 43.
- Plan Consistency & Reasonableness Guidance: https://www.sog.unc.edu/sites/www.sog.unc.edu/files/6%20_ConsistencyStatements_160DGuidanceDoc%2

 OMar%202021.pdf



Town of Winterville

Plan Unit Development

For

Southbrook

Applicant:

Southbrooknc, LLC

4350 Lassiter at North Hills Ave, Ste 256

Raleigh, NC 27609

Original Approval: 1/9/23 Revision: 9/23/24

Project Development Team:

<u>Project Manager – Southbrookne, LLC</u> 4350 Lassiter at North Hills Ave, Ste 256 Raleigh, NC 27609

Contact: Scott Moore scott@thecoleygroup.com





1. Definitions and Construction Terms

Conceptual Plan. The Conceptual Plan is a plan that generally identifies the land use patterns, conceptual design, and density for the development of the Southbrook Property and is attached as Appendix 1. The Conceptual Plan serves as the zoning map for the development, is a condition of this planned density residential rezoning application, and, along with this document, serves to form the Development Plan for the proposed development.

Developer. The Developer of this project is Southbrooknc, LLC and/or assigns.

Development Plan. This rezoning application with the Conceptual Plan constitutes the Development Plan.

Home Owners Association (HOA). The HOA is a non-profit corporation for the purposes, among other things, of owning and managing the privately owned common areas and providing governance of the development as a homeowner's association.

Open Space. "Open space" refers to areas of the development that allow for light, air, wildlife habitat, stormwater control, and scenic and recreation use. Also included are areas designed to enhance the privacy or general appearance of the development. Open space shall be owned and maintained by the HOA.

Planned Unit Development (PUD). This zoning designation is established to allow for design flexibility of development and is intended to encourage efficient use of the land and public services and to promote high quality design that will provide a variety of dwelling types as well as support services and open space for the residents of the development. These regulations are intended to permit integration with adjacent residential uses and to promote compatibility with existing and emerging patterns of development.

Town. "Town" refers to the Town of Winterville.

Zoning Ordinance. The Zoning Ordinance for the Town of Winterville. Any term not defined in this document will be as defined in the Zoning Ordinance.



2. Development Plan

The plan will meet the Town's Zoning Ordinance (latest edition) and all standards and policies (latest edition) except as noted otherwise.

The maximum number of units proposed is 612 residential homes (with a maximum of 154 Single Family Attached Homes) on the 245-acre subject property. The Conceptual Subdivision Layout shows the general layout of the proposed development with anticipated use areas and how they mingle throughout the development, connected by open spaces and sidewalks along public roads. The Development Plan also shows the general area of Stormwater Control Devices and Recreational Areas. As the plan is further developed, the actual locations of the proposed stormwater devices, residential product types and locations may vary to conform to the Construction Plans.

The proposed rezoning request is beneficial to the Town because it provides a greater tax base. By concentrating more homes on a smaller footprint, we are maximizing the protection of trees and environmentally sensitive areas which is useful to the future residents by concentrating excess open space, that would normally be included in each lot, into larger preservation areas within the subdivision. This gives the new home buyer a smaller lot with less maintenance and also provides a larger area for recreation for all to enjoy. This also results in less long-term infrastructure maintenance for the Town for the same tax base revenue.

Assuming the Town Council finds this rezoning application favorable, the Construction Drawings will provide a much higher level of technical data and detail appropriate for review by the Town, NCDOT, and other agencies having jurisdiction.

The guidelines and zoning regulations for the development and the agreed upon conditions are included in the Development Plan. To account for both technological innovations and unforeseen marketplace changes, this Development Plan is intended to incorporate flexibility concerning design and development.

Should the Developer want to make changes to the Development Plan, (Appendix 1 – Zoning Map) the Planning Director can approve specific minor revisions or changes that represent less intensive uses. An example of one such modification is changing the type of residential use that results in a decrease in density. The approval of the Planning Director is an administrative approval only and all other changes to this Development Plan will constitute a rezoning and require City Council approval.



3. Compliance with Town of Winterville's Comprehensive Land Use Plan

The site referenced in this Development Plan is located on both the south side of Laurie Ellis Road and east of Church Street in Winterville. The proposed property contains approximately 245 acres and includes the areas associated with the following Parcel Identification Numbers: 15006, 11636,11638, 82096, 82094.

The site falls under the Town of Winterville's jurisdiction for planning and land use control. According to Town's Comprehensive Land Use Plan from 2019, the site is shown as medium to high on the Residential Land Use Suitability Map as part of the community assessment. Our proposal shall meet the guidelines of the Healthy Neighborhoods and Environment section by "Developing in a way that alleviates impacts to the natural environment including, flood sensitive areas, trees and valuable natural resources". We are also proposing to adhere to the "Connectivity and Mobility section by creating safe connections between neighborhoods, destinations and services. We will utilize existing public street connections with adjacent communities and also provide stub connections to adjacent lands for future connectivity. Our plan shall adhere to the Future Land Use Map as we will provide a "Suburban Residential" community with 2.5 units per acre with smaller lot sizes that will meet standards for open space and amenities.

4. Common Areas

Common Areas may include, but are not limited to, open spaces and shared amenities like butterfly gardens, dog parks, playgrounds, pool, structures, walking trails, etc. Every lot owner will have the right of ingress and egress, use, and enjoyment in and to the Common Areas, subject to the rules and regulations of the HOA, which rights are appurtenant to and pass with title to every lot.

5. Residential Restrictions

The agents and employees of the Developer and the HOA will have the right to enter onto any lots in the development to control certain actions or activities on such lots. These actions include, but are not limited to, the following:

- A. On and off-street parking on common areas and lots,
- B. Erection of signage,
- C. Solicitation by property owners and non-property owners,
- D. Access by non-property owners,
- E. Construction or placement of temporary structures,
- F. Construction of accessory buildings,
- G. Maintenance of lots (both pre- and post-construction), and
- H. Erection of decorative poles for street or non-regulatory signs within public rights of way if Town approval is granted for the same. These are the responsibility of the HOA to install, repair, and replace at no cost to the Town.



More specific guidelines concerning these actions/activities may be adopted by the Developer and/or the HOA. Subsequently, the Developer and/or the HOA will have the right to enforce these actions/activities in accordance with Town rules, regulations, and ordinances.

6. Dimensional Standards

For each subdivided lot, the dimensions of the lot, yard, and setback will be determined by the Developer as stated in Article VII. Table of Area, Yard, Height Requirements; Section 7.1 Dimensional Requirements as shown in Appendix 2.

7. Regulation of Open Space

The regulation of Open Space within the development will be done by the Developer and the HOA. As such, the Developer and/or the HOA may implement policies regarding towing, parking, access, signage, and trespassing within the development.

8. Driveways/Roadway Access and Sidewalks

Concrete will be used to surface all residential driveways. Utility drives, maintenance areas, drives to temporary structures, access drives to public utility services, and other similar drives can use alternative surface options as approved by the Town's Public Works and Fire departments. Sidewalks in the development will be installed at as per the approved street cross sections generally 5' wide and on one side of the street with the exception of cul-desacs.

9. Building & Aesthetics for Single Family Detached Homes

Town ordinances will be met during construction of the development. The HOA will retain authority over the aesthetic aspects of construction such as architectural style elements, appearance, and color through its architectural control mechanisms. All single-family homes will have the following:

- 1. A minimum of 1600 heated square feet for Two-Story Homes and 1500 heated square feet for One-Story Homes.
- 2. Dimensional architectural roof shingle.
- 3. 6" min. roof overhang on all sides.
- 4. All homes will include a 2-car garage.
- 5. The same elevation is not allowed to be built (1) side by side, (2) across the street, or (3) diagonally from one another.
- 6. Garage doors will be decorative and/or contain windows.
- 7. Multiple Single Family Detached Homes and Elevations will be made available by the builder(s).



10. Building & Aesthetics for Single Family Attached Homes

The HOA will retain authority over the aesthetic aspects of construction such as architectural style elements, appearance, and color through its architectural control mechanisms. All single family attached homes will have the following:

- 1. All homes will have a minimum of 1400 heated square feet.
- 2. Dimensional architectural roof shingle.
- 3. 6" min. roof overhang on all sides.
- 4. All homes will have a minimum one-car garage.

11. Signs (Non-Regulatory)

Entrance signage must be on a parcel that is owned by the HOA or within a signage easement on an owner's property.

The Developer and the HOA will control all applications, permitting, erection and maintenance of all non-regulatory signs within the development. The Town shall permit and inspect all signs that relate to all local, state, and federal building codes.

For all signs (including those that are temporary in nature) erected in public rights-of-way or in view of publicly maintained access, the Developer and the HOA will abide by all sign regulations and limitations as set in the Zoning Ordinance.

12. **District Regulations**

The Developer and the HOA will encourage efficient use of the land and public services and promote high quality design that provides a variety of dwelling types along with adequate support services and open space for the residents of the development. The district regulations are intended to allow for innovative development that is integrated with proposed adjacent uses and compatible with existing patterns of development.

13. **Developer and HOA Requirements**

The Developer and the HOA will meet the following requirements:

- A. The Developer and the HOA agree to be responsible for the maintenance and perpetual existence of common areas.
- B. When individual lots that are not a part of an approved and platted subdivision are to be sold, a new subdivision construction and final plat shall be submitted to and approved by the Town and recorded in Pitt County Register of Deeds prior to the sale of lots and granting of any building permit.
- C. The Developer or the HOA must authorize the subdivision or recombination of property prior to the required approval by Town staff.



- D. No building permit for any structure within the development shall be issued until all required improvements are completed or bonded in accordance with the approved construction plans and conditionally accepted by the Public Works Department.
- E. The maximum allowable density shall not exceed 2.5 units per gross acre based on the total acres in the development.
- F. Land additions to the development may be made in increments of any size and will be subject to this Development Plan.
- G. A variety of dwelling unit styles will be proposed for the development and support uses with adherence to the minimum residential lot areas per Article VII. Table of Area, Yard, Height Requirements; Section 7.1 Dimensional Requirements as shown in Appendix 2.
- H. Setback from public rights-of-way: Any building that is erected, reconstructed, or moved shall be setback a minimum of 20 feet (required by code) from the right-of-way line.
- I. Height Requirements. Maximum building height shall not exceed the heights as stated on the Article VII. Table of Area, Yard, Height Requirements; Section 7.1 Dimensional Requirements.
- J. Open Space Requirement. The proposed overall open space for the project will be no less than 20% of the total project area. The open space will be controlled by the HOA and will be generally located as shown on the Conceptual Subdivision Layout. Within the open space, there will be play areas, stormwater control devices, wooded areas, and grass.

14. Rights-of-Way Width, Street Design, and Improvements Requirements

Streets shall be designed in accordance with Section 4 of the Town's Standards Specifications and Details with the following exception: <u>Typical Street cross sections shall follow the detail</u> shown in Appendix 3.

The Town may allow the construction of private streets and/or parking areas within future phases of the community as appropriate for the type of use, structure and development created. The Developer shall designate any such private streets and/or parking areas as Common Open Space to be owned and maintained by the HOA, with full easement rights of access, ingress and egress, thus granted to all owners of lots within the development. Roadway improvements (turn lanes) on Laurie Ellis Road or Church Street may be required in conjunction with subdivision street access and would be the responsibility of the Developer.

15. **Subdivision Improvements**

The Developer will meet the following requirements:

- A. Curbs and Gutters. Concrete curbs and gutters shall be installed on all public streets within the development to meet all requirements of the Town of Winterville.
- B. Electric Utility Lines. All public electric utility lines will be installed in accordance with the Town's policy for electric service. Electric lines will be installed underground in easements or rights-of-way outside of curb lines where practical.
- C. Natural Gas Utilities. All public natural gas utility lines within the development will be installed in accordance with the Town's policy for Natural Gas Service. Natural gas service lines shall be installed underground in easements or rights-of-way outside of curb lines where practical.



- D. Special Exceptions for Design Waivers. If at any time before or during the construction of the required improvements, it is demonstrated to the satisfaction of the Public Works Department that unforeseen conditions make it necessary to modify the location or design of such required improvements as were approved in the Development Plan, the Public Works Department may authorize such modifications, provided these modifications are within the spirit and intent of the Town Council approval and do not substantially alter the function of any improvements required by the conceptual master plan.
- E. Solid Waste Improvements. All residential lots will utilize roll out carts. No specific solid waste improvements are anticipated.
- F. Street Trees. The developer desires to provide a streetscape that contains street trees along the public street right of ways within a designated 7' planting strip. Street trees measuring 8' in height and 1.5" in caliper will be provided along the public street rights-of-way at a rate of one per 40' while accommodating driveways. These trees shall adhere to the Town's approved list of street trees. The HOA and/or homeowner will be completely responsible for the health and well-being of the trees. Maintenance of these trees will be specified within the HOA Community Regulations.
- G. Storm Drainage. All stormwater infrastructure shall be designed and constructed to meet all requirements of the Town of Winterville.
- H. Erosion Control. All erosion control measures shall be designed and constructed to meet all requirements of the Town of Winterville.

16. **Approval Processes**

Rezoning & Preliminary Plat Approval and Revision Process shall adhere to the following:

- A. The Developer will submit a PUD & Rezoning Plan which indicates the design and development pattern for the community. The PUD & Rezoning Plan will be reviewed by the Planning Board, and voted on by the Town Council. Once approved, these two documents will constitute the official master plan for the development.
- B. The Planning Director and the Public Works Director shall have the authority to approve minor deviations to the PUD and Rezoning Plan provided said deviations remain consistent with the spirit and intent of the approvals.
- C. Major deviations and changes to the PUD and Rezoning Plan will require City Council approval. Changes resulting in less intensive density, minor open space shifts, or minor road revisions shall not be considered major deviations.
- D. After approval of the PUD & Rezoning plan, The Developer will submit a Preliminary Plat which will indicate the lot layout within the approved development pattern for the community. The Preliminary Plat will be reviewed by the Planning Board, and voted on by the Town Council.



Construction Drawing Approval and Revision Processes:

- A. Upon approval of the Preliminary Plat, the developer will engage the town and all applicable review agents for Construction Drawing approvals (including but not limited to all planning, engineering and Town/NCDOT reviews).
- B. To allow for design flexibility of development, the following deviations and/or changes can be made at the Construction Drawing Review (without further revision to the Rezoning & PUD or Preliminary Plat):
 - The Developer can establish and/or modify Lot width revisions for all Single Family Detached Lots provided that the lot widths adhere to Appendix 2 - Dimensional Standards Chart and that the overall density will not exceed the 612 Lots (458 Single Family Detached Lots).
- C. Upon receipt of Construction Drawing approvals, the Developer may schedule all preconstruction meetings and then begin construction on the required improvements. The Town and all applicable review agents will issue approval letters acknowledging that all required permits have been issued.
- D. The Planning Director and the Public Works Director shall have the authority to administratively approve all minor deviations to the Construction Drawings provided said deviations remain consistent with the spirit and intent of the approved Rezoning and Preliminary Plat.

Final Plat Approval Process:

- A. Upon completion and approval of the required improvements by the State and/or Public Works Department, the developer will submit a Final Plat to the Town and applicable review agents for approval. The Final Plat will conform to the Town's Subdivision Ordinance and approved Construction Drawings.
- B. Once the Final Plat is approved, it will be recorded in the Pitt County Register of Deeds.

Building Permit & Certificate of Occupancy Issuance:

- A. No building permit will be issued to any owner/builder in the Development until the section in which the lot is located has been final platted and meets all the requirements of the approved construction drawings, including the acceptable construction of the Town's roadways.
- B. No Certificate of Occupancy shall be issued until all the required provisions of the Construction Drawings, and applicable local, state and federal regulations are met, except that, provided all other improvements have been completed or bonded and approved by the Town. All bonded improvements shall be completed as approved by the Public Works Department.



17. Project Phasing and Future Property Annexation:

A project of this size requires phased construction. The entrance location(s) and utilities will determine the direction of phasing for this project and all future phases. The Town and Developer recognize that adjacent properties can be included and annexed within this PUD by Southbrooknc, LLC or related entities. The PUD as shown contains more than the allowable open space per the ordinance. The developer reserves the right to annex future properties with the ability to utilize and apply this open space to those properties. This project and any future annexed properties will altogether have no less than 25% open space.

Notes:

Appendix 1 Zoning Map

Appendix 2 Dimensional Standards Chart

Appendix 3 Street Cross Sections



Appendix 1 – Zoning Map





Appendix 2 - Dimensional Standards Chart

ARTICLE VII. TABLE OF AREA, YARD AND HEIGHT REQUIREMENTS

Section 7.1 Dimensional Requirements

Each use shall as a minimum conform to the dimensional requirements of the district in which it is located. In some cases, a specific use may be required to meet the Special Requirements as set forth in Section 6.5.


		MINIMUM (See N		REQ	MINIMUM YARD REQUIREMENTS (See Notes)										
	Districts	Lot Area Square Feet	Lot Width (in feet) (1)	Front yard setback (in feet)	Side yard (in feet)	Rear yard (in feet)	Maximum height (in feet)								
R-6	Single-family	6,000	50	20	5	20	35								
M-R	Single-family attached	2,000	20	20	5	20	35								

NOTES:

(1) <u>Lot Width</u> shall be measured at the minimum front yard setback line, provided that lot width for residential lots may be measured at the actual building setback which shall not be less than the minimum and shall not be more than two (2) times the minimum. In addition, frontage on the public street shall conform with Section 3.3 (See definition of lot width).



Appendix 3 - Street Cross Section





Town of Winterville Town Council Agenda Abstract

Item Section: Public Hearings

Meeting Date: December 9, 2024

Presenter: Stephen Penn, Planning and Economic Development Director

Item to be Considered

Subject: Southbrook Annexation.

Action Requested: Hold the Public Hearing.

Attachment: Annexation Application, Annexation Map, Legal Description, Resolution Directing Town Clerk to Investigate Petition's Sufficiency, Certificate of Sufficiency, Certified Notice to Adjoining Property Owners,

Annexation Ordinance (if approved).

Prepared By: Stephen Penn, Planning and Economic Development Director Date: 11/25/2024

ABSTRACT ROUTING:

Supporting Documentation

Applicant: Chapel Hill Foundation Real Estate Holdings, Inc.

Location: Between Laurie Ellis Road and Church Street Extension.

Parcel Numbers: 15006, 11636, 11638, 82096, & 82094.

Site Data: 246.177 Acres.

Zoning District: R-6 & M-R Conditional District Planned Unit Development.

Staff Analysis:

Southbrook is a 246 acre Planned Unit Development that will feature up to 612 residential units.

Anticipated Annexation Schedule:

9/9/24: Direct Town Clerk to Investigate Sufficiency.

11/4/24: Schedule Public Hearing.

12/9/2024: Hold Public Hearing.

Budgetary Impact: TBD.

Recommendation: Hold the Public Hearing and Staff recommends approval of the Annexation Petition.

PETITION REQUESTING ANNEXATION

Southbrook Subdivision

Date: June 25, 2024

To the Mayor and the Town Council of the Town of Winterville:

- 1. We the undersigned owners of real property respectfully request that the area described in Paragraph 2 below be annexed into the Town of Winterville.
- 2. The area to be annexed is contiguous to the Town of Winterville and the boundaries of such territory are as follows:

Description

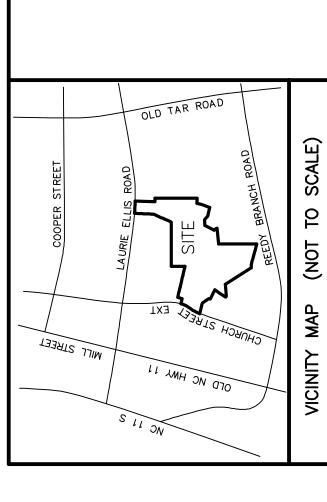
See attached Annexation Map and Legal Description

Name: Chapel Hill Foundation Real Estate Holdings, Inc.

Address: 300 South Building CN 1000

Chapel Hill, NC 27599

Signature: Date: 6/25/24



3) PROPERTY SUBJECT TO ALL EASEMENTS AND RESTRICTIONS OF RECORD.
4) NO. 5 REBAR IRON STAKES WITH CAPS SET AT ALL LOT CORNERS UNLESS OTHERWISE NOTED 5) GRID TIE BY GPS
6) ZONING: AR
7) PARENT TRACT DEED DB 3448 PG 378
7) PARENT TRACT DEED DB 3448 PG 378
8) PARCEL NO. 11636, 11638, 15006, 82096
82094

50 66 66 1188 1191 130 55 89

3448 PG 378 4304 PG 056 356 PG 173 3587 PG 060 DC106 PG 2567 2009E PG 078 3987 PG 859 DC108 PG 1

REFERENCES:

1) ALL DISTANCES SHOWN ARE HORIZONTAL GROUND DISTANCES

2) AREAS COMPUTED BY COORDINATE METHOD.
3) PROPERTY SUBJECT TO ALL EASEMENTS AN

DISTANCE	839.61	221.56'	199.94'	31.43	48.55	79.97	80.06	80.00,	79.88'	95.07	233.88'	80.03	79.91	81.00	48.73	31.28	338.06'	182.63	330.30	65.26	96.28	114.37	203.88	28.92′	114.38	173.14'	87.40	172.53	590.76′
= 1	N13'49'16"E	S76'40'42"E	N13'21'42"E	N76.31'58"W	S76'41'35"E	S76'43'28"E	S76'41'04"E	S76'43'38"E	S76.38'17"E	S76'42'13"E	S76'53'54"E	S76'11'58"E	S76'18'57"E	S76'44'16"E	S76'02'02"E	S77.35,50"E	S76'36'08"E	N00'31'39"E	N00'29'08"E	N00'38'02"E	N00'53'47"E	N89.59.29"E	N89.58.14"E	N89'58'34"E	N89'56'11"E	S89'59'31"E	S89.54'48"E	N89.58'10"E	S89.56'54"E
두	_	7	3	4	5	5	7	3	9	0	1	2	3	4	5	9	7	ω	6	0		2	53	4	5	9	7	ω,	6

N90.E0,17"F	S89.50'37"E	S89.57'59"E	N89'56'43"E	N24'10'01"E	N23.59'09"E	N24'08'47"E	N24'05'04"E	N23'59'17"E	N24'13'03"E	N24.15.41"E	N24'08'1/'E	N24*06′04″E	N25'06'13"E	N02'31'42"E	N02'35'22"E	NO2'40'37"E	N02.38'11"E	NO2.38'58"E	NO2.37'12"E	N02.36'39"E	NO2.37'37"E	N02.34'45"E	S80.29,08"E	S88.58'00"F	W., 60,000	N86.17'28'W	C1 3.30,00"W	31.00.00 W	NO6.27,29"F	NO2-11-51"W	N15.11.01 W	W.20.41.02N	N. 1 2.00 N	N45 UZ 11 W	N78.17,01,1W	N45.24,01,W	S88.23'03"W	S42.39'50"E	S19.34'18"E	S00.28'33"W	N74.31'09"W	N73'35'21"W	N74.41,15"W	N/341'32'W	W, 02, 02.02N	N73.01,28 W	N.02.12.01.N	N86.31,20"W	N61.11,51"W	S33'16'06"W	N33*16'57"E	N33'16'57"E	N35'14'59"E	N33'16'57"E	N62:59'38"W	9,38,	N63.12.47"W	N63:11'09"W
02	L31	L32	L33	L34	L35	L36	L37	L38	L39	[40	.49	L42	L43	L44	L45	L46	L47	L48	L49	L50	L51	L52	153	154	1.55	1.56	157) L	50	60	161	167	163	C07	- 65	- CO2	167	168	697	۲۷0	L71	L72	L73	175	L/3	177	178	L/3 L79	P 180	L81	L82	L83	L84	185	186	187	188	
_	-	1		<u> </u>						!_			I	!		!			I	-				-		1			-1-							_																						
														L	<u>ال</u> ا		6,	,4			,),	3,	.,	8,						9	3,	, o o			7,	8,	,	, ,	<u>.</u>		, w															
														H	DISTANC	839.61	221.5	199.9	31.43	48.55	79.97	80.06	80.00	79.88	95.07	233.8	80.03	79.91	81.00	48.73	31.28	338.0	182.6	330.30	65.26	96.28	114.3	203.8	28.92	114.3	173.1	87.40	1/2.33	090:														

 RADIUS
 ARC LENGTH
 CHORD LENGTH
 CHORD BEARING

 970.00'
 34.22'
 N14'49'55"E

OWNER: CHAPEL HILL FOUNDATION REAL ESTATE HOLDINGS, INC. 300 SOUTH BUILDING CN1000 CHAPEL HILL, N.C. 27599

ANNEXATION PLAT FOR

COUNTY FOIESTAWINTERVILL |PEL|REAL

TOWNSHIP, PITT ORTH CAROLINA 2 2024 OF 2 24, JUNE SHEET NORTH

LEGEND

RON PIPE SET
CONCRETE MONUMENT FOUND
PARKER—KALON NAIL FOUND
PARKER—KALON NAIL SET
RAILROAD SPIKE
COTTON SPIKE FOUND
COTTON SPIKE FOUND
COTTON SPIKE FOUND
COMPUTED POINT
POWER POLE
OVERHEAD POWER LINE
RIGHT OF WAY
SQUARE FEET
ACRE
DEED BOOK
PLAT BOOK
PREE
LINEAR FEET
LOT HAS OFFSITE SEWER
PAGE
LINEAR FEET
LOT HAS OFFSITE SEWER
PRECOMBINATION LOT 0000004

URVEYED BY: TLS

RAWN BY: MIKE

PRAWING NAME: ANNEXATION.DWG JOB NO. 2484.036 URVEY DATE: 5-15-23 HECKED BY: CURK

205 WEST MAIN STREET CLAYTON, N.C. 27520 TELEPHONE: (919) 359-0427 FAX: (919) 359-0428 www.truelinesurveying.com

P.C.

SURVEYING,

IINE

TRUE

C - 1859

100

_COUNTY PIT STATE OF NORTH CAROLINA,

1, CURK T. LANE , DO HEREBY CERTIFY THAT THIS PLAT WAS DRAWN UNDER MY SUPERVISION FROM AN ACTUAL SURVEY MADE UNDER MY SUPERVISION (DEED DESCRIPTION RECORDED IN BOOK ... PAGE ... PAGE ETC.); THAT THE BOUNDARIES NOT SURVEYED ARE CLEARLY INDICATED AS DRAWN FROM INFORMATION FOUND IN BOOK ... PAGE ... THAT THE RATIO OF PRECISION AS CALCULATED IS 1:10.000±; THAT THE GLOBAL POSITIONING ACCURACY (GPS) OBSERVATIONS WERE PERFORMED TO THE GEOSPATIAL POSITIONING ACCURACY STANDARDS, PART 2: STANDARDS FOR GEODETIC NETWORKS AT THE ... LCM... ACCURACY CLASSIFICATION (95% CONFIDENCE)USING RTK RIX NETWORK; THAT THIS PLAT WAS PREPARED IN ACCORDANCE WITH G.S. 47–30 AS AMENDED. WITHESS MY ORIGINAL SIGNATURE AND SEAL THIS ... A.D. 2024

SURVEYOR

I, CURK T. LANE, CERTIFY THAT THIS PLAT WAS DRAWN UNDER MY SUPERVISION FROM AN ACUTUAL GPS SURVEY MADE UNDER MY SUPERVISION, FOR THE PURPOSE OF HORIZONTAL CONTROL IN ORDER TO TIE THIS SURVEY TO NC GRID, AND THE FOLLOWING INFORMATION WAS USED TO PERFORM THE SURVEY:

CLASS OF SURVEY:

CLASS OF SURVEY:

CLASS OF SURVEY:

CLASS OF SURVEY:

O.026 FEET, ELLIPTICAL ERROR AXIS

VRS SESSION 2 CONTROL POINTS

5-15-23

DATUM/EPOCH:

NAD 83(2011)/EPICH 2010.000

NC GNSS CORS AND RTK

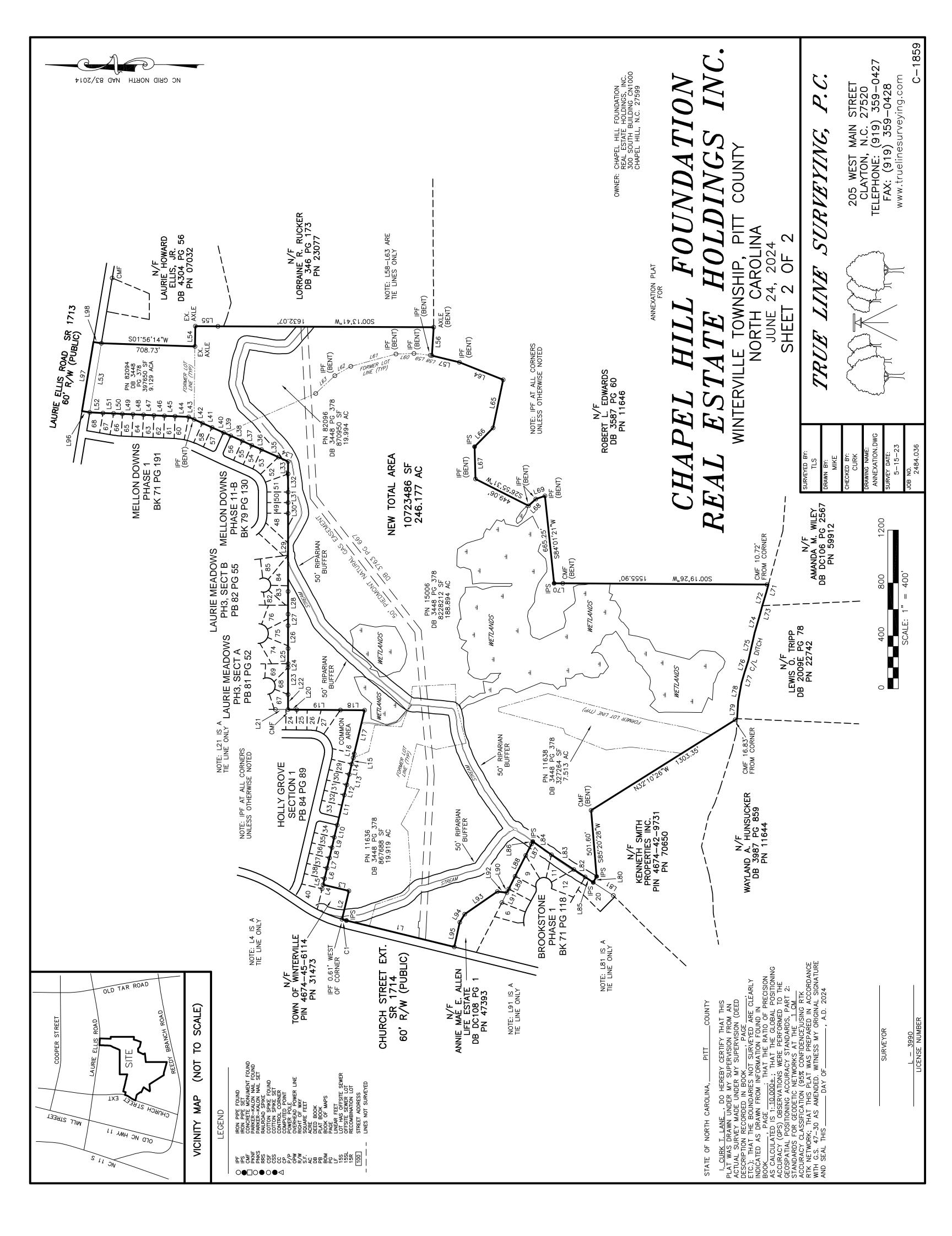
GEOID MODEL:

COMBINED GRID FACTOR:

US FEET

NEPORTING UNITS:

L - 3990 LICENSE NUMBER



Legal Description For Chapel Hill Foundation Real Estate Holdings LLC Winterville Township, Pitt County North Carolina

Commencing at a point, said point being an iron pipe found along the eastern right-of-way of Church Street Ext. (SR 1714) in Winterville Township, Pitt County, North Carolina. Point further described as the northwestern corner of the Annie Mae E. Allen Life Estate property as recorded in Deed Book DC108, Page 1, Pitt County Registry. Point also described as a western corner of the Chapel Hill Foundation Real Estate Holdings Inc. property as recorded in Deed Book 3448 Page 378 and the POINT OF BEGINNING. Thence along the eastern right-of-way of Church Street Ext. N 13°49'16" E a distance of 839.61 feet to an iron pipe found. Thence with a curve turning to the right with an arc length of 34.22 feet, with a radius of 970.00 feet, with a chord bearing of N 14°49'55" E, with a chord length of 34.22 feet to an iron pipe found. Thence S 76°40'42" E a distance of 221.56 feet to an iron pipe found. Thence N 13°21'42" E a distance of 199.94 feet to an iron pipe found. Thence S 76°41'35" E a distance of 48.55 feet to an iron pipe found. Thence S 76°43'28" E a distance of 79.97 feet to an iron pipe found. Thence S 76°41'04" E a distance of 80.06 feet to an iron pipe found. Thence S 76°43'38" E a distance of 80.00 feet to an iron pipe found. Thence S 76°38'17" E a distance of 79.88 feet to an iron pipe found. Thence S 76°42'13" E a distance of 95.07 feet to an iron pipe found. Thence S 76°53'54" E a distance of 233.88 feet to an iron pipe found. Thence S 76°11'58" E a distance of 80.03 feet to an iron pipe found. Thence S 76°18'57" E a distance of 79.91 feet to an iron pipe found. Thence S 76°44'16" E a distance of 81.00 feet to an iron pipe found. Thence S 76°02'02" E a distance of 48.73 feet to an iron pipe found. Thence S 77°35'50" E a distance of 31.28 feet to an iron pipe found. Thence S 76°36'08" E a distance of 338.06 feet to an iron pipe found. Thence N 00°31'39" E a distance of 182.63 feet to an iron pipe found. Thence N 00°29'08" E a distance of 330.30 feet to an iron pipe found. Thence N 00°38'02" E a distance of 65.26 feet to an concrete monument. Thence N 89°59'29" E a distance of 114.37 feet to an iron pipe found. Thence N 89°58'14" E a distance of 203.88 feet to an iron pipe found. Thence N 89°58'34" E a distance of 28.92 feet to an iron pipe found. Thence N 89°56'11" E a distance of 114.38 feet to an iron pipe found. Thence S 89°59'31" E a distance of 173.14 feet to an iron pipe found. Thence S 89°54'48" E a distance of 87.40 feet to an iron pipe found. Thence N 89°58'10" E a distance of 172.53 feet to an iron pipe found. Thence S 89°56'54" E a distance of 590.76 feet to an iron pipe found. Thence N 89°50'17" E a distance of 80.27 feet to an iron pipe found. Thence S 89°50'37" E a distance of 79.81 feet to an iron pipe found. Thence S 89°57'59" E a distance of 137.59 feet to an iron pipe found. Thence N 89°56'43" E a distance of 94.24 feet to an iron pipe found. Thence N 24°10'01" E a distance of 80.18 feet to an iron pipe found. Thence N 23°59'09" E a distance of 140.25 feet to an iron pipe found. Thence N 24°08'47" E a distance of 80.05 feet to an iron pipe found. Thence N 24°05'04" E a distance of 79.83 feet to an iron pipe found. Thence N 23°59'17" E a distance of 95.32 feet to an iron pipe found. Thence N 24°13'03" E a distance of 59.81 feet to an iron pipe found. Thence N 24°15'41" E a distance of 95.06 feet to an iron pipe found. Thence N 24°08'17" E a distance of 80.01 feet to an iron pipe found. Thence N 24°06'04" E a distance of 68.97 feet to an iron pipe found. Thence N 25°06'13" E a distance of 44.47 feet to an iron pipe found. Thence N 02°31'42" E a distance of 102.94 feet to an iron pipe found.

Thence N 02°35'22" E a distance of 79.97 feet to an iron pipe found. Thence N 02°40'37" E a distance of 80.02 feet to an iron pipe found. Thence N 02°38'11" E a distance of 79.90 feet to an iron pipe found. Thence N 02°38'58" E a distance of 80.02 feet to an iron pipe found. Thence N 02°37'12" E a distance of 80.03 feet to an iron pipe found. Thence N 02°36'39" E a distance of 65.77 feet to an iron pipe found. Thence N 02°37'37" E a distance of 80.53 feet to an iron pipe found. Thence N 02°34'45" E a distance of 100.31 feet to an iron pipe found along the southern right-of-way of Laurie Ellie Road (SR 1713). Thence across the right-of-way of Laurie Ellis Road N 09°30'52" E a distance of 60.00 feet to a point. Thence down the northern right-of-way of Laurie Ellis Road S 80°29'08" E a distance of 530.03 feet to a point. Thence across the right-of-way of Laurie Ellis Road S 09°30'52" W a distance of 60.00 feet to an iron pipe found. Thence S 01°56'14" W a distance of 708.73 feet to an existing axle. Thence S 88°58'00" E a distance of 152.87 feet to an existing axle. Thence S 00°09'02" W a distance of 171.26 feet to an iron pipe found. Thence S 00°13'41" W a distance of 1632.07 feet to an existing axle. Thence N 86°17'28" W a distance of 215.90 feet to an iron pipe found. Thence S 13°39'00" W a distance of 214.53 feet to an iron pipe found. Thence S 21°51'13" W a distance of 355.50 feet to an iron pipe found. Thence N 78°17'01" W a distance of 371.81 feet to an iron pipe found. Thence N 45°24'01" W a distance of 198.70 feet to an iron pipe set. Thence S 88°23'03" W a distance of 244.59 feet to an iron pipe found. Thence S 26°55'31" W a distance of 449.06 feet to an iron pipe found. Thence S 42°39'50" E a distance of 75.00 feet to an iron pipe found. Thence S 19°34'18" E a distance of 74.12 feet to an iron pipe found. Thence S 84°01'21" W a distance of 665.25 feet to an iron pipe set. Thence S 00°28'33" W a distance of 65.15 feet to a concrete monument. Thence S 00°19'26" W a distance of 1555.90 feet to an iron pipe found. Thence N 74°31'09" W a distance of 65.83 feet to an iron pipe found. Thence N 73°35'21" W a distance of 101.37 feet to an iron pipe found. Thence N 74°41'15" W a distance of 63.53 feet to an iron pipe found. Thence N 73°41'32" W a distance of 147.25 feet to an iron pipe found. Thence N 77°17'38" W a distance of 212.23 feet to an iron pipe found. Thence N 72°38'39" W a distance of 99.96 feet to an iron pipe found. Thence N 73°01'28" W a distance of 81.53 feet to an iron pipe found. Thence N 79°42'20" W a distance of 141.75 feet to an iron pipe found. Thence N 86°31'20" W a distance of 131.43 feet to an iron pipe found. Thence N 32°10'26" W a distance of 1303.35 feet to concrete monument. Thence S 85°20'28" W a distance of 501.60 feet to an iron pipe set. Thence N 61°11'51" W a distance of 51.66 feet to an iron pipe set. Thence N 33°16'57" E a distance of 74.40 feet to an iron pipe found. Thence N 33°16'57" E a distance of 101.95 feet to an iron pipe found. Thence N 33°32'17" E a distance of 202.81 feet to an iron pipe found. Thence N 35°14'59" E a distance of 173.09 feet to an iron pipe set. Thence N 62°59'38" W a distance of 20.21 feet to an iron pipe found. Thence N 62°59'38" W a distance of 97.24 feet to an iron pipe found. Thence N 63°12'47" W a distance of 176.47 feet to an iron pipe found. Thence N 63°11'09" W a distance of 108.02 feet to an iron pipe found. Thence N 63°18'50" W a distance of 31.73 feet to an iron pipe found. Thence N 06°25'46" E a distance of 72.99 feet to an iron pipe found. Thence N 34°39'10" W a distance of 299.54 feet to an iron pipe found. Thence N 58°37'40" W a distance of 71.17 feet to an iron pipe found. Thence N 77°23'18" W a distance of 192.29 feet to an iron pipe found and the POINT OF BEGINNING and containing 246.177 acres (10723486 square feet).

RESOLUTION DIRECTING THE TOWN CLERK TO INVESTIGATE A PETITION RECEIVED UNDER NCGS 160A-31

SOUTHBROOK ANNEXATION PARCEL NUMBERS: 82582, 19880, 80704, 83029

WHEREAS, petitions requesting annexation of an area described in said petitions were received June 25, 2024 by the Town Council; and

WHEREAS, NCGS 160A-31 provides that the sufficiency of the petition shall be investigated by the Town Clerk before further annexation proceedings may take place; and

WHEREAS, the Town Council of the Town of Winterville seems it advisable to proceed in response to this request for annexation.

NOW, THEREFORE, BE IT RESOLVED by the Town Council of the Town of Winterville that:

The Town Clerk is hereby directed to investigate the sufficiency of the above-described petition and to certify as soon as possible to the Town Council the result of the investigation.

Adopted this the 9th day of September 2024.

CORPORATE VILLE

Richard E. Hines, Mayor

ATTEST:

Donald Harvey, Town Clerk

CERTIFICATE OF SUFFICIENCY

SOUTHBROOK ANNEXATION PARCEL NUMBERS: 82582, 19880, 80704, 83029

To the Town Council of the Town of Winterville, North Carolina:

I, Donald Harvey, Town Clerk, do hereby certify that I have investigated the petition attached hereto and have found as a fact that said petition is signed by all owners of real property lying in the area described herein, in accordance with NCGS 160A-58.1.

In witness whereof, I have hereunto set my hand and affixed the seal of the Town of Winterville this the 10th day of September 2024.

ATTEST:

Donald Harvey, Town Clerk

Southbrook PUD Annexation Town Council Public Hearing-Annexation Mailed on 11/18/24

STATE OF NORTH CAROLINA PITT COUNTY

I, Stephen Penn, Director of Planning and Economic Development of the Town of Winterville, North Carolina, do hereby certify that copies of the attached notice and map were mailed, this day by first class mail, postage prepaid, to the owner of the parcel under consideration and to the owners, as shown on the Pitt County Tax Records, of all abutting parcels. A list of these property owners is also attached hereto.

WITNESS my hand this the 19th day of November, 2024.

Director of Planning & Economic Development

STATE OF NORTH CAROLINA PITT COUNTY

I, Donald A. Harvey, a Notary Public, do hereby certify that Stephen Penn, Economic Development Planner, personally appeared before me this day and acknowledged the due execution of the foregoing certification, for the purposes therein expressed.

WITNESS my hand this the 19th day of November, 2024.

Notary Public

My Commission Expires June 8, 2025



2571 Railroad Street PO Box 1459 Winterville, NC 28590

Phone (252)756-2221 Fax (252)756-3109 www.wintervillenc.com

Town Council Annexation and Rezoning Request Public Hearing Notice

NOTICE IS HEREBY GIVEN that the Winterville Town Council will meet on **Monday December 9**, **2024** at 6:00 pm in the Town Hall Assembly Room at 2571 Railroad Street, for consideration of the following request(s) and to hold public hearings on the following <u>Rezoning Request and Annexation Request.</u> The request involves land, most commonly referred to as the Southbrook <u>Subdivision or the Chapel Hill Foundation Real Estate Holding Inc. land, and lies adjacent to Laurie Ellis Road and Church Street Extention. Details below:</u>

- Rezoning Request: The Town of Winterville has received a rezoning application to amend the existing Planned Unit Developing (PUD) Ordinance/ Zoning requirements of parcel numbers 82094; 82096; 15006; 11636 and 11638- located on Laurie Ellis Road and Church Street Extension. The 245.43 acre site is currently zoned R-6 CD and MR CD- PUD Conditional District. The conditions of the existing zoning district are laid out in Ordinance 23-O-011 and can be obtained by contacting the Winterville Planning Department. The rezoning proposal is requesting the following changes to their existing R-6 CD and MR CD- PUD Conditional District:
 - Replacing the existing single-family <u>detached</u> minimum square footage requirement:
 - From the existing 1,800 heated square feet minimum for all single-family detached homes,
 - To 1,600 heated sf minimum for two story single-family detached homes, and;
 - To 1,500 heated sf minimum for one story single-family detached homes.
 - Replacing the existing single-family <u>attached</u> minimum square footage requirement:
 - From the existing 1,600 heated square feet minimum for single-family attached units,
 - To 1,400 heated square feet minimum for single-family attached units.
 - Adding a requirement: that requires each single-family <u>attached</u> home to have at least one, one-car garage.
 - Modifying the <u>location</u> of the <u>Single-Family attached</u> homes/ Multi-Family Residential (M-R) Zoning District. This request involves the expansion of the Multi-Family Residential Zonining District area, however it would not permit more Single-

Family <u>Attached</u> units within the Subdivision. A maximum of 154 Single-family <u>attached</u> units will remain.

- Adding a statement/requirement: that there shall be Multiple Single-Family <u>detached</u> Homes available within the subdivision.
- Adding a "Design/Deviation Flexibility" Statement: Southbrook is requesting Town Staff to be granted the authority to approve lot width modifications for all single-family detached lots during Construction Drawings review, without further revisions to the zoning districts, PUD Development Plan or Preliminary Plat. Provided, they meet the minimum lot widths as detailed within Southbrook Planned Unit Development (PUD) Plan. And, that the overall density will not exceed the 612 lots (458 Single Family Detached Lots).
- ** All other aspects of the existing zoning district/PUD are to remain the same.

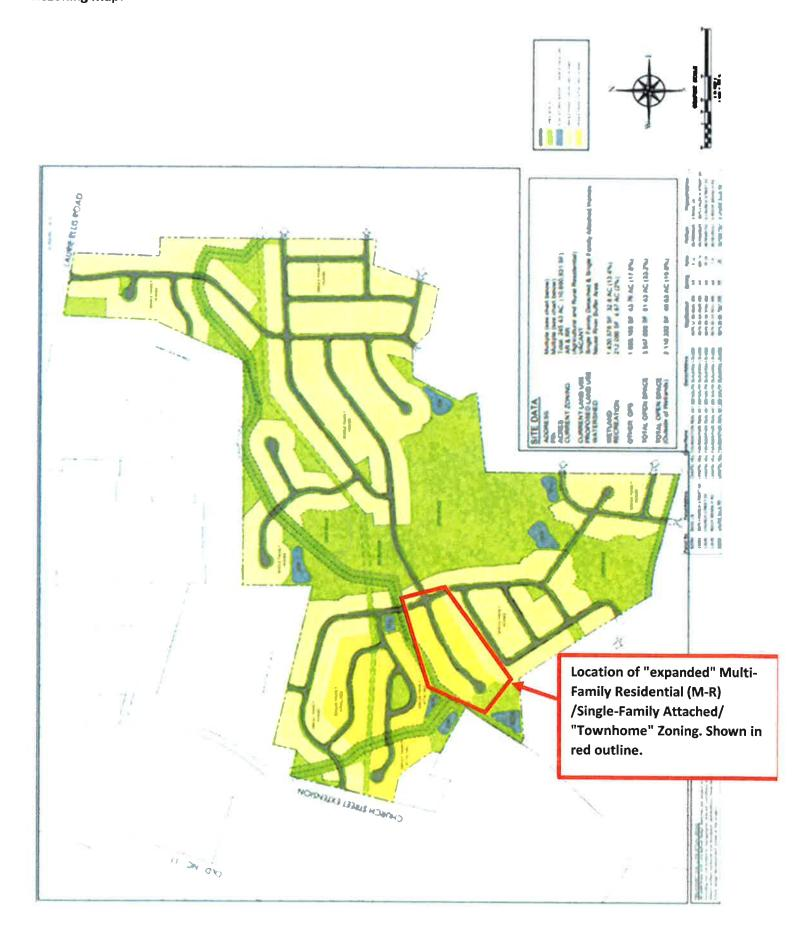
Annexation Request: The Town of Winterville has received an annexation petition for parcel numbers 82094; 82096; 15006; 11636 and 11638- located on Laurie Ellis Road and Church Street Extension. This site is commonly referred to as the Southbrook Subdivision. The 246.177 acre site incluses the parcel numbers, provided above, and a small portion of Laurie Ellis Road Right of Way. The annexation map is included.

Copies of the Zoning Ordinance and Map are on file at the Planning Department Office in the Town Hall and are available for public inspection by contacting stephen.penn@wintervillenc.com or the Winterville Planning Department at (252) 756-2221 or at wintervillenc.com.

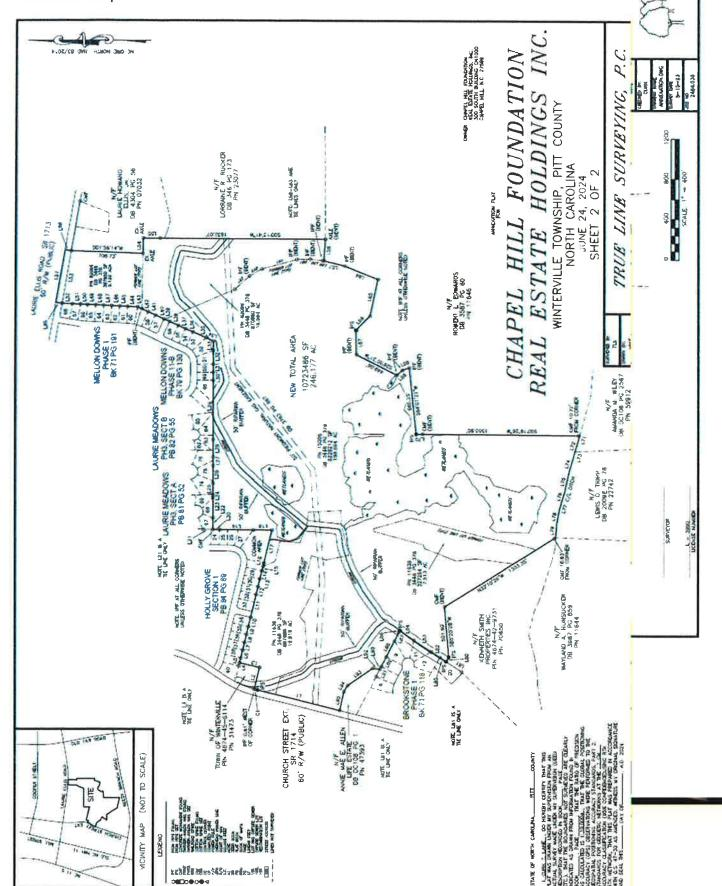
Winterville Citizens are encouraged to attend the meeting and are welcome to speak for or against the proposal at the meeting. Citizens may also view the hearing on the Winterville website at www.wintervillenc.com/videos. If for any reason you have difficulty accessing the Town's video page, please go to the Town's YouTube channel at: www.youtube.com/channel/UChejtVcuiD9O3 zzTrrBj4g.

The public may submit written comments to the Town Clerk's office, 2571 Railroad Street, Winterville, NC 28590, or via email to don.harvey@wintervillenc.com. Please include your name and address.

Rezoning Map:



Annexation Map:



1 MAIN STREET , N.C. 27520 (919) 359—0427 9) 359—0428 nasurveyirg.com C~1859

Site Aerial:



CHAPEL HILL FOUNDATION REAL ESTATE HOLDINGS INC 300 SOUTH BUILDING CN1000 CHAPEL HILL, NC 27599

> DEBORAH LUNDIN MATTHEW LUNDIN 2919 OAKWOOD DR WINTERVILLE, NC 28590

KENNETH SMITH PROPERTIES INC 1588 NC 102 E AYDEN, NC 28513

TARRUS CARR
TOMEKA CARR
3004 CASSENA DR
WINTERVILLE, NC 28590

HUEY SWINDELL JOANN SWINDELL 2899 OAKWOOD DR WINTERVILLE, NC 28590

JAMES ROACH TERESA ROACH 2851 OAKWOOD DR WINTERVILLE, NC 28590

NICHOLS EUGENE JOHN JR NICHOLS MARY 2971 CALLA LILLY LN WINTERVILLE, NC 28590

CHRISTOPHER TAGGART
OLIVIA TAGGART
336 HOLLY GROVE DR
WINTERVILLE, NC 28590

JOSHUA PATE
376 HOLLY GROVE DR
WINTERVILLE, NC 28590

MELLON DOWNS HOMEOWNERS
ASSOCIATION INC
1302 E FIRETOWER RD
GREENVILLE, NC 27858

ANITRA ADAMS DOMANICK SMITH 370 HOLLY GROVE DR WINTERVILLE, NC 28590

SCOTT GRABOSKI MYRA GRABOSKI 404 HOLLY GROVE DR WINTERVILLE, NC 28590

ROBERT EDWARDS 417 AVALON RD WINSTON SALEM, NC 27104

WHITE CHARLES VERNON 3024 CHURCH STREET EX WINTERVILLE, NC 28590

THOMAS HEATH
KAYLA HEATH
400 HOLLY GROVE DR
WINTERVILLE, NC 28590

RILEY DAVIS KAYLA DAVIS 3100 STREAMSIDE LN WINTERVILLE, NC 28590

BROOKFIELD HOMEOWNERS
ASSOCIATION OF WINTERVILLE INC
2625 CHARLES BLVD
GREENVILLE, NC 27834

JASMINE GUISADO 2831 OAKWOOD DR WINTERVILLE, NC 28590

SHANNON DANIELS
PAULA TYRE
2807 OAKWOOD DR
WINTERVILLE, NC 28590

ERICA MCDONALD
TIMOTHY MCDONALD
2909 VERBENA WY
WINTERVILLE, NC 28590

BRIAN WATERWALL 3001 FOX GLOVE DR WINTERVILLE, NC 28590

WLH DEVELOPMENT LLC 237 CHURCHILL DR GREENVILLE, NC 27858

NATHAN ROSILLO CAITLIN ROSILLO 2865 OAKWOOD DR WINTERVILLE, NC 28590

ARTIS YVONNE LEWIS 2861 OAKWOOD DR WINTERVILLE, NC 28590

HANE ABULEBDEH 619 N. BERKELEY BLVD GOLDSBORO, NC 27534

MUKHTAR ALI ETIDAL ALBANNA 2927 OAKWOOD DR WINTERVILLE, NC 28590

BRANDON KYLE
MELANIE KYLE
2887 OAKWOOD DR
WINTERVILLE, NC 28590

CORTNEY JAHRSDOFER 2915 OAKWOOD DR WINTERVILLE, NC 28590

KENNETH WILSON
JULIE WILSON
3106 STREAMSIDE LN
WINTERVILLE, NC 28590

NATHANIEL BRYAN 2905 VERBENA WY WINTERVILLE, NC 28590 HOLLY GROVE HOMEOWNERS
ASSOCIATION INC
106 REGENCY BLVD
GREENVILLE, NC 27834

LEAHY IRENE ROMA 416 HOLLY GROVE DR WINTERVILLE, NC 28590

ANNIE ALLEN MAE E LIFE ESTATE
ALLEN JEFFERY HUDSON REMAINDER
ETAL
3107 CHURCH STREET EXT

ORVILLE FLEMMINGS GLENDA FLEMMINGS 420 HOLLY GROVE DR WINTERVILLE, NC 28590

WINTERVILLE, NC 28590

SONJA VERDIN MARK VERDIN 318 HOLLY GROVE DR WINTERVILLE, NC 28590

JAVON BRUMSEY DARNESHA BRUMSEY 2873 OAKWOOD DR WINTERVILLE, NC 28590

WAYLAND HUNSUCKER
BRIDGERS SUE ELLEN TRUSTEE
PO BOX 1896
WINTERVILLE, NC 28590

ROMAN PAWLAK
JIN KANG
3105 STREAMSIDE LN
WINTERVILLE, NC 28590

HAYDEN MORRIS
TERESA MORRIS
2904 VERBENA WY
WINTERVILLE, NC 28590

KEITH RICHARDS NICHOLE RICHARDS 2943 OAKWOOD DR WINTERVILLE, NC 28590 YULIYA GORBACHOVA DOYLE MANESS 3112 STREAMSIDE LN WINTERVILLE, NC 28590

TOWN OF WINTERVILLE PO BOX 1459 WINTERVILLE, NC 28590

QUENICIA NOBLES 2909 OAKWOOD DR WINTERVILLE, NC 28590

MONICA RICKS 2827 OAKWOOD DR WINTERVILLE, NC 28590

DAVID SOPRANO
MARLENE SOPRANO
505 NORBERRY DR
WINTERVILLE, NC 28590

RANDY GARRIS BRENDA GARRIS 2931 OAKWOOD DR WINTERVILLE, NC 28590

NGUYEN JANET REMAINDER BROCK ROBERT D LIFE ESTATE ETAL 2857 OAKWOOD DR WINTERVILLE, NC 28590

TYNCH ALLEN WAYNE JR 330 HOLLY GROVE DR WINTERVILLE, NC 28590

RUSSELL CLIFTON
RANDI CLIFTON
2969 CALLA LILLY LN
WINTERVILLE, NC 28590

JERRY MATKINS BARKSDALE MATKINS 1540 MANNING RD JAMESVILLE, NC 27846 RICHARD GINN
MARLA HADDOCK
2839 OAKWOOD DR
WINTERVILLE, NC 28590

MARK MATURO
MARGARET TOMAINO
2813 OAKWOOD DR
WINTERVILLE, NC 28590

ELLIS LAURIE HOWARD JR TRUSTEE LAURIE HOWARD ELLIS JR TRUST 1036 MADISON AVE SAN DIEGO, CA 92116

LEWIS TRIPP
JOE TRIPP
4809 BOAT LANDING DRIVE
ST AUGISTINE, FL 32092

ANDREW GLINIAK RACHEAL GLINIAK 2968 CALLA LILLY LN WINTERVILLE, NC 28590

JOSEPH WELLS
KAITLYN WELLS
324 HOLLY GROVE DR
WINTERVILLE, NC 28590

MARTY BAKER
HEATHER BAKER
364 HOLLY GROVE DR
WINTERVILLE, NC 28590

LORRAINE RUCKER 4433 NORRIS STORE RD AYDEN, NC 28513

AFTOAZ LLC 331 WEST MEATH DR WINTERVILLE, NC 28590

AMANDA WILEY 6207 REEDY BRANCH RD WINTERVILLE, NC 28590 COTTEN MCLOYD FOUNTERLOY BELL COTTEN GLENDA DIANNE 312 HOLLY GROVE DR WINTERVILLE, NC 28590

> CAROL GATES 2845 OAKWOOD DR WINTERVILLE, NC 28590

> SARAH HARRIS 382 HOLLY GROVE DR WINTERVILLE, NC 28590

ROBYN VICTORIA BOND 9099 MAIL SERVICE CENTER ACP 143 NC CENTRALIZED MAILING NC 276

> LAMONT DANIELS 526 NORBERRY DR WINTERVILLE, NC 28590

> LAUREN JONES
> CHRISTOPHER JONES
> 386 HOLLY GROVE DR
> WINTERVILLE, NC 28590

JAMI MOSS JAMES BEST 3124 STREAMSIDE LN WINTERVILLE, NC 28590 PATRICIA MERIZIO 200 PRANCER DR BEAUFORT, NC 28516

SCARLETT WALSTON WILLIAM LOWERY III 3101 STREAMSIDE LN WINTERVILLE, NC 28590

PITT COUNTY SHRINE CLUB HOLDING
CORPORATION
PO BOX 1845
WINTERVILLE, NC 28590

HARLAND ZENO II TAMMY ZENO 522 NORBERRY DR WINTERVILLE, NC 28590

ERICA WELLS
MARKUS WELLS
408 HOLLY GROVE DR
WINTERVILLE, NC 28590

RODNEY MCNEIL GERALD MCNEIL 2908 VERBENA WY WINTERVILLE, NC 28590 ODIS JOYNER LOTTIE JOYNER 3118 STREAMSIDE LN WINTERVILLE, NC 28590

JEAN MAXIME
BEATRICE MAXIME
351 WINDING MEADOWS LN
WINTERVILLE, NC 28590

CHERYL GILL 2893 OAKWOOD DR WINTERVILLE, NC 28590

MAURICE SMITH SR NORKINA SMITH 2819 OAKWOOD DR WINTERVILLE, NC 28590

TEMIAS GAVIN
JALYSA GAVIS
2905 OAKWOOD DR
WINTERVILLE, NC 28590

RACHEL P ELISE PROPERTY LLC 343 WINDING MEADOWS LANE WINTERVILLE, NC 28590

Town of Winterville

Annexation Ordinance

Ordinance No: 24-0-122

Property Annexed: Southbrook; Parcels 15006, 11636, 11638, 82096, & 82094; Chapel Hill Foundation

Real Estate Holdings Inc

Ordinance Adopted: December 9, 2024

Effective Date: December 31, 2024

Mail to:

Town of Winterville PO Box 1459 Winterville, NC 28590-1459

Ordinance No. 24-0-122

AN ORDINANCE TO EXTEND THE CORPORATE LIMITS OF THE TOWN OF WINTERVILLE, NORTH CAROLINA

Southbrook/ Chapel Hill Foundation Real Estate Holdings Inc; Parcels 15006, 11636, 11638, 82096, & 82094.

WHEREAS, the Town Council has been petitioned under NCGS 160A-31 to annex the area described below; and

WHEREAS, the Town Council has, by resolution, directed the Acting Town Clerk to investigate the sufficiency of the petition; and

WHEREAS, the Acting Town Clerk has certified the sufficiency of the petition and a public hearing on the question of annexation was held at the Winterville Town Hall at 6:00 pm on December 9, 2024 after due notice was given by publication on November 20, 2024 and November 27, 2024; and

WHEREAS, the Town Council finds that the petition meets the requirements of NCGS 160A-31;

NOW, THEREFORE, BE IT RESOLVED by the Town Council of the Town of Winterville, North Carolina that:

Section 1. By virtue of the authority granted by NCGS 160A-31, the following described territory is hereby annexed and made part of the Town of Winterville as of December 31, 2024:

Legal Description For
Chapel Hill Foundation Real Estate Holdings LLC
Winterville Township, Pitt County
North Carolina

Commencing at a point, said point being an iron pipe found along the eastern right-of-way of Church Street Ext. (SR 1714) in Winterville Township, Pitt County, North Carolina. Point further described as the northwestern corner of the Annie Mae E. Allen Life Estate property as recorded in Deed Book DC108, Page 1, Pitt County Registry. Point also described as a western corner of the Chapel Hill Foundation Real Estate Holdings Inc. property as recorded in Deed Book 3448 Page 378 and the **POINT OF BEGINNING.**

Thence along the eastern right-of-way of Church Street Ext. N 13°49'16" E a distance of 839.61 feet to an iron pipe found. Thence with a curve turning to the right with an arc length of 34.22 feet, with a radius of 970.00 feet, with a chord bearing of N 14°49'55" E, with a chord length of 34.22 feet to an iron pipe found. Thence S 76°40'42" E a distance of 221.56 feet to an iron pipe found. Thence N 13°21'42" E a distance of 199.94 feet to an iron pipe found. Thence S 76°41'35" E a distance of 48.55 feet to an iron pipe found. Thence S 76°43'28" E a distance of 79.97 feet to an iron pipe found. Thence S 76°41'04" E a distance of 80.06 feet to an iron pipe found. Thence S 76°43'38" E a distance of 80.00 feet to an iron pipe found. Thence S 76°38'17" E a distance of 79.88 feet to an iron pipe found. Thence S 76°42'13" E a distance of 95.07 feet to an iron pipe found. Thence S 76°53'54" E a distance of 233.88 feet to an iron pipe found. Thence S 76°11'58" E a distance of 80.03 feet to an iron pipe found. Thence S 76°18'57" E a distance of 79.91 feet to an iron pipe found. Thence S 76°44'16" E a distance of 81.00 feet to an iron pipe found. Thence S 76°02'02" E a distance of 48.73 feet to an iron pipe found. Thence S 77°35'50" E a distance of 31.28 feet to an iron pipe found. Thence S 76°36'08" E a distance of 338.06 feet to an iron pipe found. Thence N 00°38'02" E a distance of 182.63 feet to an iron pipe found. Thence N 00°38'02" E a distance of 30.30 feet to an iron pipe found. Thence N 00°38'02" E a

distance of 65.26 feet to a concrete monument. Thence N 89°59'29" E a distance of 114.37 feet to an iron pipe found. Thence N 89°58'14" E a distance of 203.88 feet to an iron pipe found. Thence N 89°58'34" E a distance of 28.92 feet to an iron pipe found. Thence N 89°56'11" E a distance of 114.38 feet to an iron pipe found. Thence S 89°59'31" E a distance of 173.14 feet to an iron pipe found. Thence S 89°54'48" E a distance of 87.40 feet to an iron pipe found. Thence N 89°58'10" E a distance of 172.53 feet to an iron pipe found. Thence S 89°56'54" E a distance of 590.76 feet to an iron pipe found. Thence N 89°50'17" E a distance of 80.27 feet to an iron pipe found. Thence S 89°50'37" E a distance of 79.81 feet to an iron pipe found. Thence S 89°57'59" E a distance of 137.59 feet to an iron pipe found. Thence N 89°56'43" E a distance of 94.24 feet to an iron pipe found. Thence N 24°10'01" E a distance of 80.18 feet to an iron pipe found. Thence N 23°59'09" E a distance of 140.25 feet to an iron pipe found. Thence N 24°08'47" E a distance of 80.05 feet to an iron pipe found. Thence N 24°05'04" E a distance of 79.83 feet to an iron pipe found. Thence N 23°59'17" E a distance of 95.32 feet to an iron pipe found. Thence N 24°13'03" E a distance of 59.81 feet to an iron pipe found. Thence N 24°15'41" E a distance of 95.06 feet to an iron pipe found. Thence N 24°08'17" E a distance of 80.01 feet to an iron pipe found. Thence N 24°06'04" E a distance of 68.97 feet to an iron pipe found. Thence N 25°06'13" E a distance of 44.47 feet to an iron pipe found. Thence N 02°31'42" E a distance of 102.94 feet to an iron pipe found. Thence N 02°35'22" E a distance of 79.97 feet to an iron pipe found. Thence N 02°40'37" E a distance of 80.02 feet to an iron pipe found. Thence N 02°38'11" E a distance of 79.90 feet to an iron pipe found. Thence N 02°38'58" E a distance of 80.02 feet to an iron pipe found. Thence N 02°37'12" E a distance of 80.03 feet to an iron pipe found. Thence N 02°36'39" E a distance of 65.77 feet to an iron pipe found. Thence N 02°37'37" E a distance of 80.53 feet to an iron pipe found. Thence N 02°34'45" E a distance of 100.31 feet to an iron pipe found along the southern right-of-way of Laurie Ellie Road (SR 1713). Thence across the right-of-way of Laurie Ellis Road N 09°30'52" E a distance of 60.00 feet to a point. Thence down the northern right-of-way of Laurie Ellis Road S 80°29'08" E a distance of 530.03 feet to a point. Thence across the right-of-way of Laurie Ellis Road S 09°30'52" W a distance of 60.00 feet to an iron pipe found. Thence S 01°56'14" W a distance of 708.73 feet to an existing axle. Thence S 88°58'00" E a distance of 152.87 feet to an existing axle. Thence S 00°09'02" W a distance of 171.26 feet to an iron pipe found. Thence S 00°13'41" W a distance of 1632.07 feet to an existing axle. Thence N 86°17'28" W a distance of 215.90 feet to an iron pipe found. Thence S 13°39'00" W a distance of 214.53 feet to an iron pipe found. Thence S 21°51'13" W a distance of 355.50 feet to an iron pipe found. Thence N 78°17'01" W a distance of 371.81 feet to an iron pipe found. Thence N 45°24'01" W a distance of 198.70 feet to an iron pipe set. Thence S 88°23'03" W a distance of 244.59 feet to an iron pipe found. Thence S 26°55'31" W a distance of 449.06 feet to an iron pipe found. Thence S 42°39'50" E a distance of 75.00 feet to an iron pipe found. Thence S 19°34'18" E a distance of 74.12 feet to an iron pipe found. Thence S 84°01'21" W a distance of 665.25 feet to an iron pipe set. Thence S 00°28'33" W a distance of 65.15 feet to a concrete monument. Thence S 00°19'26" W a distance of 1555.90 feet to an iron pipe found. Thence N 74°31'09" W a distance of 65.83 feet to an iron pipe found. Thence N 73°35'21" W a distance of 101.37 feet to an iron pipe found. Thence N 74°41'15" W a distance of 63.53 feet to an iron pipe found. Thence N 73°41'32" W a distance of 147.25 feet to an iron pipe found. Thence N 77°17'38" W a distance of 212.23 feet to an iron pipe found. Thence N 72°38'39" W a distance of 99.96 feet to an iron pipe found. Thence N 73°01'28" W a distance of 81.53 feet to an iron pipe found. Thence N 79°42'20" W a distance of 141.75 feet to an iron pipe found. Thence N 86°31'20" W a distance of 131.43 feet to an iron pipe found. Thence N 32°10'26" W a distance of 1303.35 feet to concrete monument. Thence S 85°20'28" W a distance of 501.60 feet to an iron pipe set. Thence N 61°11'51" W a distance of 51.66 feet to an iron pipe set. Thence N 33°16'57" E a distance of 74.40 feet to an iron pipe found. Thence N 33°16'57" E a distance of 101.95 feet to an iron pipe found. Thence N 33°32'17" E a distance of 202.81 feet to an iron pipe found. Thence N 35°14'59" E a distance of 173.09 feet to an iron pipe set. Thence N 62°59'38" W a distance of 20.21 feet to an iron pipe found. Thence N 62°59'38" W a distance of 97.24 feet to an iron pipe found. Thence N 63°12'47" W a distance of 176.47 feet to an iron pipe found. Thence N 63°11'09"

W a distance of 108.02 feet to an iron pipe found. Thence N 63°18'50" W a distance of 31.73 feet to an iron pipe found. Thence N 06°25'46" E a distance of 72.99 feet to an iron pipe found. Thence N 34°39'10" W a distance of 299.54 feet to an iron pipe found. Thence N 58°37'40" W a distance of 71.17 feet to an iron pipe found. Thence N 77°23'18" W a distance of 192.29 feet to an iron pipe found and the **POINT OF BEGINNING** and containing 246.177 acres (10,723,486 square feet).

Section 2. Upon and after December 31, 2024, the above-described territory and its citizens and property shall be subject to all debts, laws, ordinances, and regulations in force in the Town of Winterville and shall be entitled to the same privileges and benefits as other parts of the Town of Winterville. Said territory shall be subject to municipal taxes according to NCGS 160A-58.10.

Section 3. the Mayor of the Town of Winterville shall cause to be recorded in the Office of the Register of Deeds of Pitt County, and in the Office of the Secretary of State in Raleigh, North Carolina, an accurate map of the annexed territory, described in Section 1 above, together with a duly certified copy of this ordinance. Such map shall also be delivered to the County Board of Elections, as required by NCGS 163-288.1.

Adopted	this the 9 th day of December 2024.	
	Richard E Hines, Mayor	
ATTEST:		
Donald Harvey, Town Clerk		

North Carolina	
Pitt County	

I hereby certify that the foregoing is a true and accurate copy of an ordinance duly adopted by the Town Council of the Town of Winterville, North Carolina, at a meeting held on December 9, 2024 at 6:00 pm at the Town Hall in the Town of Winterville.
IN WITNESS WHEREOF I have hereunto set my hand and have caused the official corporate seal of the Town of Winterville to be affixed, this day of December 2024.
Donald Harvey, Town Clerk
North Carolina Pitt County
I, Kristin L. Godley, a Notary Public, do hereby certify that Donald Harvey, Town Clerk, personally appeared before me this day and acknowledged the due execution of the foregoing certification, for the purpose therein expressed.
WITNESS my hand and notarial seal this day of December 2024.
NOTARY PUBLIC
My Commission Expires:



Name of Applicant:	Date:
Address:	Phone:
Town Council Meeting Date Requesting to Provide Comment:	
Description of the item(s) to be presented to the Town Council Me	embers. Please be specific.
Name(s) of Speaker(s):	
(1)	
(2)	
(3)	
My signature below acknowledges that I have read the Town of W I agree that as applicant, the speaker(s) named above shall adher Town of Winterville.	
Signature	



Name of Applicant:	Date:
Address:	Phone:
Town Council Meeting Date Requesting to Provide Comm	ent:
Description of the item(s) to be presented to the Town Co	uncil Members. Please be specific.
Name(s) of Speaker(s):	
(1)	
(2)	
(3)	
My signature below acknowledges that I have read the To- I agree that as applicant, the speaker(s) named above sha Town of Winterville.	
Signature	



Dr. Glenn E. Johnson, DCRD <dr.johnson.dcrc@gmail.com>

RE: Winterville traffic concerns

1 message

Walston, Ellen <EWALSTON@vidanthealth.com>

To: "spigford@greenvillenc.gov" <spigford@greenvillenc.gov> Cc: "Dr. Glenn E. Johnson, DCRD" <dr.johnson.dcrc@gmail.com>, "Pilgreen, Sue" <SFipps@vidanthealth.com>

Hi Stacey,

Per our discussion at the Safe Communities Traffic Safety Action Team meeting this week, we are concerned about pedestrian safety near the intersection of Main and Mill Streets as vo We would like to recommend a curb cutout/pedestrian refuge at the curb in front of the NC Driving School as cars parking along the curb block the view of pedestrians crossing Main Str

Ellen M. Walston, MSW, ACSW, LCSW

Injury Prevention Program Coordinator at the Eastern Carolina Injury Prevention Program at Vidant Medical Center

Safe Kids Pitt County Coalition Coordinator

Child Passenger Safety Proxy Technician and Senior Checker

2100 Stantonsburg Road

P.O. Box 6028 #2 Doctor's Park

Greenville, NC 27835-6028

ewalston@vidanthealth.com

252-847-8532-office

252-847-7890-fax

From: Dr. Glenn E. Johnson, DCRD [mailto:dr.johnson.dcrc@gmail.com]

Sent: Tuesday, December 15, 2020 11:00 PM

To: Walston, Ellen < EWALSTON@vidanthealth.com>

Subject:

CAUTION: This email message originated from outside of Vidant Health

Dr. Glenn E. Johnson, DCRD <dr.johnson.dcrc@gmail.com>

to Ben

Thanks for your assistance



Ben Williams <Ben.Williams@wintervillenc.com>

to Ryan, me

Dr. Johnson,

Please see the response below from NCDOT.

Have a nice evening.

Ben E. Williams, AICP CEP

Assistant Town Manager

Town of Winterville

2571 Railroad Street/P.O. Box 1459

Winterville, NC 28590

(252) 215-2420 - Phone

(252) 215-2465 - Fax

ben.williams@wintervillenc.com

Pursuant to North Carolina General Statutes Chapter 132, Public Records, this electronic mail message and any attachments hereto, as well as any electronic mail message(s) that may be sent in response to it may be considered pureview by anyone at any time.

The contents of this e-mail (and any attachments) are confidential, may be privileged, and may contain copyright material. You may only reproduce or distribute material if you are expressly authorized by us to do so. If you are not the this email (and any attachments) is unauthorized. If you have received this e-mail in error, please notify the sender and immediately delete this e-mail and any copies of it from your system.

From: Hamilton, Steven J <shamilton@ncdot.gov> Sent: Monday, August 24, 2020, 5:10 PM

To: Ben Williams <Ben.Williams@wintervillenc.com>

Cc: Hunter, Robert P <phunter@ncdot.gov>; Daughtry, Haywood <hdaughtry@ncdot.gov>

Subject: RE: [External] FW: Traffic Mirror

Be Advised: This email originated from outside of the Town of Winterville, NC

Ben,

As a standard practice, we do not utilize convex mirrors at intersections for sight distance issues. There are a couple located state wide at stop sign controlled intersections, but parties such as municipalities or private citizens. Because this intersection is currently signalized there really should not be any reason that a mirror would be needed. If the issue traffic to make a right turn on red, and there is a documented crash history, then typically the right turn on red would be prohibited. A cursory review of the crashes at this interse were 17 reported crashes and only one involved a vehicle making a right turn from westbound Main Street and in that incident the right turn vehicle had green. Based on this the restrict right turns on red.

Sincerely,

Steven J. Hamilton, PE, CPM

Division Traffic Engineer

Division Two

252 439 2816 office

NC Dept of Transportation

1037 W. H. Smith Blvd.

Greenville, NC 27834

cid:image002.png@01D67A3C.E24E0A40

Email correspondence to and from this address is subject to the

North Carolina Public Records Law and may be disclosed to third parties

Dr. Glenn E. Johnson, DCRC

459 Williamston Dr.

Winterville, NC 28590-9416

Cell # 252-902-9222

Home/Office # 252-565-8436

The unauthorized disclosure or interception of email is a federal crime. This email may contain information that is privileged, confidential, and exempt from disclosures under the law. If you are this email in error—any use, disclosure or copying of this email (and any attachments) is unauthorized—please notify the sender and immediately delete this e-mail and any copies of it from

Winterville Traffic Concern - Winterville Parkway & Vernon White.

Per our discussion at the Safe Communities Traffic c Safety Action Team meeting this week, we are concerned about pedestrian safety near the intersection of Main and Mill Streets as We would like to recommend a curb cutout/pedestrian refuge at the curb in front of the NC Driving School as cars parking along the curb block the view of pedestrians crossing Main Street.

Ben,

Steven J. Hamilton, PE, CPM

Division Traffic Engineer, Division Two

252 439 2816 office

mailto:shamilton@ncdot.gov

As a standard practice, we do not utilize convex mirrors at intersections for sight distance issues. There are a couple located state wide at stop sign controlled intersections, but parties such as municipalities or private citizens. Because this intersection is currently signalized there really should not be any reason that a mirror would be needed. If the issue traffic to make a right turn on red, and there is a documented crash history, then typically the right turn on red would be prohibited. A cursory review of the crashes at this intersection were 17 reported crashes and only one involved a vehicle making a right turn from westbound Main Street and in that incident the right turn vehicle had green. Based on this the restrict right turns on red.

Effects for Emergency Vehicles approaching the intersection, Perhaps a reevaluation is needed and or a look into Pre-Emtive device for Emergency Vehicle's

Traffic coming onto Mill Street from Winterville Parkway, then sudden stops for Vehicles turning left onto Vernon White.

Also, Traffic approaching Winterville Parkway from Mill Street, some not clearly does understand the traffic to go in the right direction.

Dr. Glenn E. Johnson, DCRC



Town of Winterville Town Council Agenda Abstract

Item Section: Consent Agenda

Meeting Date: December 9, 2024

Presenter: Donald Harvey, Town Clerk

Item to be Considered

Subject: Council Meeting Minutes.

Action Requested: Approval of Minutes.

Attachment: Draft Minutes of the Council meetings listed below.

Prepared By: Donald Harvey, Town Clerk Date: 11/28/2024

ABSTRACT ROUTING:

☑ TC: <u>12/3/2024</u> ☑ TM: <u>12/3/2024</u> ☑ Final: <u>tlp - 12/3/2024</u>

Supporting Documentation

Approval of the following set of Council Meeting Minutes:

November 4, 2024 Regular Meeting Minutes.

Budgetary Impact: NA.

Recommendation: Approval of Minutes.



WINTERVILLE TOWN COUNCIL MONDAY, NOVEMBER 4, 2024 – 6:00 PM REGULAR MEETING MINUTES

The Winterville Town Council met in a Regular Meeting on the above date at 6:00 PM in the Town Hall Assembly Room, with Mayor Richard E. Hines presiding. The following were present:

Richard E. Hines, Mayor Brandy Harrell, Mayor Pro Tem Shantel Hawkins, Councilwoman Johnny Moye, Councilman Veronica W. Roberson, Councilwoman Lisa Smith. Councilwoman Keen Lassiter, Town Attorney Terri L. Parker, Town Manager Anthony Bowers, Assistant Town Manager Chris Williams, Interim Police Chief David Moore, Fire Chief Cliff McGuffin, Public Works Director Ron Mills. Interim Electric Director Jessica Manning, Finance Director Evan Johnston, Building Inspector/Code Enforcement Officer Diane White, Parks and Recreation Director Stephen Penn, Planning and Economic Development Director Angela Fuller, Human Resource Director Donald Harvey, Town Clerk

CALL TO ORDER: Mayor Hines called the meeting to order.

INVOCATION: Councilwoman Roberson gave the Invocation.

PLEDGE OF ALLEGIANCE: Mayor Hines led everyone in the Pledge of Allegiance.

WELCOME: Mayor Hines welcomed the public.

ROLL CALL: All Present.

APPROVAL OF AGENDA:

Manager Parker noted an amendment to the Agenda including a Closed Session.

Motion made by Mayor Pro Tem Harrell and seconded by Councilwoman Hawkins to approve the amended agenda. Motion carried unanimously, 5-0.

PROCLAMATIONS: Town Clerk Harvey presented the following Proclamations:



PROCLAMATION Veterans Day

WHEREAS, our community has a continuing sense of gratitude to those who have given so much in the defense of the freedoms which we all continue to enjoy; and

WHEREAS, on this patriotic occasion, let us all commit ourselves to the great need of fostering a spirit of rededication to the ideals that have served as the foundation of this great country – "One nation, under God, indivisible, with liberty and justice for all."

WHEREAS, America has called on her men and women in uniform to protect our national security, to advance our national interests and to preserve our rights and freedoms; and

WHEREAS, on Veterans Day we recognize the men and women of our Armed Forces who have valiantly defended these values throughout our Nation's history; and

WHEREAS, on Veterans Day we also remember those whose sacrifice ended in permanent injury or death, yet their spirit remains in continued preservation of our freedoms and the promise of liberty established as an example for all oppressed persons of the world;

WHEREAS, in honor of these dedicated men and women, we pledge continued defense of our nation so that their sacrifice will stand before the entire world as a tribute to the spirit and determination of people dedicated to the principals of freedom and democracy.

NOW, THEREFORE, the Winterville Town Council does hereby proclaim November 11, 2024 as Veterans Day in the Town of Winterville, North Carolina and calls upon our citizens to observe this day with appropriate manners in honor of veterans, both living and deceased, who have served this country so willingly to preserve the principles of justice, freedom and democracy; to fly the flag; and let our veterans know we appreciate their great sacrifice.

IN WITNESS WHEREOF, I do set my hand, and cause the seal of Winterville to be affixed this 4th day of November 2024.

	Richard E. Hines, Mayor	
Attest:		
	Donald Harvey, Town Clerk	

2. International Volunteer Recognition Month.



PROCLAMATION INTERNATIONAL VOLUNTEER MONTH

WHEREAS, the town of Winterville recognizes the invaluable contributions of volunteers who selflessly dedicate their time, energy, and expertise to make our community and the world a better place; and

WHEREAS, International Volunteer Day, celebrated annually on December 5th, serves as a global observance to acknowledge the vital role by volunteers in addressing pressing social, economic, and environment challenges; and

WHEREAS, North Carolina has a strong history of improving lives, strengthen communities, and making our state a better place through volunteerism; and

WHEREAS, volunteers are the heart and soul of nonprofit organizations and work tirelessly towards enhancing the quality of life for our residents; and

WHEREAS, as we emerge from the challenges posed by the COVID-19 pandemic, the spirit of volunteerism has played a crucial role in aiding our recovery efforts, from supporting vaccination clinics to delivering essential supplies and exemplifying the resilience and compassion of our community; and

WHEREAS, the Town of Winterville remains committed to fostering a culture of volunteerism, recooking that together we can achieve remarkable feats and overcome the most pressing challenges facing our city and our world; and

NOW, THEREFORE, I, Richard E. Hines, Mayor of the Town of Winterville hereby proclaim the month of December 2024 as International Volunteer Month in Winterville, Pitt County, North Carolina and extend best wishes to all of our communities as we recognize and commend all volunteers.

IN WITNESS WHEREOF, I do set my hand, and cause the seal of Winterville to be affixed this 4th day of November 2024.

	Richard E. Hines, Mayor	
Attest:		
	Donald Harvey, Town Clerk	_

3. International Migrants Month.



PROCLAMATION

INTERNATIONAL MIGRANTS MONTH

WHEREAS, the Town of Winterville is home to a diverse and vibrant community of residents hailing from all corners of the world, who have contributed immeasurably to the cultural, economic, and social fabric of our city; and

WHEREAS, international migration has long been a driving force behind the growth and development of Winterville, enriching our community with a wealth of talent, skills, traditions, and perspectives that have made us stronger, more resilient, and more inclusive; and

WHEREAS, December 18th, marks International Migrants Day, a day recognized by the United Nations to celebrate the contributions of migrants worldwide and to reaffirm our commitment to the rights, dignity, and well-being of all migrants, regardless of their origin; and

WHEREAS, we believe that our town's strength lies in its diversity, and we are committed to fostering an environment of unity, understanding, and cooperation among all residents, regardless of their nationality, ethnicity, or race.

NOW, THEREFORE, I, Richard E. Hines, Mayor of the Town of Winterville hereby do hereby proclaim December 2024 as International Migrant Month, and encourage its celebration to all Winterville, North Carolina residents.

IN WITNESS WHEREOF, I do set my hand, and cause the seal of Winterville to be affixed this 4th day of November 2024.

	Richard E. Hines, Mayor	
ittest:		
	Donald Harvey, Town Clerk	

4. Pancreatic Cancer Day.



PROCLAMATION WORLD PANCREATIC CANCER DAY

WHEREAS, in 2024, an estimated 66,400 people will be diagnosed with pancreatic cancer, and 51,750 people will die from the disease; and.

WHEREAS, pancreatic cancer is one of the deadliest cancers, it is currently the 3rd leading cause of cancer-related death in the United States surpassing breast cancer; and,

WHEREAS, pancreatic cancer has the lowest five-year relative survival rate, at just 13 percent; and,

WHEREAS, when symptoms of pancreatic cancer present themselves, it is generally in later stages, and only 10 percent of pancreatic cancer patients are diagnosed when the disease is confined to their pancreas, and 87 percent of pancreatic cancer patients die within the first five years; and,

WHEREAS, approximately 1,638 deaths will occur in NC in 2024; and,

WHEREAS, pancreatic cancer is the seventh most common cause of cancer-related death across the world; and,

WHEREAS, the good health and well-being of the residents of Winterville are enhanced as a direct result of increased awareness about the symptoms and risks of pancreatic cancer, and research into early detection, causes, and effective treatments; and,

NOW, THEREFORE, I, Richard E. Hines, Mayor of the Town of Winterville hereby that the Town designates November 21, 2024 as World Pancreatic Cancer Day in Winterville.

IN WITNESS WHEREOF, I do set my hand, and cause the seal of Winterville to be affixed this 4th day of November 2024.

	Richard E. Hines, Mayor	
Attest:		
	Donald Harvey, Town Clerk	

PUBLIC COMMENT: Mayor Hines read the Public Comment Policy.

- 1. Steffen McGhee: Support for Farmstead.
- 2. Dr. Sharon McDonald Evans: Concerns about Corbella Family Venue treatment.
- 3. Nicole Bynum: Concerns about Corbella Family Venue treatment.
- 4. Brandy Daniels: Safety/Security and Corbella Issue.

CONSENT AGENDA:

Items included in the Consent Agenda:

- 1. Approval of the following sets of Council Meeting Minutes:
 - > September 9, 2024 Regular Meeting Minutes (correction of "stripping" to "stripping"); and
 - October 14, 2024 Regular Meeting Minutes.
- 2. Budget Amendment 2024-2025-3.
- 3. Southbrook Rezoning Schedule Public Hearing for December 9, 2024.
- 4. Southbrook Annexation Schedule Public Hearing for December 9, 2024.
- 5. Villa Grande Phase 3 Annexation Schedule Public Hearing for December 9, 2024.
- 6. Stormwater Ordinance Schedule Public Hearing for December 9, 2024.
- 7. NCDEQ Sewer CIP Resolution (24-R-111).

Motion made by Councilwoman Smith and seconded by Councilwoman Roberson to approve consent agenda with correction to September 9, 2024 Regular Meeting Minutes as follows: "1. Councilwoman Smith asked to look into the ordinance on street parking, Auxiliary Dwelling Unit language, and downtown improvements/maintenance including parking and striping." Motion carried unanimously, 5-0.

OLD BUSINESS:

1. Sutton Capital - Farmstead Utilities: Town Manager Parker explained and presented the subject.

Members from the Sutton Capital Group, LLC and their Attorney, Christian Porter requested a Meeting with Mayor Hines, Town Attorney Lassiter, and Town Manager Parker on September 4, 2024 after they had been made aware of the Council's decision on utility service at the August meeting. The Group requested how they might have an opportunity to present their "side" of the circumstances to Council and they were informed that they could do so at a Meeting if they requested. The request was made, and Sutton Capital Group will be speaking to Council to present their side pertaining to the utility service provision for Farmstead Subdivision.

Christian Porter and Scott Anderson spoke asking the Council to reconsider serving the Farmstead Development with water and sewer. Scott Anderson gave the presentation that follows:





FARMSTEAD | WINTERVILLE, NC

THEOVERVIEW







THE PLAN



CED suppresse sylverists.

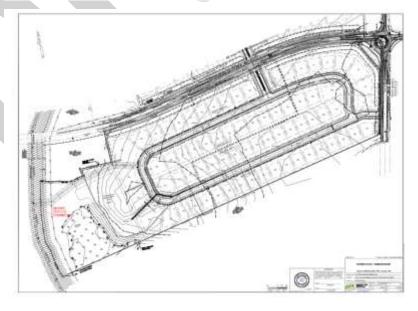
CD januarismum CD januarismum smonti



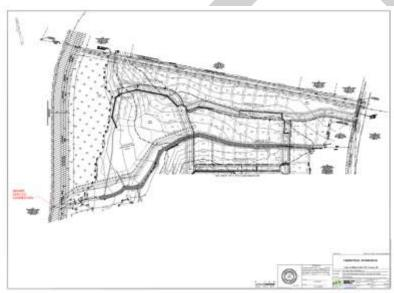
THE PARKS FAIL: | STEELINGS, BL.



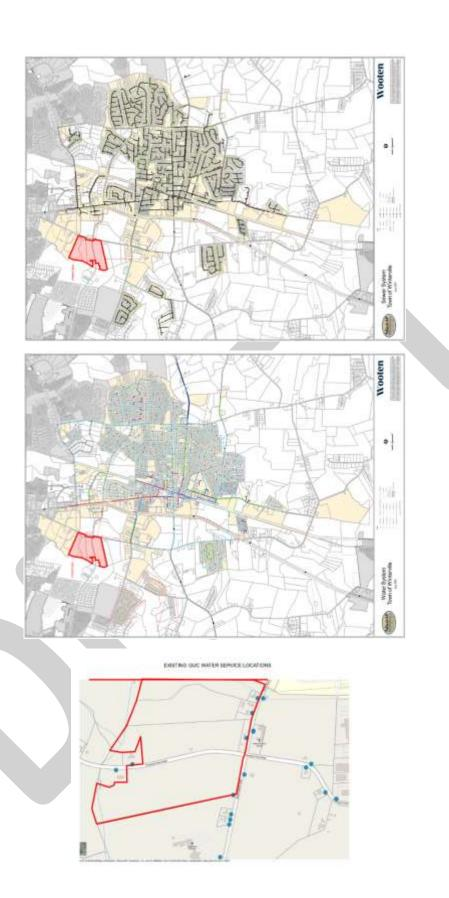


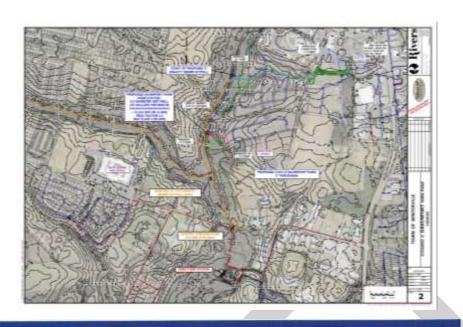














FROMETRS

PLANNERS

SURVEYOR

LANDSCAPE ARCHITECTS

en of Winterville, NC


Cenario 3: Duvesport Farm Planp Station & Force Moin PRELIMINARY OPINION OF PROBABLE COST FEBRUARY 2024 TOTAL PROJECT SUMMARY

tem			TOTAL PROSECT SO	ARREST LE	Unit				Alternate
No.	Stv.	Ung	Description		Price		Coat		Cost
1	1	25	Mobilization (3%)			5	106,000.00		
2	1	15	8' Wet Wet, 250 GPM Pumps, Piping, etc.			5	700,000.00		
2A	1	15	10' Wet Well, 500 GPM Pumps, Piping, etc.					\$	800,000.00
3	4,650	u	4-inch Porce Main	1	140.00	\$_	651,000.00		
SA.	4,650	UF.	8-inch Force Main	5_	180.00			1	857,000.0
4	260	CY	Additional Excivation along Hervest Will Lane	3_	50.00			1	13,000.0
5	60	CY	Additional Excavation from MH-E to Wet Well	1	50.00			5	1,000.0
6	- 4	EA.	Autometic Air Release Valve and Vault w/Vent (0'-6')	5	18,000.00	5_	72,000.00		
ź,	80	LF.	18" Steel Cining (lack & Bore)	5	1,000.00	5	80,000.00		
8	1	EA.	Tis-in to Existing Marrhole	8_	8,000.00	5_	8,000.00		
9	5,000	u.	Sit Fence	5_	6.50	5_	32,500.00		
til .	15	EA	Sitt Fende Outlet	1	280.00	5_	4,200.00		
11	40	CX	Stabilization Stone	5_	80.00	5_	3,200.00		
12	500	CA	Select Backfill	5_	50.00	5_	5,000.00		
13	4,000	us	Additional Ductile Iron Fittings	5_	10.00	8	40,000.00		
14	1	15	Testing Allowance	5_	10,000.00	5_	10,000.00		
			Estimated Sewer Cost				\$1,713,000.00	١.	\$2,015,500.00
	WATER				0000				Alterrate
No.	Stv.	Unit	Description		Price		Gost		Cost
15	2,900	1F	g" RUPVC/PVC Water Line		175.00				507,500.0
16	6,000	0	10" RUPVC/PVC Water Line	5	200.00				1,200,000.0
17	1	BA.	Tie-in to Bosting Water Main	-	8,000.00			*	24,000.0
18	2	EA	8" Gate Valve & Box	4	5,000.00				10,000.0
19	-	EA	10" Gate Valve & Box	4	7,500.00				30,000.0
26	2	EA	12" Gate Valve & Sco	3	5,000.00			8	18,000.0
25	300	1F	30" Steel Caring (lack & Bone)	5	1,200.00			5	120,000.0
22	200	57	Asphalt Perement Replacement	5	170.00			\$	34,000.0
23	5,000	LBS	Additional Ductile Iron Fittings	5	30.00			\$	50,000.0
	15		Estimated Water Cost						\$1,083,586.00
			Estimated Construction Cost			_	\$1,712,000.00		\$4,009,490.00
			Contingency (10%)			5	373,000.00		401,000.0
			Technical Services					1	500,000.0
			Total Estimated Project Cost				\$1,884,000,00		\$4,910,490.00

107.E. Second Street, Greenville, NC 27858 * PO Box 929. Greenville, NC 27835 * Phone: 252-752-4135 * Fox: 252-752-3974
NCBELS Lic. No. F-0334 www.rheersandestuciates.com NCBCLA Lic. No. C-312

Scenario: Farmstead Development (Figure 1)





nario 3: Devenped Fann Pump Station & Force Main PRELIMINARY OPINION OF PROBABLE COST FEBRUARY 2024 TOTAL PROJECT SUMMARY

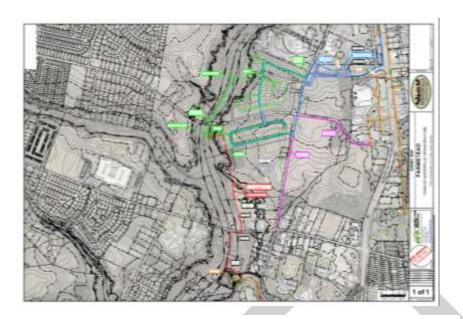
Section Price East Cast			TOTAL PROJECT 8	UMMARY					
1	en la ma	1000	Par Matter		3000000		Cost		
1 1.5 27 West West, 130 GPM Furnips, Plaing, etc. 5 700,000.00	mer seems	Sitta	ASSOCIATION		12000		5500		-
1	1	1 15	Mobilization (IN)			\$_	108,000.00		
\$ 4,550 UF 4-Inch Ferral Main	2	1 15	8' Wet Well, 150 GPW Furrips, Piping, etc.			5_	700,000.00		
## 4,255 UF B-inch Ferce Main	AS	1 15	10' Well Well, 500 GPM Fumps, Plaing, etc.					٤.,	801,000.00
## 256 CY Additional Excavation slong Harvest Mill Lane	3 4,65	0 LF	4-Inch Force Main	5_	140.00	\$_	651,000.00		
S	4,85	io LF	8-inch Ferce Main	*	180.00			5_	857,000.06
### ### ##############################	4	o cr	Additional Excavation along Harvest Mill Lane	5_	50.00			5	
S	5 6	e cv		5_	50.00			5_	5,000.40
B	6	4 EA	Automotic Air Rolesse Valve and Vault w/Vent (0'-5')	\$	18,000.00	5	72,000.00		
	2 8	ti di	18" Steel Casing (Lack & Bore)	9	1.000.00	5	80,000.00		
13 EA Sti Fence Outlet		1 EA	Tie in to Existing Manhole	\$	E,000.00	5_	8,000.00		
1	5,00	0 LF	Silt Fence	5_	4.50	\$_	52,500.00		
2 160 CY Select Backfe S 30.00 S 5,000.00 3 4,000 LBS Additional Ductile iron Pittings S 10.00 S 40,000.00 4 1 LS Testing Allowance S 30,000.00 S 10,000.00 4 1 LS Testing Allowance S 30,000.00 S 10,000.00 5 Estimated Sewer Cost	101	5 EA	Silt Fence Outlet	1_	290.00	5_	4,200.00		
1	11 4	g CY	Stabilization Stone	5_		-	5,200,00		
## 1 1.5 Testing Allowantes	12 10	o cv	Select Backfti	8_	30.00	5_	5,000.00		
### Estimated Sewer Cost ### 21,773,350.00 #\$2,673,000.00 ### Alternate ### ### ### ### ### ### ### ### ### #	13 4,00	O LES	Additional Ductile Iron Pittings	5_	10.00	5_	40,000.00		
### Alternate Mark Mark Description Print Series Serie	14	1 15	Texting Allowance	5_	10,000.00	5	10,000.00		
State Stat			Estimated Sewer Cost				\$1,713,900.00		\$2,015,900.00
State Stat		R			1200				V5120 5 1120
S	em Ma Dec	2444	Execution				Cost		
S	Bet Marie	mitte	The state of the s		22300		5605		
2	15 2,90	Ø LF	g" RIPVC/PVC Water Line	5_	175.00			5_	
2 FA 6" date Valve & Bise \$ 5,000.00 \$ 10,000.00 3 4 5A 10" date Valve & Bise \$ 7,500.00 \$ 30,000.00 3 2 5A 12" date Valve & Bise \$ 9,000.00 \$ 18,000.00 4 5A 10" date Valve & Bise \$ 9,000.00 \$ 18,000.00 5 10 10 10 10 10 10 6 1 10 10 10 10 7 200 5Y Alphat Paverment Replicament \$ 1,700.00 \$ 14,000.00 7 200 5Y Alphat Paverment Replicament \$ 1,700.00 \$ 14,000.00 8 10 10 10 10 9 10 10 10 10 10 10 10 10 10	15 6,00	0 LF	10" RJPVC/PVC Water Line	5_	200.00			F-	1,200,000.00
S	17	1 EA	Tie-in to Existing Water Main	*	8,000.00			5_	24,000.00
2 EA 12" Gare Valve & Box	18	2 FA	6" Gate Valve & Box	5_	5.000.00			5_	10,000.00
1 100 LF 30° Steel Casing (lack & hare) S 1,300 00 S 120,000.00 2 200 SY Alphatt Pavement Replacement S 1,700 00 S 14,000.00 3 5,000 LB Additional Quettle Iron Fittings S 10,000 S 50,000.00 Extimated Construction Cost \$1,773,866.00 \$4,084,600.00 Contingency (30%) S 173,000.00 S 401,000.00 Total Estimated Project Cost \$1,864,800.00 \$4,664,800.00 Total Estimated Project Cost \$1,864,800.00	19	4 EA	10" Gate Valve & Box	5_	7,500.00			5_	30,000.00
2 200 SY Alphatt Pawment Replacement S 170.00 S 34,000.00 3 3,000 LBS Additional Ductrie Iron Fittings S 10.00 S 50,000.00 Extimated Water Cost	NE	2 EA	12" Gate Velve & Box	\$	9,000.00			5	18,000.00
2 2,000 LBS Additional Cuertie Iron Fittings \$ 10.00 \$ 50,000.00	25	G LF	30" Steel Casing (Jack & Bore)	5	1,300.00			5_	120,000.00
Extimated Construction Cost \$1,000.00 \$4,000.00 \$4,000.00 \$4,000.00 \$4,000.00 \$5,000.0	72 20	O SY	Alphalt Pavernent Replacement	S	170.00			۶.,	34,000.00
Eatimated Construction Cost	25 5,00	o um	Additional Ductile Iron Filtings	8_	10.00			1	50,000.00
Contingency (30%) \$ 173,000.00 \$ 401,000.00 Technical Services \$ 500,000.00 Total Estimated Project Coal \$1,000.00 \$ 5,400,400.00			Estimated Water Cost					_	\$1,993,500.00
Technical Services \$ 500,000.00 Total Estimated Project Coal \$1,004,000.00 \$4,900,000.00			Extimuted Construction Cost			_	\$1,713,800.00		\$4,000,400.00
Total Estimated Project Coal \$1,804,800.00 \$4,800,405.00			Contingency (50%)			\$	171,000.00	5	401,000.00
			Technical Services					\$	500,000.00
Alternate Cost - Base Cost (Town's Cost) 53,525,599,00			Total Estimated Project Cost				\$1,004,000.00		\$4,910,400.00
			Alternate Cost - Base Cost (Town's Cost)						\$3,925,999.00

107 E. Second Street, Greenville, NC 27858 * PG Box 929, Greenville, NC 27835 * Phone: 252-752-4135 * Fax: 252-752-3974

www.fiversandassociafes.com

NOBELS LIE. No. F-0334

MC80LA Lic. No. C-312





Farmstead Off-Site Improvements

Revenues and Expenditures

November 4, 2024

Number of Lots Water		dopment One Time)	thly Fee / Home	Total	6,750 Gallons per Month	
179	5	250.00	\$ 34.81	\$ 6,231.44	Total Water Revenue per month	
				\$ 44,750.00	Development Fee	
Sewer						
179	\$	5.5	\$ 73.47	\$ 13,150.68	Total Sewer Revenue per month	
				\$ 277,335.44	Total Revenue year 1 with full build out	
				\$ 232,585.44	Total Revenue year 2+	

Number of Lots	* Water Cost from GUC		Sewer Cost per 1,000 gal from CMSD		Total	
	\$	126.84	5	3.50		
179		22 704 36		50.746.50 \$	73 450 86	Total Expenses per year**

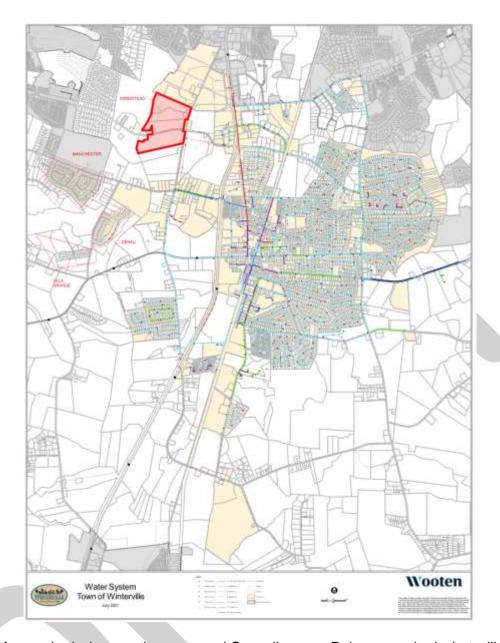
203,884.58 Net Total Year 1 159,134.58 Net Total Year 2+

\$ 2,500,000.00 **Total Water Infrastructure Cost** \$ 2,100,000.00 **Total Sewer Infrastructure Cost** \$ 4,600,000.00 **Total Infrastructure Cost**

Return Period 28.63 Years

^{*} Town currently has 4,415 meters according to the local water supply plan * Town budget is to purchase \$560,000 of water from GUC

^{**} Does not include any operation, maintenance, finance cost.



Councilman Moye asked what are the costs and Councilwoman Roberson asked what will the developer pay? Christian Porter cited the costs and method. Councilwoman Smith what is the other situation by territory. Mayor Pro Tem Harrell asked what is the environmental impact? Scott Anderson spoke to the gravity sewer to the low point along Swift Creek then pumped. Mayor Hines asked where the pump station would be built. Scott Anderson noted south of the bridge near Davenport Farm Road.

Christian Porter summarized GUC serving versus Winterville serving. Extra costs would most likely be put to the project out of the market. Public Works Director McGuffin said he was told when he came in 2022. Councilwoman Smith said did they do due diligence to make sure it would work. Councilwoman Hawkins said assumed GUC would serve. Scott Anderson said conversations with former staff and GUC to serve. Mayor Hines noted the Town could have filed an injunction. Town Attorney Lassiter said we did not file anything, and he would recommend Council take up the issue in closed session. Mayor Pro Tem Harrell asked when would a decision be made? Town Attorney Lassiter said at the discretion of the Council.

NEW BUSINESS:

1. Eli's Ridge Phase 5 Final Plat. Planning and Economic Development Director Penn presented:





Eli's Ridge Phase 5 Final Plat

- · Applicant: Stroud Engineering, PA.
- Location: Within the existing Eli's Ridge Subdivision, off of Worthington Road. Site at the end of Hunter Grace Drive.
- · Parcel Numbers: A portion of 84754.
- . Site Data: 14 New Lots; 5.51 Acres.
- . Zoning District: R-10.







Eli's Ridge Ph 5 - Final Plat

- · Staff Recommendation:
 - The Eli's Ridge Phase 5 Final Plat has received Technical Review Committee Approval & P&Z Approval (Unanimous).

Mayor Hines asked for any further discussion or any more questions. Hearing none what is Council's pleasure.

Motion made by Councilwoman Roberson and seconded by Mayor Pro Tem Harrell to approve the Eli's Ridge Phase 5 Final Plat. Motion carried unanimously, 5-0.

2. PEAK Energy Natural Gas Hedging Option Contract Amendment. Assistant Town Manager Bowers explained and commented.

The Town has two contracts for natural gas that is used to fuel the Kings Mountain Energy Plant. Carolina Power Partners operate the plant. The natural gas for this plant is purchased through contracts with PEAK Energy. These amendments will be applied to our two Natural Gas contracts that are currently in place with PEAK Energy. These amendments will allow the Town of Winterville to "Hedge" the gas markets in an attempt to protect the Town from extremely volatile movements in the natural gas market.

We will be allowed (2) hedges in the summer months and (3) hedges in the winter months. The theory is to lock in a gas rate for some point in time in the future. For example, if we feel like natural gas prices are going to go up to \$30 per dekatherm then we may agree to purchase a certain amount of gas at a rate of \$25 per dekatherm. The timing of the transaction is critical. You will have to decide way in advance of the sell date. If you wanted to hedge for the month of December when the demand is the highest, you will most likely make that purchase in July or August prior. This is a tool that the town will not use often but is good to have available to as an option with the natural gas markets become unstable.

Town Manager Parker noted that we will not hedge our entire amount.

Mayor Hines asked for any further discussion or any more questions. Hearing none what is Council's pleasure.

Motion made by Councilwoman Smith and seconded by Mayor Pro Tem Harrell to approve PEAK Energy Natural Gas Hedging Option Contract Amendment pending review by Town Attorney Lassiter.

Councilman Moye asked if before we hedge, will it come back to Council. Assistant Town Manager Bowers said absolutely it would.

Motion carried unanimously, 5-0.

3. Replacement of Councilwoman Roberson as representative on Mid-East Commission. Town Manager Parker explained and commented.

Mayor Hines said we appreciates her service and commitment. Councilwoman Roberson said she feels the importance of membership in the Mid-East Commission. Town Manager Parker said it is on the agenda, however no action is required tonight. Mayor Hines mentioned what we spend on Mid-East and should we reconsider membership.

OTHER AGENDA ITEMS:

1. Update on Request for Boyd Street and Mill Street Signalization. (Councilwoman Hawkins).

Councilwoman Hawkins commented on motion passed last month and wanting an update. Assistant Town Manager Bowers said NCDOT received request and will take 4-6 weeks for a conclusion to evaluate factors and costs of the stated options. Councilwoman Hawkins noted the sum up the

response. July minutes nixed all way stop. Assistant Town Manager Bowers we could request something else, or additional options. Mayor Hines said with the western part of state issues, all projects are being pushed back. Assistant Town Manager Bowers noted flashing lights could move solution forward the quickest. Councilman Moye what is the price quote, price is a drop in the bucket to a signal light.

Town Manager Parker said if we pay for this one, NCDOT may expect us to do others. Councilman Moye said when construction starts on Old Tar Road, traffic all come this way. Need to look at an improvement. Mayor Hines said other costs will increase as related expenses are added. Assistant Town Manager Bowers noted we are on their timeline. Councilwoman Roberson asked how the speed signs are powered. Police Chief Williams said presently battery, could be solar adapted. Councilwoman Hawkins said the traffic is heavy, request NCDOT, and hopefully they will get back quickly. Assistant Town Manager Bowers noted a new request requires additional studies.

Mayor Hines asked for any further discussion or any more questions. Hearing none what is Council's pleasure.

Motion made by Councilwoman Smith and seconded by Councilwoman Hawkins to approve Flashing red beacons in the interim awaiting an additional decision. Motion carried unanimously, 5-0.

2. Emergency Preparation Plans. (Councilwoman Hawkins).

Councilwoman Hawkins questioned Town's plans in relation to the western issue and changing climate. What do we do? Councilwoman Roberson said she took a special class on NIMS. Fire Chief Moore noted classes are set-up for taking, can take some online. Councilwoman Hawkins said if a catastrophe is coming, what can the citizens do. Fire Chief Moore said County handles the base of operations. Town Manager Parker said EOC is set to open whenever it is needed. Councilwoman Hawkins asked when can course be reactivated and setup. Fire Chief Moore said will take some time and will look into the needs. Councilwoman Hawkins noted the new Town App can be utilized. Town Manager Parker said the GOGov; Winterville at Work, goes life Friday, November 8th. All Call has more obstacles, still working. Councilwoman Hawkins said it is excellent in bringing it available to citizens

ITEMS FOR FUTURE AGENDA/FUTURE WORK SESSIONS:

Town Manager Parker said the Recycling Town Hall Meeting is being set up and we are working to find a date for the Electric Rate Study.

Motion made by Councilwoman Smith and seconded by Councilman Moye to approve the North Winterville Cemetery Sign as presented by Staff. Motion carried unanimously, 5-0.

ANNOUNCEMENTS: Town Clerk Harvey gave the following announcements:

- 2024 General Election: Tuesday, November 5, 2024 Community Room and Operation Center Training Room.
- Veteran's Day Holiday Town Offices Closed: Monday, November 11, 2024.
- Coffee with a Cop: Friday, November 15, 2024; 9:00 am 10:30 am Cooper's Cup.
- Planning and Zoning Board Meeting: Monday, November 18, 2024 @ 7:00 pm Town Hall Assembly Room.
- Board of Adjustment Meeting: Tuesday, November 19, 2024 @ 7:00 pm Town Hall Assembly Room.
- Recreation Advisory Board: Tuesday, November 26, 2024 @ 6:30 pm Operation Center.

- December Agenda Abstracts Due: Wednesday, November 27, 2024.
- Thanksgiving Holidays Town Offices Closed: Thursday, November 28, 2024 and Friday, November 29, 2024.
- Agenda Review Meeting: Thursday, December 5, 2024 @4:00 pm Town Hall Executive Conference Room.
- Town Christmas Party: Thursday, December 5, 2024 @6:00 pm Cotton Barn.
- Regular Town Council Meeting: Monday, December 9, 2024 @ 6:00 pm Town Hall Assembly Room.

REPORTS FROM THE TOWN ATTORNEY, MAYOR, AND TOWN COUNCIL, AND TOWN MANAGER:

Attorney Lassiter: None, Closed session

Councilwoman Smith: Thanks for all that came out. Thanks to the Chamber and Fright Fest.

Councilwoman Roberson: Go out and Vote and Thanksgiving Dinner at Mt. Shiloh.

Mayor Pro Tem Harrell: Thanks to staff, everyone deserves another chance, your voice matters, be collaborative.

Councilwoman Hawkins: The people are at the top of the organization, you have a voice, presence is important. Questions are not continuous they are for information. Celebrate for Veterans Day. Vote for today and those that will come behind us.

Councilman Moye: Thanks for coming out and voicing concerns. We strive to do better. Have a WONDERFUL Thanksgiving.

Manager Parker: No comment.

Mayor Hines: Thanks for those that have come out to speak and listen. Come out all the time to look and see.

Motion made by Councilwoman Hawkins and seconded by Councilman Moye to go into Closed Session NCGS § 143-318.11. (3) To establish, or to instruct the public body's staff or negotiating agents concerning the position to be taken by or on behalf of the public body in negotiating (i) the price and other material terms of a contract or proposed contract for the acquisition of real property by purchase, option, exchange, or lease; or (ii) the amount of compensation and other material terms of an employment contract or proposed employment contract. Motion carried unanimously, 5-0.

Entered into Closed Session at 7:58 pm.

CLOSED SESSION:

Motion made by Councilwoman Smith and seconded by Mayor Pro Tem Harrell to return to Open Session. Motion carried unanimously, 5-0. Returned to Open Session at 10:34 pm.

Mayor Hines issued the following statement on the Bynum/Corbella's Social House case: "To the citizens, as we navigate through these times together, let us remember the strength found in our collective and calm resolve. Our Town is a community and together we stand resilient and ready to face these challenges with grace and harmony."

Town Attorney Lassiter issued the following statement on the Bynum/Corbella's Social House case: "As there is currently an appeal before a state agency (ABC Commission) regarding a denial by the ABC Commission of an alcohol permit application for Corbella's and also due to Police Chief Chris Williams being subpoenaed by the State to testify at this appeal, the Town believes it must allow this legal process to move forward to its ultimate conclusion. Once that appeal is heard on December 17, 2024, the ABC Commission will decide on the status on Mr. Bynum's alcohol permit application."


Mayor Hines noted that the Town will serve utilities to the Farmstead project.

ADJOURN:

Motion made by Councilwoman Roberson and seconded by Mayor Pro Tem Harrell to adjourn the meeting. Motion carried unanimously, 5-0. Meeting adjourned at 10:42 pm.

Adopted this the 9th day of December 2024.

	Richard E. Hines, Mayor
ATTEST:	
Donald Harvey, Town Clerk	



Town of Winterville Town Council Agenda Abstract

Item Section: Consent Agenda

Meeting Date: December 9, 2024

Presenter: Donald Harvey, Town Clerk

Item to be Considered

Subject: 2025 Council Meeting and Budget Calendars.

Action Requested: Approval of Calendars.

Attachment: Draft Calendars Listed below.

Prepared By: Donald Harvey, Town Clerk Date: 12/5/2022

ABSTRACT ROUTING:

☑ TC: <u>12/5/2022</u> ☑ TM: <u>12/4/2024</u> ☑ Final: <u>tlp - 12/4/2024</u>

Supporting Documentation

Approval of the following 2025 Calendars:

- Council Meeting Calendar; and
- > Agenda Review Calendar; and
- Budget Calendar.

Budgetary Impact: NA.

Recommendation: Staff recommends approval of the 2025 Calendars.



TOWN COUNCIL 2025 REGULAR MEETING CALENDAR

DATE	DESCRIPTION	TIME	LOCATION
Monday, January 13, 2025	Regular Council Meeting	6:00 pm	THAR
Monday, February 10, 2025	Regular Council Meeting	6:00 pm	THAR
Monday, March 10, 2025	Regular Council Meeting	6:00 pm	THAR
Monday, April 14, 2025	Regular Council Meeting	6:00 pm	THAR
Monday, May 12, 2025	Regular Council Meeting	6:00 pm	THAR
Monday, June 9, 2025	Regular Council Meeting	6:00 pm	THAR
Monday, July 14, 2025	NO MEETING	NA	NA
Monday, August 11, 2025	Regular Council Meeting	6:00 pm	THAR
Monday, September 8, 2025	Regular Council Meeting	6:00 pm	THAR
Monday, October 13, 2025	Regular Council Meeting	6:00 pm	THAR
Monday, November 10, 2025	Regular Council Meeting	6:00 pm	THAR
Monday, December 8, 2025	Regular Council Meeting	6:00 pm	THAR

THAR: Town Hall Assembly Room 2571 Railroad Street Winterville, NC 28590

Adopted by Town Council - 12/9/2024



TOWN COUNCIL 2025 AGENDA REVIEW MEETINGS

DATE	DESCRIPTION	TIME	LOCATION
Thursday, January 9, 2025	Agenda Review Meeting	4:00 pm	THECR
Thursday, February 6, 2025	Agenda Review Meeting	4:00 pm	THECR
Thursday, March 6, 2025	Agenda Review Meeting	4:00 pm	THECR
Thursday, April 10, 2025	Agenda Review Meeting	4:00 pm	THECR
Thursday, May 8, 2025	Agenda Review Meeting	4:00 pm	THECR
Thursday, June 5, 2025	Agenda Review Meeting	4:00 pm	THECR
Thursday, July 10, 2025	NO MEETING	NA	NA
Thursday, August 7, 2025	Agenda Review Meeting	4:00 pm	THECR
Thursday, September 4, 2025	Agenda Review Meeting	4:00 pm	THECR
Thursday, October 9, 2025	Agenda Review Meeting	4:00 pm	THECR
Thursday, November 6, 2025	Agenda Review Meeting	4:00 pm	THECR
Thursday, December 4, 2025	Agenda Review Meeting	4:00 pm	THECR

THECR: Town Hall Executive Conference Room 2571 Railroad Street Winterville, NC 28590



TOWN OF WINTERVILLE FY 2025-2026 BUDGET CALENDAR

DATE	DESCRIPTION	TIME	LOCATION
Tuesday, January 28, 2025	Town Council Vision Setting Meeting – Part 1	5:30 pm	THECR
Tuesday, February 4, 2025	Town Council Vision Setting Meeting – Part 2 (TENTATIVE)	5:30 pm	THECR
Monday, February 17, 2025	Distribution of Budget Worksheets to Management Team	NA	TMGR OFFICE
Monday, March 31, 2025	Management Team Recommendations Due	5:00 pm	TMGR OFFICE
Monday, May 5, 2025	Town Council & Manager Progress Meeting	6:00 pm	THECR
May 6-9, 2025	Manager Review with Management Team	NA	TMGR OFFICE
Monday, May 19, 2025	Hand delivery of the Recommended Budget	NA	NA
Tuesday, May 20, 2025	Town Council Budget Work Session #1	6:00 pm	THAR
Wednesday, May 21, 2025	Town Council Budget Work Session #2	6:00 pm	THAR
Tuesday, May 27, 2025	Town Council Budget Work Session #3 (TENTATIVE)	6:00 pm	THAR
Monday, June 2, 2025	Public Hearing	6:00 pm	THAR
Monday, June 9, 2025	Adoption of the FY 2025-2026 Budget Ordinance	6:00 pm	THAR
Tuesday, July 1, 2025	Fiscal Year Begins	NA	NA

THAR:

Town Hall Assembly Room 2571 Railroad Street Winterville, NC 28590

THECR:

Executive Conference Room 2571 Railroad Street Winterville, NC 28590


TMGR Office

Town Manager's Office 2571 Railroad Street Winterville, NC 28590

DEPOT:

Winterville Train Depot Railroad Street Winterville, NC 28590

Approved by Town Council - 12/9/2024 Please NOTE the times of the meetings vary.



Town of Winterville Town Council Agenda Abstract

Item Section: Consent Agenda

Meeting Date: November 4, 2024

Presenter: Jessica Manning, Finance Director

Item to be Considered

Subject: Release and Refund of Taxes.

Action Requested: Approval of Release and Refund of the Taxes.

Attachment: Listing of owner's due releases and refunds.

Prepared By: Jessica Manning, Finance Director Date: 10/23/2024

ABSTRACT ROUTING:

☑ TC: 10/28/2024 ☑ TM: 12/4/2024 ☑ Final: tlp - 12/4/2024

Supporting Documentation

In general, tax refunds do not have a budgetary impact on the Town due to the fact that payments have been received twice for the same property. The total refunds are in the amount of \$36,244.82 and the total amount of releases are \$2,821.02.

The Town Council has approved a resolution authorizing the Finance Officer to be able to approve the request for releases and refunds in amounts less than \$100.00 dollars.

Please see the attached information as submitted by the Tax Collector.

Budgetary Impact: None, as we will not amend the budget due to the small amount of releases.

Recommendation: Staff recommends Council approve the the releases and refunds.

Town of Winterville Tax Refunds and Releases November 22, 2024


Real Property Tax Retuilus					
Name	Year	Parcel	Date	Amount	Reason
BILL CLARK HOMES	2024	87070	08/01/2024	\$53.46	OVER PYMT
CURL, JESSIE & MICHELLE	2024	63270	08/01/2024	\$68.55	OVER PYMT
JACKSON, PATRICIA A.	2024	84240	08/01/2024	\$107.52	OVER PYMT
ADAMS HOMES AEC LLC	2024	89040	08/07/2024	\$1,133.73	OVER PYMT
SEAMAN, ALINE	2024	59813	09/27/2024	\$83.02	OVER PYMT
JUMONVILLE, SUSAN D	2024	56053	11/22/2024	\$984.06	OVER PYMT
CLAIR JR, DANA LEE	2024	69604	11/22/2024	\$202.50	OVER PYMT
FORBES, DIANNE M	2024	69637	11/22/2024	\$1,413.82	OVER PYMT
BELL, TAMMIE	2024	66091	11/22/2024	\$1,038.76	OVER PYMT
MATA, JOSE	2024	44372	11/22/2024	\$967.49	OVER PYMT
ADAMS HOMES AEC LLC	2024	89057	11/22/2024	\$157.50	OVER PYMT
POPURI, SRIKANTH	2024	67296	11/22/2024	\$1,898.99	OVER PYMT
WILKES, JESSIE S	2024	84015	11/22/2024	\$1,237.95	OVER PYMT
LACOV, SEAN	2024	68380	11/22/2024	\$255.27	OVER PYMT
MILLS, SAMMY	2024	79211	11/22/2024	\$1,462.71	OVER PYMT
SIEMENS, JOHN	2024	68236	11/22/2024	\$1,127.19	OVER PYMT
ROBERSON, JENNIFER	2024	68441	11/22/2024	\$1,102.84	OVER PYMT
LAFEVERS, STEVEN J	2024	68471	11/22/2024	\$2,183.91	OVER PYMT
ADAMS HOMES AEC LLC	2024	89035	11/22/2024	\$157.50	OVER PYMT
ADAMS HOMES AEC LLC	2024	89036	11/22/2024	\$157.50	OVER PYMT
ADAMS HOMES AEC LLC	2024	89060	11/22/2024	\$157.50	OVER PYMT
MABRY, RICHARD E/FLORENCE	2024	86161	11/22/2024	\$1,726.14	OVER PYMT
VINCENT, MARY H	2024	32089	11/22/2024	\$327.45	OVER PYMT
HENNING, ROBERT	2024	89048	11/22/2024	\$1,616.31	OVER PYMT
MCCARREN, NARGES/HUGO RIZO	2024	66007	11/22/2024	\$747.15	OVER PYMT
KING	2024	55144	11/22/2024	\$1,610.85	OVER PYMT
GIZZARD, LAWRENCE	2024	56041	11/22/2024	\$991.20	OVER PYMT
BRAVO GARCIA, SARAH BETH	2024	69577	11/22/2024	\$1,690.64	OVER PYMT
ARMSTRONG III, CLYDE HENRY	2024	79194	11/22/2024	\$1,847.82	OVER PYMT
HERAMAIN, DORIS GRACE	2024	89047	11/22/2024	\$157.50	OVER PYMT
ADAMS HOMES AEC LLC	2024	89059	11/22/2024	\$157.50	OVER PYMT
WHITEHURST, JAMES	2024	26548	11/22/2024	\$140.00	OVER PYMT
CURL, JESSIE & MICHELLE	2024	63270	11/22/2024	\$1,233.77	OVER PYMT
BUTLER, DUNCAN & HUGHS, CHASE	2024	64616	11/22/2024	\$1,438.52	OVER PYMT
EVERETT, SETH	2024	68482	11/22/2024	\$1,756.22	OVER PYMT
STRONG, LINWOOD	2024	73228	11/22/2024	\$1,339.98	OVER PYMT
NELSON, RANY	2024	82597	11/22/2024	\$1,607.50	OVER PYMT
HUNTER, JOHNATHA	2024	82648	11/22/2024	\$1,182.83	OVER PYMT
RAY, CARISSA	2024	19241	11/22/2024	\$721.67	OVER PYMT
-			Total	\$36.244.82	

Total \$36,244.82

Personal Property Refunds					
Name	Year	Account	Date	Refund	
			Total	\$0.00	
Real Property Releases					
Name	Year	Parcel	Date	Released	
DAVIS, DELAFAYETTE	2024	19848	08/19/2024	\$323.19	PER CO.
SETZER, CHADWICK E	2024	64654	08/22/2024	\$166.95	PER CO.
COBB, PATRICIA WORTHINGTON	2024	13885	08/22/2024	\$212.00	PER CO.
VINCENT, SAMUEL	2024	32089	09/03/2024	\$327.45	PER CO.
SEAMAN, ALINE	2024	59813	09/27/2024	\$83.02	PER CO.
EVERETT JR., SETH LEEE	2024	68482	09/27/2024	\$73.93	PER CO.
SMITH, LEVI C	2024	24469	09/27/2024	\$105.88	PER CO.
KEELING, JEFFREY ALAN	2024	44388	09/27/2024	\$116.65	PER CO.
GILLESPIE, VENETIA	2024	10755	09/30/2024	\$314.37	PER CO.
CLAIR JR, DANA LEE	2024	69604	10/07/2024	\$202.50	PER CO.
ARGUDIN, CARMEN	2024	70736	10/07/2024	\$381.00	PER CO.
TUCKER, MICHAEL LELAND & KRISTI	2024	22860	10/23/2024	\$113.26	PER CO.
TUCKER, B LELAND & GAIL ESTATE	2024	26556	10/23/2024	\$25.89	PER CO.
LACOV, SEAN	2024	68380	10/23/2024	\$255.27	PER CO.
			Total	\$2,701.36	
Personal Property Releases					
Name	Year	Account	Date	Released	Reason
TORREY, TROY DANA	2024	0001078382	08/07/2024	119.66	Per Co.
			Total	\$119.66	
Total Refunds	39		\$36,244.82		
Total Releases	15		\$2,821.02		

The Release (G.S. 105-381 or 382), Corrections (G.S. 105-325), or Refunds (G.S. 105-381 or 382) of tax bills outlined above are approved by The Town of Winterville Council.

	January 9, 2024
Richard E. Hines, Mayor	Date Approved



Town of Winterville Town Council Agenda Abstract

Item Section: Consent Agenda

Meeting Date: December 9, 2024

Presenter: Jessica Manning, Finance Director

Item to be Considered

Subject: Budget Amendment 2024-2025-4.

Action Requested: Approval of Budget Amendment.

Attachment: Budget Amendment.

Prepared By: Jessica Manning, Finance Director Date: 11/25/2024

ABSTRACT ROUTING:

☑ TC: <u>12/3/2024</u> ☑ TM: <u>12/3/2024</u> ☑ Final: <u>tlp - 12/3/2024</u>

Supporting Documentation

This is the fourth budget amendment for the 2024-2025 Fiscal Year.

This budget amendment addresses the need to increase the budget by \$843,000 to cover the purchase of 11.5 acres of land to be used for the addition of operation capacity as well as potential recreational space. The Public Buildings Capital Outlay account and the Fund Balance account will be increased by \$843,000, with plans to finance the land at a later date.

Budgetary Impact: The total budget amendment will increase the budget in the amount of \$843,000.

Recommendation: Staff recommends Council approve the amendment.

BUDGET ORDINANCE AMENDMENT 2024 - 2025 - 4

BE IT ORDAINED by the Governing Board of the Town of Winterville, that the following amendment be made to the annual budget ordinance for the fiscal year ending June 30, 2025:

SECTION 1. Revenues are to be changed as follows:

LINE ITEM DESCRIPTION	Fund	Account		Inc	crease	Decrea	ise
Fund Balance Appropriation	General	10-0000-00	3831	\$	843,000		
Total				\$	843 000	\$	-

SECTION 2. Appropriations are to be changed as follows:

LINE ITEM DESCRIPTION	Fund	Department	Account			Increase	Decrease
Capital Outlay	General	Public Buildings	10-4260-00	7150	\$	843,000	
Total	•	-	•	•	¢	042 000	¢

Total \$ 843,000 \$ -

Adopted the 9th day of December 2024.	
Richard E. Hines, Mayor	
Donald Harvey, Town Clerk	



Town of Winterville Town Council Agenda Abstract

Item Section: Consent Agenda

Meeting Date: December 9, 2024

Presenter: Stephen Penn, Planning and Economic Development Director

Item to be Considered

Subject: Copper Creek Phase 3 Annexation.

Action Requested: Direct Town Clerk to Investigate Sufficiency of Annexation Petition.

Attachment: Annexation Petition, Annexation Map, & Legal Description.

Prepared By: Stephen Penn, Planning and Economic Development Director Date: 11/25/2024

ABSTRACT ROUTING:

☑ TC: <u>12/3/2024</u> ☑ TM: <u>12/3/2024</u> ☑ Final: <u>tlp - 12/3/2024</u>

Supporting Documentation

Applicant: Terra Ventures Group, LLC; Manager Ashley Elks.

Location: Reedy Branch Road, North of Copper Creek Section 1 and East of Copper Creek

Section 2.

Parcel Numbers: 80600.

Site Data: 12.80 acres.

Zoning District: R-12.5.

Staff Analysis:

Copper Creek Section 3 is an R-12.5 zoned parcel on Reedy Branch Road. The owner of the site would like to annex into the Town of Winterville's Corporate Limits.

Anticipated Annexation Schedule:

12/9/24: Direct Town Clerk To Investigate Sufficiency.

1/13/25: Schedule Public Hearing.

2/10/2025: Hold Public Hearing.

Budgetary Impact: TBD.

Recommendation: Direct Town Clerk to Investigate Sufficiency of Annexation Petition.

PETITION REQUESTING ANNEXATION

We the undersigned owners of real property respectfully requested that

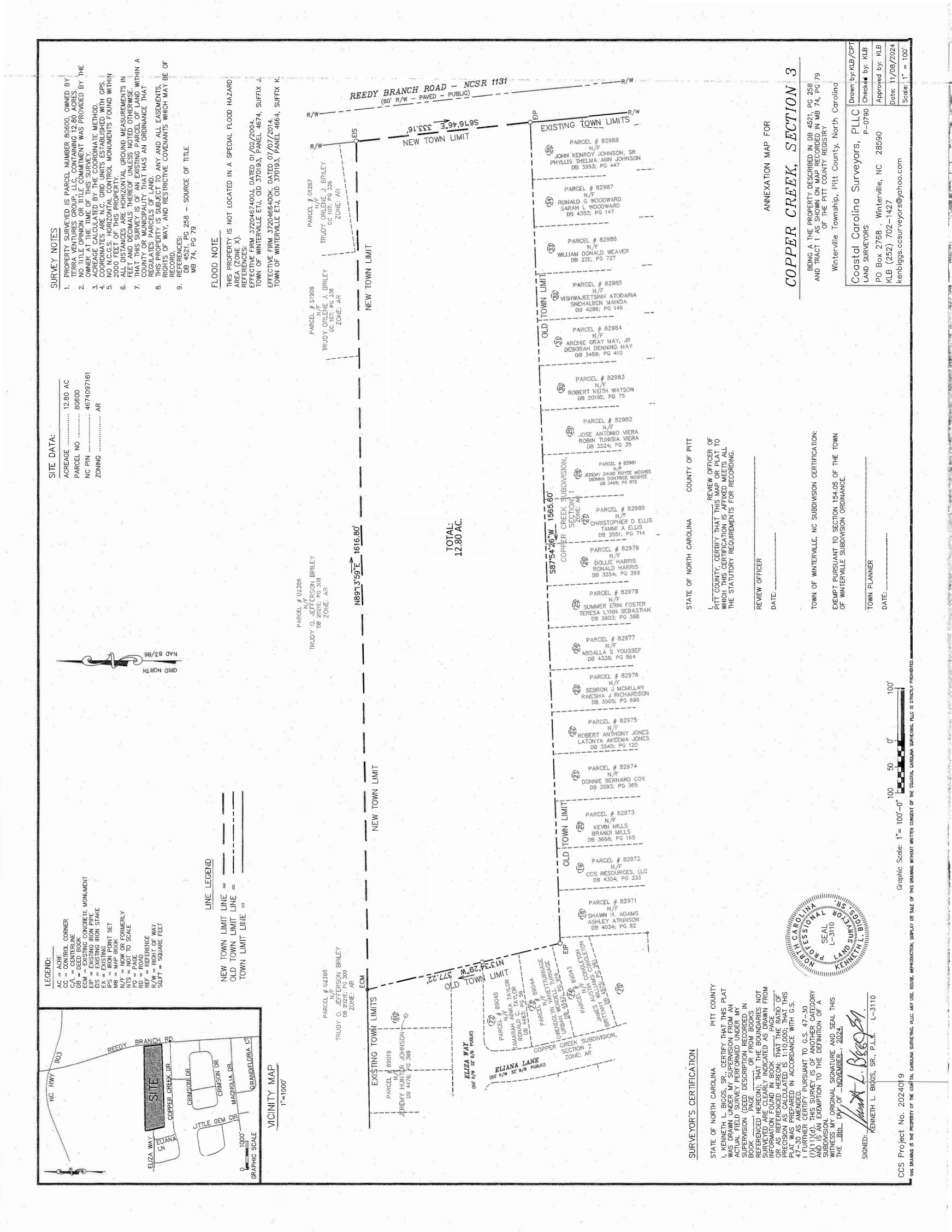
To the Mayor and Town Council of the Town of Winterville:

• All owners of the property must sign.

the area described in Paragraph 2 below be annexed to the Town of Winterville.

Date: __///3/24

The area to be annexed is contiguous to the Town of Winterville and the boundaries of such territory are as follows:						
<u>Description</u>						
COPPER CREEK, SECTION 3 BEING THE PROPERTY DESCRIBED IN DB 4521, PG 258 AND TRACT 1 AS SHOWN ON MAP RECORDED IN MB 74, PG 79 OF THE PITT COUNTY REGISTRY Winterville Township, Pitt County, North Carolina						
Name By Ashley Elles Marage Address 1645 & Arlington Blod Swite C. Signature Signature						
Name Address						
Name Address	1					



Metes and Bounds Report Client: Terra Ventures Group, LLC

Project Name: Copper Creek Phase 3

Report Date: 11/8/2024 9:32:15 PM

Prepared by: Marie Peedin, PE

Metes and Bounds description Tax Parcel 80600

Beginning at a point whose Northing is 647564.369 and whose Easting is 2471875.607; said point being a point on the western right of way line of Reedy Branch Road, thence

N 6-16-46.00 W a distance of 333.16; thence

S 89-13-59.00 W a distance of 1616.80 ;thence

S 13-34-29.00 E a distance of 377.22; thence

N 87-54-26.00 E a distance of 1565.60 to the point of beginning.

Total area of tract is 12.80 ac.



Town of Winterville Town Council Agenda Abstract

Item Section: Consent Agenda

Meeting Date: December 9, 2024

Presenter: Stephen Penn, Planning and Economic Development Director

Item to be Considered

Subject: Hunsucker Rezoning.

Action Requested: Schedule Rezoning Public Hearing for January 13, 2025.

Attachment: Rezoning Application(s); Rezoning Map; Metes and Bounds Description; Staff Report; Planning

and Zoning Reasonableness and Consistency Statement

Prepared By: Stephen Penn, Planning and Economic Development Director Date: 11/25/2024

ABSTRACT ROUTING:

Supporting Documentation

Applicant: Linwood Stroud and Matthew Hunsucker.

Location: Reedy Branch Road (Roughly 415' to the east of Davie Street along Reedy Branch Rd.).

Parcel Numbers: 11644.

Site Data: 41.33 Acres.

Current Zoning District: Agricultural Residential (AR).

Proposed Zoning District: R-10 Conditional District (CD): Condition is that 10% of the area will remain

Open Area/Space when developed.

Comprehensive Plan/Future Land Use Plan Character Area: Suburban Residential Character Area.

Staff Analysis:

The 41.33-acre property is currently vacant and farmed land. The surrounding uses are dominated by single-family detached homes and agricultural land. The Comprehensive Land Use Plan designates this area as "Suburban Residential Character Area" and supports an R 10 Rezoning with the condition that a minimum of 10% of the land is to remain "open space".

Therefore, the rezoning request is consistent with the intent and purpose of the Comprehensive Land Use Plan, the Future Land Use Map and is compatible with the existing development and trends in the surrounding area.

<u>Planning and Zoning Recommendation:</u> Planning and Zoning recommended approval at their 11/18/24 Meeting. (5-1). Planning and Zoning's Consistency and reasonableness statement is attached.

Budgetary Impact: TBD.

Recommendation: Schedule Public Hearing for January 13, 2025 Town Council Meeting.



REZONING APPLICATION TOWN OF WINTERVILLE

2571 Railroad Steet P O Box 1459 Winterville, NC 28590 Phone: (252) 756-2221

Staff U	J se Only
Appl. #	

OWNERSHIP INFORMATION:

Applicant: Linwood Stroud (agent) and Matthew Hunsucker (agent)
Address: 107-B Commerce St, Greenville, NC, 27858 and 1210 Ballyhask Pl, Raleigh, NC 27607
Phone #: 252-756-9352 and 404-386-1488
Owner: Wayland A Hunsucker and Sue Ellen Bridgers, Trustee of Bridgers Family Irrevocable Trust
Address: PO Box 1896, Winterville, NC 28590
Phone #:
PROPERTY INFORMATION
Parcel #: <u>11644</u>
Current Land Use: Agricultural
Location of Property: <u>Ingress off of Reedy Branch Rd west of and adjacent to 6083 Reedy Branch Rd</u>
ZONING REQUEST
Existing Zoning:AR Requested Zoning: _R-10 with 10% open area
Reason for zoning change: Following Winterville's Comprehensive Land Use Plan (adopted October
14, 2019) and to match the adjacent northern subdivision zoning of R-10

This application shall be accompanied by the following items:

- A map drawn to a scale of not less than 400 feet to the inch and not more than 20 feet to the inch showing the land covered by the proposed amendment;
- A legal description of the property;
- A list of the names and addresses of all owners of property involved in the map change and all adjoining property owners as shown on County tax records;
- A filing fee according to a regularly adopted Fee Schedule of the Town.

I, <u>Sue Ellen Bridgers, Trustee of Bridgers Family Irrevocable Trust</u> , being the Owner or Agent (if Agent, complete
section below) request that the attached rezoning request be placed on the agenda of the Planning and Zoning
Board meeting scheduled for 11 / 18 / 2024.
I understand that failure to address any item in the zoning amendment application requirements of the zoning ordinance my result in the rezoning request not meeting the minimum submission requirements and will be returned to me for revision and resubmission at the next regular review cycle.
• All owners of the property must sign the application.
Signature 8. 28. 2024 Date
NOTE: AGENTS ACTING ON BEHALF OF THE PROPERTY OWNER MUST HAVE A NOTARIZED STATEMENT FROM THE PROPERTY OWNER GIVING THEM THE AUTHORITY TO ACT ON THE OWNER'S BEHALF.
• All owners of the property must sign the application. (see attached second signature page)
I, <u>Sue Ellen Bridgers, Trustee of Bridgers Family Irrevocable Trust</u> , being the Owner of the property described herein,
do hereby authorize Linwood Stroud and Matthew Hunsucker as agents for the purpose of this
application.
Simeture 8.28.2024
Signature Sworn to and subscribed before me, this day of Ougust, 2024.
Notary Public
My Commission Expires:
10/5/2027
THE COUNTY HILLIAM

Staff Use Only			
Appl. #: Fee	e Amount	Date Paid	
Planning Board Recommendation	on: APPROVED DENIED	Meeting Date:	
Conditions/Comments:			
•	. 080008		 .
www.			
Town Council Decision: APPI	ROVED E	Meeting Date:	
Conditions/Comments:			············
AND THE PROPERTY OF THE PROPER			.
			 .



REZONING APPLICATION TOWN OF WINTERVILLE

2571 Railroad Steet P O Box 1459 Winterville, NC 28590 Phone: (252) 756-2221

Staff	Use Only
Appl. #	-

OWNERSHIP INFORMATION:

Applicant: Linwood Stroud (agent) and Matthew Hunsucker (agent)
Address: 107-B Commerce St, Greenville, NC, 27858 and 1210 Ballyhask Pl, Raleigh, NC 27607
Phone #:252-756-9352 and 404-386-1488
Owner: Wayland A Hunsucker and Sue Ellen Bridgers, Trustee of Bridgers Family Irrevocable Trust
Address: PO Box 1896, Winterville, NC 28590
Phone #:252-531-3191
PROPERTY INFORMATION
Parcel #:11644
Current Land Use: Agricultural
Location of Property: <u>Ingress off of Reedy Branch Rd west of and adjacent to 6083 Reedy Branch Rd</u>
ZONING REQUEST
Existing Zoning: AR Requested Zoning: R-10 with 10% open area
Reason for zoning change: Following Winterville's Comprehensive Land Use Plan (adopted October
14, 2019) and to match the adjacent northern subdivision zoning of R-10

This application shall be accompanied by the following items:

- A map drawn to a scale of not less than 400 feet to the inch and not more than 20 feet to the inch showing the land covered by the proposed amendment;
- A legal description of the property;
- A list of the names and addresses of all owners of property involved in the map change and all adjoining property owners as shown on County tax 164
- A filing fee according to a regularly adopted Fee Schedule of the Town.

OWNER/AGENT STATEMENT

I, _Wayland A Hunsucker, being the Owner or Agent (if Agent, complete
section below) request that the attached rezoning request be placed on the agenda of the Planning and Zoning
Board meeting scheduled for
I understand that failure to address any item in the zoning amendment application requirements of the zoning ordinance my result in the rezoning request not meeting the minimum submission requirements and will be returned to me for revision and resubmission at the next regular review cycle.
• All owners of the property must sign the application. Signature Signature Signature Signature All owners of the property must sign the application. Date
NOTE: AGENTS ACTING ON BEHALF OF THE PROPERTY OWNER MUST HAVE A NOTARIZED STATEMENT FROM THE PROPERTY OWNER GIVING THEM THE AUTHORITY TO ACT ON THE OWNER'S BEHALF.
All owners of the property must sign the application. (see attached second signature page) L. Waydard A. Hyngyelter. Leaving the Owner of the property described herein.
I, <u>Wayland A Hunsucker</u> , being the Owner of the property described herein, do hereby authorize <u>Linwood Stroud and Matthew Hunsucker</u> as agents for the purpose of this
application. B-26-24 Signature Date
Sworn to and subscribed before me, this SHAQUANIA CLEMONS NOTARY PUBLIC Pitt County State of North Carolina My Comm. Expires 10-25-2028 Notary Public day of MgUSt, 20 Z4.
My Commission Expires:

DocuSign Envelope ID: 7EA20BEE-0441-4421-B31D-7D1E56BAF08A

166

BEGINNING AT AN EXISTING 2 INCH IRON PIPE LOCATED IN THE NORTHERN RIGHT OF WAY OF REEDY BRANCH ROAD, WITH NCGRID(2011) COORDINATES OF N= 640,268.16 sFT, E = 2,475,414.80 Sft, ALSO KNOWN AS THE POINT OF BEGINNING, AND BEING THE COMMON PROPERTY CORNER WITH THE SOUTHEASTERN PROPERTY CONRER OF PARCEL 46007, AND RUNNING N 21-43-39 W 475.10' TO AN EXISTING 3/4" IRON PIPE, THENCE N 21-49-57 W 272.58' TO A 3/4" EXISITNG IRON PIPE, THENCE N 21-47-19 W 154.63' TO A BENT 3/4" EXISTING IRON PIPE; THENCE N 21-44-00 W 251.77' TO A 5/8" EXISTING IRON STAKE, THENCE N 21-22-33 W 1041.83' TO A NEW 5/8" IRON STAKE SET, THENCE N 21-22-33 W 10.00' TO A NO POINT SET IN THE CENTERLINE OF AN EXISTING DITCH, THENCE WITH THE CENTERLINE OF THE DITCH N 81-17-06 E 13.74' TO A NO POINT SET IN THE CENTERLINE OF THE DITCH, THENCE N 89-39-38 E 124.57' TO A NO POINT SET IN THE CENTERLINE OF THE DITCH. THENCE N 80-38-14 E 103.81' TO A NO POINT SET IN THE CENTERLINE OF THE DITCH, THENCE N 75-32-00 E 134.04' TO A NO POINT SET IN THE CENTERLINE OF THE DITCH, THENCE N 74-57-20 E 51.46' TO A NO POINT SET IN THE CENTERLINE OF THE DITCH, THENCE N 73-37-09 E 111.90' TO A NO POINT SET IN THE CENTERLINE OF THE DITCH, THENCE S 73-43-36 E 201.67' TO A NO POINT SET IN THE CENTERLINE OF THE DITCH, THENCE S 67-57-43 E 66.41' TO A NO POINT SET IN THE CENTERLINE OF THE DITCH, THENCE S 63-43-14 E 82.57' TO A NO POINT SET IN THE CENTERLINE OF THE DITCH, THENCE S 72-16-16 E 500.88' TO A NO POINT SET IN THE CENTERLINE OF THE DITCH, THENCE S 86-37-16 E 144.04' TO A NO POINT SET IN THE CENTERLINE OF THE DITCH, THENCE S 26-02-28 E 74.59' TO A NO POINT SET IN THE CENTERLINE OF THE DITCH, THENCE S 02-36-07 W 1081.03' TO A NO POINT SET IN THE CENTERLINE OF THE DITCH, THENCE S 66-50-24 W 4.92' TO AN EXISTING 3/4" IRON PIPE, THENCE S 66-50-24 W 290.06' TO AN EXISTING 1" IRON PIPE, THENCE S 66-50-24 W 162.37' TO A NEW 5/8" IRON STAKE SET, THENCE ALONG A CURVE WITH A RADIUS OF 483.30' AND A CHORD OF S 80-16-32 W 205.74' TO AN EXISTING 1" IRON PIPE, THENCE S 03-53-36 E 126.25' TO A NEW 5/8" IRON STAKE SET, THENCE ALONG A CURVE WITH A 360.00' RADIUS AND A CHORD OF S 14-56-26 E 124.84' TO AN EXISTING 3/4" IRON PIPE, THENCE S 24-40-05 E 209.90' TO AN EXISTING 3/4" IRON PIPE LOCATED IN THE NORTHERN RIGHT OF WAY OF REEDY BRANCE ROAD, AND THE COMMON CORNER OF LOT 7, THE SOUTHWESTERN PROPERTY CORNER OF PARCEL 30725, THENCE S 65-10-54 W 59.89' TO AN EXISTING 3/4" IRON PIPE, THENCE S 65-15-06 W 110.84' TO AN EXSTING 2" IRON PIPE, WHICH IS THE POINT OF THE BEGINNING, CONTAINING 41.33 ACRES.



Town of Winterville Planning Department Hunsucker Rezoning- Zoning Staff Report

GENERAL INFORMATION

APPLICANT	Linwood Stroud & Matthew Hunsucker	
HEARING TYPE	Rezoning Request	
REQUEST	R-10 Conditional District (CD)	
CONDITIONS	That 10% of the future subdivision will be "Open Space".	
LOCATION	Reedy Branch Road	
PARCEL ID NUMBER(S)	11644	
PUBLIC NOTIFICATION	Adjacent property owners were mailed notification of the rezoning	
	request on 11.6.2024 (P&Z). Notification was posted on site on	
	11.6.2024. 17 properties were mailed notification.	
TRACT SIZE	41.33 +/- acres	
TOPOGRAPHY	Flat	
VEGETATION	Cleared, Wooded, Agricultural.	

SITE DATA

EXISTING USE	Vacant/ Wooded
--------------	----------------

ADJACENT PROPERTY	ZONING	ADJACENT LAND USE
N	R-10.	Future site of Brookstone Phase
		2 subdivision.
W	R-20.	Colonial Woods (ETJ)
		subdivision & Wooded land.
Е	A-R.	Agricultural.
S	A-R; Reedy Branch.	Rural Single-Family Homes and
		Reedy Branch Road.

ZONING DISTRICT STANDARDS

DISTRICT SUMMARIES	EXISTING	REQUESTED
ZONING DISTRICT DESIGNATION	A-R.	R-10 CD.
MAX DENSITY	TBD	TBD
TYPICAL USES	Low density neighborhood consisting of single-family residences along with limited	Quiet, medium-density neighborhood consisting of single-family residences along with limited home occupations



	home occupations and private	and private and public	
	and public community uses.	community uses.	

SPECIAL INFORMATION

OVERLAY DISTRICT	N/A	
ENVIRONMENTAL / SOILS	TBD.	
FLOODPLAIN	None Shown.	
STREAMS	TBD.	
OTHER	If >1 acre is disturbed, site must meet Phase 2	
	stormwater requirements and provide Soil	
	Erosion and Sedimentation Control Permit	
SITE PLAN REQUIREMENTS	Site Plan / Construction Plan required.	

^{**}These regulations may not reflect all requirements for all situations. See the Town of Winterville Zoning Ordinance for all applicable regulations for site requirements for this zoning district.

LANDSCAPING & BUFFER REQUIREMENTS

Development must meet requirements of the Zoning Ordinance (Article X-A. Vegetation and Buffering Requirements).

TRANSPORTATION

STREET CLASSIFICATION	Reedy Branch Road. – NCDOT Road.
	Minor Thoroughfare on MPO Map.
SITE ACCESS	All access must be designed and constructed to
	meet the Town of Winterville / NCDOT standards.
TRAFFIC COUNTS	650 AADT.
(per NCDOT Annual Average Daily Traffic Map)	
Level Of Service (Transportation Analysis)	Existing: Extremely Low "A".
Current= 2016 Study; Future= 2045 Projection.	
	Future: Extremely Low "A".
* LOS is rated from A-F: A is the best, F the worst.	
* Roadway Improvement and street design is	
based upon achieving a minimum of LOS D on	
existing facilities and LOS C on new facilities.	
TRIP GENERATION	TBD.
SIDEWALKS	Required.
TRAFFIC IMPACT STUDY (TIS)	TBD By NCDOT.
STREET CONNECTIVITY	N/A – Rezoning Phase.
OTHER	N/A



IMPACT ANALYSIS

Land Use Compatibility

The surrounding properties consist of single-family detached, agricultural land, or properties that are in review to become developed as single-family detached properties.

The proposed R-10 Conditional District (with the condition that 10% of the subdivision is dedicated as open area) would permit single-family detached developments and is consistent with the surrounding land uses.

Town of Winterville Comprehensive Land Use Plan Policies

The Future Land Use Map designates this property as a Suburban Residential character area. Suburban Residential Character area is defined as "Primarily the large lot, single family detached residential, that many people love about the town's housing stock. Generally 2-3 dwellings per acre, larger lot, with front- and side loaded garages. Smaller lot sizes occasionally if minimum standards for open space and amenities are exceeded." R-10 is considered a potential zoning district as long as 10%-30% of the area is dedicated as open space. The requested **R-10 CD** zoning district *is* consistent with this character area as defined by the future land use designation.

Comprehensive Land Use Plans - Recommendations & Implementation

Land Use - Recommendation:

- Maintain and improve neighborhood character:
 - o Encourage Open Space and amenities in new developments.
- o Reinforce the Town's Identity as a family-friendly community:
 - Support rezoning to residential uses in the Suburban Residential and Urban Neighborhood areas as identified on the future land use map.



STAFF ANALYSIS AND RECOMMENDATION

Community Outreach

Applicant is encouraged to discuss this proposed rezoning with owners of surrounding properties.

Staff Analysis

The 41.33-acre property is currently vacant and farmed land. The surrounding uses are dominated by single-family detached homes and agricultural land. The Comprehensive Land Use Plan designates this area as "Suburban Residential Character Area" and supports an R 10 Rezoning with the condition that a minimum of 10% of the land is to remain "open space".

Therefore, the rezoning request is consistent with the intent and purpose of the Comprehensive Land Use Plan, the Future Land Use Map and is compatible with the existing development and trends in the surrounding area.

Staff Recommendation

Staff recommends <u>Approval</u> of the rezoning request for the 41.33 acres from A-R to R-10 CD with the condition that 10% of the subdivision is dedicated open space.



Town of Winterville Rezoning Request Statement of Consistency & Reasonableness

Hunsucker Rezoning November 18, 2024- Planning and Zoning Board Meeting

Consistency:

The proposed rezoning request is consistent with the Town of Winterville's Comprehensive Land Use Plan as parcel 11644 is designated as "Suburban Residential" on the Future Land Use Map.

*The Town of Winterville governing boards must approve written statements documenting their consideration of the plans when making rezoning and zoning text amendment decisions, although they do not have to take actions that are consistent with the plan.

Decision: In review of the Winterville Comprehensive Land Use Plan, the Hunsuck	er
Rezoning Amendment is found to be consistant with the Town of Winterville	
Comprehensive Plan on November 18, 2024.	

Vice Chair Signature Decelor Killer Date: 11 18

Reasonableness:

The rezoning request is reasonable and in the public interest, in that it allows for land uses that are harmonious with surrounding land uses, land uses in close proximity, and is in the public interest:

- The Town of Winterville governing boards must adopt a statement of reasonableness for each rezoning. These factors are suggested and not mandated, as not all factors will be relevant to all zoning decisions. The following list of factors should be considered in a reasonableness analysis. The Town of Winterville is considering:
 - The size, physical conditions, and other attributes of the area proposed to be rezoned; i.

Applicable? Y/N	If applicable, is the proposal reasonable:
	Decision

ii. The benefits and detriments to the landowners, the neighbors, and the surrounding community;

Applicable? Y/N	If applicable, is the proposal reasonable:
	Decision

iii.	The relationship between the current, actual, and permissible development on the tra and adjoining areas and the development that would be permissible under the propos amendment;		
	Applicable? Y/N	If applicable, is the proposal reasonable:	
		Decision	

iv.	Why the action taken is in the public interest; and
- 1	" if the detroit taken is in the paone interest, and

Applicable? Y/N	If applicable, is the proposal reasonable:
	Decision

v. Any changed conditions warranting the amendment

Applicable? Y/N	If applicable, is the proposal reasonable:
	Decision

In Review of the Hunsucker Rezoning Amendment, the rezoning request is reasonable and in the public interest, in that it allows for land uses that are harmonious with surrounding land uses and land uses in close proximity as found on November 18, 2024 by the Winterville Planning and Zonign Board.

Vice Chair Signature Deeple R Klala Date: 11 18/24

Vote to Approve or Deny Rezoning:

In review of the Hunsucker rezoning proposal's, Consistency and Reasonableness, The Town of Winterville's Planning and Zoning Board recommends **approval** of the rezoning request by Linwood Stroud and Matthew Hunsucker, to rezone 41.33 acres of property (Parcel # 11644), adjacent to Reedy Branch Road, from Agricultural-Residential (AR) to R-10 Conditional District (CD).

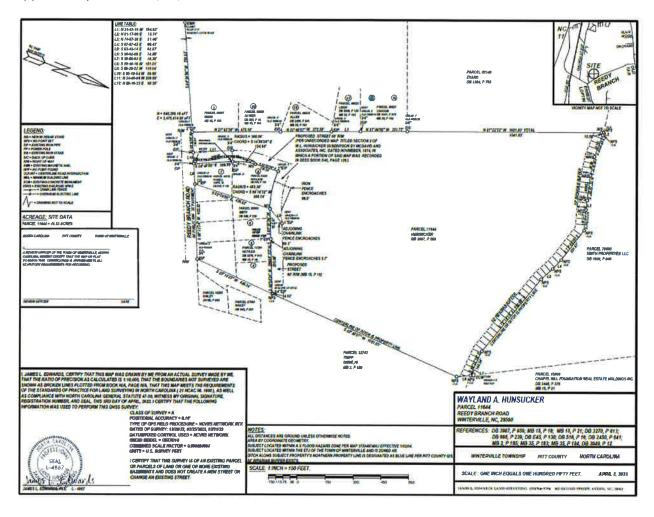
Conditions:

• Ten Percent (10%) of the development must remain Open Space/Open Area.


Vice-Chair, Town of Winterville Planning and Zoning Board

Hunsucker Rezoning, Parcel Number 11644 from A-R to: R-10 Conditional District (CD) with the condition that 10% of the future development will remain open space.

Approved by P&Z on 11/18/24.







Town of Winterville Town Council Agenda Abstract

Item Section: Old Business

Meeting Date: December 9, 2024

Presenter: Terri L. Parker, Town Manager

Item to be Considered

Subject: NCLM Memorandum of Agreement – Human Resource Management Services.

Action Requested: Approval of Agreement.

Attachment: Cover Letter, and Memorandum of Agreement – Human Resource Management Services.

Prepared By: Terri L. Parker, Town Manager

Date: 12/4/2024

ABSTRACT ROUTING:

☑ TC: <u>12/4/2024</u> ☑ Final: <u>tlp - 12/4/2024</u> ☑ Final

Supporting Documentation

The initial Agreement and associated project (Classification and Pay Study/Update of the Town's Personnel Policy) was put on hold until we hired a Human Resource Director. The League is requiring an updated Memorandum of Agreement (MOA) and the attached MOA has been provided for approval.

Budgetary Impact: \$17,350 – Will need to amend the FY 2024-2025 Annual Budget.

Recommendation: Staff recommends Council approve the Memorandum of Agreement.



434 Fayetteville Street Suite 1900 Raleigh, NC 27601 919-715-4000 nclm.org December 4, 2024

Angie Fuller HR Director Town of Winterville PO Box 1459 Winterville, NC 28590

Dear Angie,

We are pleased to be able to offer the enclosed Memorandum of Agreement to the Town of Winterville to perform the specified human resource management services as described herein.

This contract will be performed through an agreement between the North Carolina League of Municipalities and the MAPS Group. This private consulting firm consists of former and current practicing personnel professionals in the public sector who specialize in human resources and general management. They are, or have been, employed in human resources departments at the state and municipal level of government and undertake consulting assignments for the North Carolina League of Municipalities.

I will have overall responsibility for this project to determine that all contractual obligations of this study are successfully met.

If you have any questions or need clarification on any item contained within our Memorandum of Agreement, please contact me at the League Office.

Sincerely,

Lou Bunch

Lou Bunch Senior Municipal Human Resources Consultant

Enclosures

cc: The MAPS Group

MEMORANDUM OF AGREEMENT

HUMAN RESOURCE MANAGEMENT SERVICE

TOWN OF WINTERVILLE

THIS AGREEMENT is made and entered into this _____ day of ______, 2024 by and between the North Carolina League of Municipalities, an unincorporated association, hereinafter called "League", and the Town of Winterville, an incorporated municipality hereinafter called "Town."

WITNESSETH

In consideration of the amounts of money hereinafter agreed to be paid, and in consideration of the other conditions hereinafter agreed to by the Town of Winterville, the League offers to perform the following services:

<u>Scope of Services</u>. The League agrees to provide through its subcontractor The MAPS Group the services described and set forth in Attachment "A", Scope of Services, which is incorporated into and made a part of the Memorandum of Agreement by reference.

<u>Time for Performance</u>. The time for performance will be approximately four (4) months. The contract can begin in late December 2024/early January 2025 or at a time mutually agreed upon between The MAPS Group and the Town.

<u>Cost</u>. The fee for the proposed work is \$17,350.00. In addition, the Town will be billed for actual itemized expenses for mileage and any lodging required.

In consideration of the services performed by the League, the Town agrees to abide by and perform the following:

The MAPS Group will bill the Town for one payment of \$4,337.50 at the beginning of the study, the same amount upon completion of the interviews, the same amount upon completion of a draft of the study, and a final payment of the same amount plus actual itemized expenses when the study is completed. The Town agrees to remit payment to The MAPS Group upon receipt of each of the statements referred to above.

<u>Execution</u>. If this Memorandum of Agreement is not executed and returned to the League Office within thirty (30) days from the submission date, the time frame for performance may have to be renegotiated.

<u>E-verify</u>. The MAPS Group certifies that it currently complies with the requirements of Article 2 of Chapter 64 of the North Carolina General Statutes.



<u>Iran Divestment Act Certification</u>. As of the date of this Agreement, The MAPS Group certifies that it is not listed on the Final Divestment List created by the State Treasurer pursuant to N.C.G.S. 147-86.58 and that The MAPS Group will not utilize any subcontractor found on the State Treasurer's Final Divestment List.

<u>Governing Law</u>. This Agreement shall be construed and interpreted in accordance with the laws of the State of North Carolina. Venue shall lie in Wake County.

If the terms of this contract are acceptable, please sign two (2) copies and return one to the League office.

SUBMITTED BY:	ACCEPTED BY:
NORTH CAROLINA LEAGUE OF MUNICIPALITIES	TOWN OF WINTERVILLE
<u>Lou Bunch</u> Lou Bunch Senior Municipal Human Resources Consultant	Name
12/4/2024 Submission Date	Title
	Date
This instrument has bee manner required by the Loc and Fiscal Co	al Government Budget
(Signature of Fina	ance Officer)



ATTACHMENT "A"

SCOPE OF SERVICES

PAY AND CLASSIFICATION STUDY

SCOPE OF SERVICES

Objectives of Study

The primary purpose of this study is to conduct a comprehensive pay and classification study and update the personnel policy for the Town of Winterville to include the following work study objectives:

- To study and evaluate all positions covered by the NCLGERS within the Town for the purpose of determining the proper position classification and salary for each employee.
- To conduct a comprehensive salary survey of appropriate public and private sector organizations to determine that the Town's salaries, benefits and wages are competitive within the applicable job market.
- To prepare or update class specifications for each position class based upon current job duties and requirements, outlining appropriate ADA information.
- To prepare a pay plan for the Town as required to maintain a competitive system of salaries and wages.
- To identify those classes of positions that are "exempt" and "non-exempt" in compliance with the Fair Labor Standards Act (F.L.S.A.) of 1983 as amended in 1985.
- To review and make recommendations concerning the effectiveness of the Town's overall compensation system including compression issues.
- To update the personnel policy to reflect modern and effective staff management and most recent laws, regulations and court cases.

In addition, the study will evaluate the Town's Human Resource Management system including hiring, on-boarding, time keeping, regulatory compliance, record keeping, compensation systems, performance evaluation, benefits administration, training, engagement climate, and employee communications and relations.

Study Work Components

A. Preparation of the Classification and Pay Plan

- 1. Conduct a comprehensive review of the Town's Personnel system for the purposes of staff orientation and to provide data and information to be used in the preparation of the classification and compensation data and related study components.
- 2. Conduct a meeting with Town Manager and staff to discuss the various work components of the study and to explain the study methodology and approach. At this meeting we will

also discuss the appropriate labor market for surveying salary data and the project schedule.

- 3. Conduct orientation sessions with employees to cover the purposes and process of the study. These meetings help establish realistic expectations with employees and reduce mis-information. The meetings will cover:
 - purposes of the study;
 - steps in conducting the study;
 - study methodology;
 - what the study will and will not cover;
 - distribution and review of how to complete questionnaires; and
 - answer any questions
- 4. Survey existing employee positions. This task will involve a review of the completed questionnaires, desk audits with representative employees in each class, and conferences with each department head to review and verify information presented on the questionnaires and in the desk audits. The purpose of this task is to determine that The MAPS group obtains comprehensive, factual, and accurate data and information. This task also resolves any conflicting information or data.
- 5. Following the review and field audit of existing employee positions, class specifications (often called job descriptions) will be prepared. These class specifications will be written to comply with OSHA and ADA regulations. The MAPS Group will use the following factors to classify jobs:
 - Difficulty, complexity, and variety of work
 - Education and experience requirements of the job
 - Nature and extent of public contact
 - Physical effort and hazards: and
 - Supervision given and received.

B. Development of the Pay Plan

- 1. A survey of salary plans will be performed utilizing public sector jurisdictions and other organizations for the purpose of recommending wage and salary schedules that are competitive and sufficient to attract and retain qualified employees. The identification of competitive organizations will be made by the Town in consultation with The MAPS Group. The salary survey will request hiring and maximum salaries for each position surveyed.
- 2. A comprehensive analysis of the salary survey will be prepared.
- 3. Following analyses of all inputs considered previously in Study Components A and B, all classes of positions will be allocated to the recommended salary schedule.

C. Preparation of the Employee Allocation List

- 1. Following completion of the classification plan and compensation schedule, an allocation list will be prepared showing employees by name, present classification, proposed classification, present salary grade, proposed salary grade, recommended salary, and proposed increase amount (if applicable).
- Costs for implementation options of the plan will be provided. Up to three options will be provided with graphs illustrating impact of each option on salary compression as well as costs. Options will be designed specifically to address compression if needed and desired.

If more than three options are needed, there will an additional charge of \$250 per additional option.

FLSA Status

As part of this study, the MAPS Group will identify and recommend positions that the Town may consider Exempt from the Wage and Hour Provisions of the Fair Labor Standards Act.

Personnel Policy

The MAPS Group will review and make recommendations for updating the Town's personnel policy to be consistent with modern and effective human resource management and current laws and regulations. The personnel policy is reviewed for policy versus procedural language and is recommended to meet a balance of providing guidance without including unnecessarily restrictive or detailed procedures. If needed, a new policy will be provided.

Communication with the Town

During the study, MAPS principals will be available to Town management to clarify any steps, current stage of the study, or other issues related to the study by phone or Email. In addition, while MAPS principals are on site for orientation and/or interviews, personal consultations are available as necessary to the study. A draft of the study will be sent to management for review and MAPS will make one visit to discuss management reactions to the study prior to finalizing it. After the draft review, the MAPS Group will make a presentation to the Town Council/Board of Commissioners and then return once more to respond to discussion and questions. Any additional trips will require additional fees.

Involvement of Town Staff

Town staff members will be required to complete position description questionnaires for each position, prepare organization charts, participate in interviews if selected (all department directors will be interviewed), provide current employee data including copies of current salary plan and employee information by department with name, current classification, current grade, date of hire, date of last promotion, and current annual salary. These last components are needed for calculating the costs of implementation options.

Results of the Study

The study will result in the publication and delivery to the Town of ten (10) copies of the report to include the classification plan, class specifications, compensation plan, implementation costs, personnel policy and management recommendations. The MAPS representative will formally present the study to the Town Board and be available to respond to questions.

Plan Maintenance

Once the study is complete and implemented, the MAPS Group will provide assistance to Town staff on maintenance of the plan including the classification of new or revised positions, market revisions to the pay plan and other assistance as needed. The MAPS Group will provide telephone consultation and will classify new or revised positions as needed for up to three years following the study for \$200 per position. Additional work may be performed on a maintenance contract.

In addition, the MAPS Group will provide the Town with a linked spreadsheet that will allow for market adjustments (cost of living increases) to automatically update the salary schedule and class listings and provide the Town with a digital copy of all class specifications.

Project Staff

The study will be led by Erika Phillips. Additional team members will be subject to approval by the Town.



Town of Winterville Town Council Agenda Abstract

Item Section: New Business

Meeting Date: December 9, 2024

Presenter: Stephen Penn, Planning and Economic Development Director

Item to be Considered

Subject: Copper Creek Phase 3 Preliminary Plat.

Action Requested: Review Copper Creek Section 3 Preliminary Plat.

Attachment: Preliminary Plat, and Staff Report.

Prepared By: Stephen Penn, Planning and Economic Development Director Date: 11/25/2024

ABSTRACT ROUTING:

☑ TC: <u>12/3/2024</u> ☑ TM: <u>12/3/2024</u> ☑ Final: <u>tlp - 12/3/2024</u>

Supporting Documentation

Applicant: Inner Banks Engineering - Marie Peedin.

Location: Reedy Branch Road (Roughly 140' to the north of Copper Creek Drive.) North of Copper

Creek Section 1 and east of Copper Creek Section 2.

Parcel Numbers: 80600.

Site Data: 13.03 Acres.

Lots: 34.

Zoning District: R-12.5.

Staff Analysis:

The Preliminary Plat has been reviewed by the Town of Winterville Technical Review Committee and has received full **approval**.

Thus, **Staff recommends approval** of the Preliminary Plat as it meets the Town's Standards and has been approved by the Winterville Technical Review Committee.

Planning and Zoning Board Recommendation:

Planning and Zoning Board met on November 18, 2024 and unanimously recommended **approval** of the Preliminary Plat.

Budgetary Impact: TBD.

Recommendation: Staff recommends approval of Preliminary Plat.

COPPER CREEK, SECTION 3

SHEET LEGEND

Resub

1st

/24

P&Z

& to

TERRA VENTURES GROUP LLC 1645 E ARLINGTON BLVD SUITE E GREENVILLE NC 27858 Phone: (252) 714-8485 Email: ASHLEY@ELKSCONSTRUCTION.COM

Owner/Contact Info:

TAX PARCEL #:80600

Inner Banks Engineering, P.A. C/o Marie Peedin, PE PO Box 154 Washington, NC 27889 Phone: (252) 945-2983 Email: mupeedin@ibxengineering.

Coastal Carolina Surveyors, PLLC C/o Kenneth L. Biggs, Sr., PLS PO Box 2768
Winterville, NC 28590
Phone: (252) 702—1427
Email:kenbiggs1@yahoo.com

Engineer:

Surveyor:

СНАРМАИ

GREENVILLE-

2

...1816 +/-LF ...23,561 +/-SF. ...12500 +/- SF. ...R 12.5 ...SINGLE FAMILY ...SINGLE FAMILY ...80600 SITE DATA:

3. NO TITLE OPINION OR TITLE COMMITMENT WAS PROVIDED BY THE OWNER AT THE TIME OF THIS SURVEY. 1. PROPERTY SURVEYED IS PARCEL NUMBER 80600, BEING TERRA VENTURES, LLC, CONTAINING 12.80 AC. ALL DISTANCES ARE HORIZONTAL GROUND DISTANCE, NO GRID FACTOR APPLIED. 2. ACREAGES WERE CALCULATED BY THE COORDINATE METHOD. 4. THIS PROPERTY LOCATED IS NOT LOCATED WITHIN A AREA.

FLOOD NOTE

THIS PROPERTY IS NOT LOCATED IN A SPECIAL FLOOD HAZARD AREA (ZONE X).

REFERENCES:

EFFECTIVE FIRM 3720467400J, DATED 01/02/2004.

TOWN OF WINTERVILLE ETJ, CID 370193, PANEL 4674, SUFFIX J.

CONSTRUCTION SPECIFICATIONS

1. PAVED AREAS SHALL BE COMPACTED TO 95% WAXIMUM DRY DENSITY IN ACCORDANCE WITH AASHTO—199.

2. ALL EARTHWORK SHALL BE IN ACCORDANCE WITH DINSION 2 — "EARTHWORK" OF THE NODOT STANDARD SPECIFICATIONS FOR ROADS AND STRUCTURES DATED LATEST REVISION.

3. ALL PRIE CLUVERTS SHALL BE IN ACCORDANCE WITH DINSION 3 — "PIPE CULVERTS" OF THE NODOT STANDARD SPECIFICATIONS FOR ROADS AND STRUCTURES DATED LATEST REVISION.

4. ALL MAJOR STRUCTURES SHALL BE IN ACCORDANCE WITH DINSION 6 — "AAJOR STRUCTURES OF THE NODOT STANDARD SPECIFICATIONS FOR ROADS AND STRUCTURES DATED LATEST REVISION.

5. ALL SUBGRADE, BASES AND SHOULDERS SHALL BE IN ACCORDANCE WITH DINSION 6 — "SUBGRADE, BASES AND SHOULDERS SHALL BE IN ACCORDANCE WITH DINSION 7 — "CONCRETE PAYEMENTS" OF THE NODOT STANDARD SPECIFICATIONS FOR ROADS AND STRUCTURES DATED LATEST REVISION.

5. ALL SUBGRADE, BASES AND SHOULDERS SHALL BE IN ACCORDANCE WITH DINSION 6 — "SUBGRADE, BASES AND SHOULDERS SHALL BE IN ACCORDANCE WITH DINSION 7 — "CONCRETE PAYEMENTS" OF THE NODOT STANDARD SPECIFICATIONS FOR ROADS AND STRUCTURES DATED LATEST REVISION.

5. ALL SUBGRADE, BASES AND SHOULDERS SHALL BE IN ACCORDANCE WITH DINSION 7 — "CONCRETE PAYEMENTS" OF THE NODOT STANDARD SPECIFICATIONS FOR ROADS AND STRUCTURES DATED LATEST REVISION.

5. ALL SIGNING SHALL BE IN ACCORDANCE WITH DINSION 9 — "SIGNING" OF THE NODOT STANDARD SPECIFICATIONS FOR ROADS AND STRUCTURES DATED LATEST REVISION.

10. ALL MATERIALS SHALL BE IN ACCORDANCE WITH DINSION 11 — "WORK ZONE TRAFFIC CONTROL STANDARD SPECIFICATIONS FOR ROADS AND STRUCTURES DATED LATEST REVISION.

11. ALL WARK ZONE TRAFFIC CONTROL SHALL BE IN ACCORDANCE WITH DINSION 12 — "SOUNTED." OF THE NODOT STANDARD SPECIFICATIONS FOR ROADS AND STRUCTURES DATED LATEST REVISION.

12. ALL DAYEMENT MARKINGS, MARKERS AND DELINEATION SHALL BE IN ACCORDANCE WITH DINSION 11 — "WORK ZONE TRAFFIC SAND DELINEATION SHALL BE IN ACCORDANCE WITH DINSION.

13. ALL LIGHTING SHALL BE IN ACCORDANCE WITH DINSION 14 — "LIGHTING SHALL BE IN ACCORDANCE WITH DINSION.

14. ALL LIGHTING SH

10.

13.

12.

15. ALL EROSION CONTROL AND ROADSIDE DEVELOPMENT SHALL BE IN ACCORDANCE WITH DIVISION 16 — "EROSION CONTROL AND ROADSIDE DEVELOPMENT" OF THE NCDOT STANDARD SPECIFICATIONS FOR ROADS AND STRUCTURES DATED LATEST REVISION.

16. ALL SIGNALS AND INTELLIGENT TRANSPORTATION "OF THE NCDOT STANDARD SPECIFICATIONS FOR ROADS AND STRUCTURES DATED LATEST REVISION. INTELLIGENT TRANSPORTATION "OF THE ROADWAY, DRAINAGE, WATER UTILITIES AND SEDING FOR ROADS AND STRUCTURES DATED LATEST REVISION. THE CONSTRUCTION OF THE ROADWAY, DRAINAGE, WATER UTILITIES AND SEDING FOR ROADS AND STRUCTURES DATED LATEST REVISION. THE CONSTRUCTION OF ONE TERR FROM THE DATE OF ACCEPTANCE AND FINAL FOR THE CONSTRUCTION SPACE WILL BE UTILIZED RATHER THAN DEDICATED OPEN SPACE PER IN LIEU OF RECREATION SPACE WILL BE UTILIZED RATHER THAN DEDICATED OPEN SPACE PERMITS.

19. THERE ARE NO ENVIRONMENTALLY SENSITIVE ARRASS WITHIN THE CONSTRUCTION AREA OF THIS PREMITS.

20. SYSTEM DEVELOPMENT FEES AND FINAL FEES WILL BE REQUIRED FOR THIS PROJECT DURING THE CONSTRUCTION DRAWINGS MAY BE APPROVED. TO OBTAIN A TEMPLATE OF FINAL FEES, PLEASE CONTACT THE WINTERFALLE PLANNING DEPARTMENT.

21. SURETIES ARE NO LONGER ACCEPTED FOR UNFINISHED WORK. ALL SUBDIVISION WORK MUST BE SUBMITTED PRIOR TO THE FINAL PROPERTY IS NOT WITHIN THE TOWN OF REVIEW.

22. THIS PROJECTY IS NOT WITHIN THE TOWN OF REVIEW.

23. THIS PROJECTY IS NOT WITHIN THE TOWN OF REVIEW.

24. THIS PROJECTY IS NOT WITHIN THE TOWN OF REVIEW.

25. THIS PROJECTY IS NOT WITHIN THE TOWN OF REVIEW.

26. THIS PROJECTY IS NOT WITHIN THE TOWN OF WINTERFALLE CANDER EXTENSION REQUIRED PRIOR TO THE APPROVAL OF CONSTRUCTION DRAWINGS AND IS REQUIRED.

A. THAT THIS PLAT IS OF A SURVEY THAT CREATES A SUBDIVISION OF LAND WITHIN THE AREA OF A COUNTY OR MUNICIPALITY THAT HAS AN ORDINANCE THAT REGULATES PARCELS OF LAND;

I, KENNENTH L. BIGGS, SR., PROFESSIONAL LAND SURVEYOR NO. L-3110, CER ONE OR MORE OF THE FOLLOWING AS INDICATED THUS OR .

☐ B. THAT THIS PLAT IS OF A SURVEY THAT IS LOCATED IN SUCH PORTION OF A COUNTY OR MUNICIPALITY THAT IS UNREGULATED AS TO AN ORDINACE THAT REGULATES PARCELS OF LAND;

☐ C. ANY OF THE FOLLOWING:

1) THAT THE SURVEY IS OF AN EXISTING PARCEL OR PARCELS OF LAND AND INTHAT THE SURVEY IS OF AN EXISTING STREET;
2) THAT THE SURVEY IS OF AN EXISTING BUILDING OR OTHER STRUCTURE, OR NATURAL FESTURE, SUCH AS A WATERCOURSE; OR NATURAL THE SURVEY IS A CONTROL SURVEY.

SECTION SF9.5B-TOWN) 2" APPROVED BY THE TYPICAL 1"/FT. CUT OR I BACK-SLOPE

TYPICAL LOT SETBACKS & EASEMENTS SETBACK → PROPOSED 10'— UTILITY ESMT. (TYP.) _

SOURCE C.

D CERTIFY THAT THE LAST
ENT(S) IN THE CHAIN OF TITLE(S)
PROPERTY AS RECORDED IN THE
JINTY REGISTRY OF DEEDS IS:
JOK 4521 PAGE 258

OOK 4521 PAGE 718

AGE 779

Description

BEING THE PROPERTY DESCRIBED IN DB 4521, PG
OF THE PITT COUNTY REGISTRY
Vinterville Township, Pitt County, North Car SECTIONCREEK, COPPER

TERRA VENTURES GROUP L 1645 E ARLINGTON BLVD SUITE E GREENVILLE NC 27858 252-756-8485

PLANNING BOARD

I HEREBY CERITFY THAT THIS PRELIMINAY
PLAN WAS RECOMMENDED FOR APPROVAL B

THE PLANNING BOARD OF THE TOWN OF
WINTERVILLE ON THE ____DAY OF

PRELIMINARY PLAN-MAJOR:

I, KENNETH L. BIGGS, SR., CERTIFY THAT THIS PROJECT WAS COMPLETED UNDER MY DIRECT AND RESPONSIBLE CHARGE FROM AN ACTUAL GROUND SURVEY MADE UNDER MY SUPERVISION; THAT THIS TOPOGRAPHIC SURVEY WAS PERFORMED TO MEET FEDERAL GEOGRAPHIC DATA COMMITTEE STANDARDS AS APPLICABLE; THAT THE ORIGINAL DATA WAS OBTAINED AND THE GROUND SURVEY WAS COMPLETED ON 04/24/2024; THAT CONTOURS SHOWN AS BROKEN LINES MAY NOT MEET THE STATED STANDARD; AND ALL ELEVATIONS ARE BASED ON NAVD 88.

☐ E. THAT THE INFORMATION AVAILABLE TO THIS SURVEYOR IS SUCH THAT I AM UNABLE TO MAKE A DETERMINATION TO THE BEST OF MY PROFESSIONAL ABILITY AS TO PROVISIONS CONTAINED IN (A) THROUGH (D) ABOVE.

☐ D. THAT THIS PLAT IS OF A SURVEY OF ANOTHER CATEGORY, SUCH AS THE RECOMBINATION OF EXISTING PARCELS, A COURT-ORDERED SURVEY OR OTHER EXCEPTION TO THE DIFINATION OF SUBDIVISION;

CHAIRMAN, PLANNING BOARD

SIGNED

KENNETH L. BIGGS, SR., P.L.S.

NO SCALE

Scale:

24005

File No.

Date

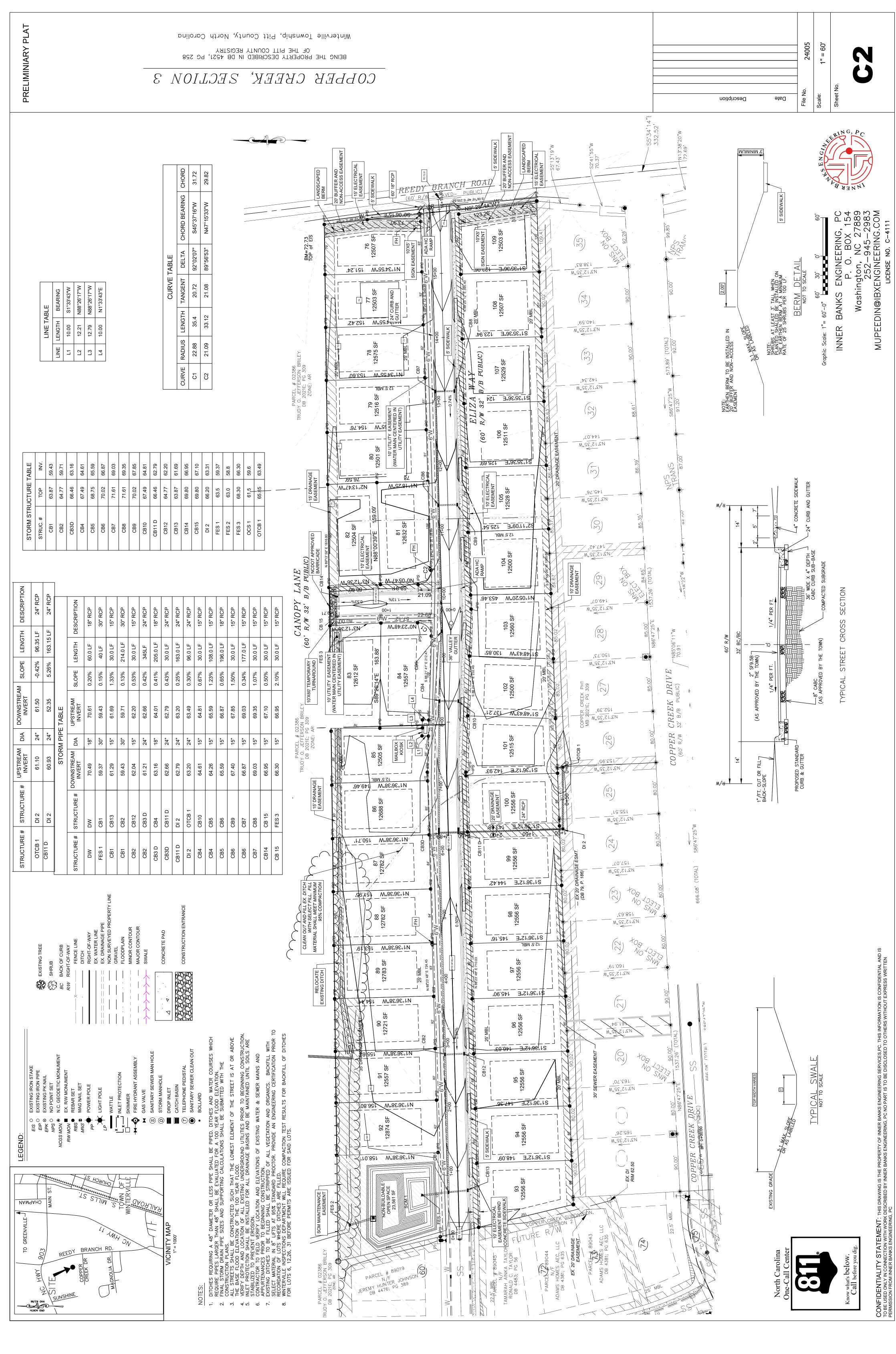
CONFIDENTIALITY STATEMENT: THIS DRAWING IS THE PROPERTY OF INNER BANKS ENGINEERING SERVICES,PC. THIS INFORMATION IS CONFIDENTIAL AND TO BE USED ONLY IN CONNECTION WITH WORK DESCRIBED BY INNER BANKS ENGINEERING, PC NO PART IS TO BE DISCLOSED TO OTHERS WITHOUT EXPRESS WRITTEN PERMISSION FROM INNER BANKS ENGINEERING, PC

Know what's below.

Call before you

North Carolina

186





Town of Winterville Planning Department Zoning Staff Report Copper Creek Section 3 Preliminary Plat.

GENERAL INFORMATION

APPLICANT	Inner Banks Engineering, PC- Marie Peedin.
HEARING TYPE	Preliminary Plat
REQUEST	Preliminary Plat Review.
CONDITIONS	None/ No Proposed Conditional District.
LOCATION	Parcel Number 80600- Parcel adjacent to and north of Copper
	Creek Subdivision off of Reedy Branch Road.
PARCEL ID NUMBER(S)	80600
PUBLIC NOTIFICATION	Not Required for Preliminary Plat.
TRACT SIZE	12.8 acres
TOPOGRAPHY	Flat
VEGETATION	Cleared/ Agricultural.

SITE DATA

EXISTING USE	Farmland/Agriculture.
--------------	-----------------------

ADJACENT PROPERTY	ZONING	ADJACENT LAND USE
N	AR	Agriculture & Single Family
		Home.
W	R-12.5	Single Family Residential
		Neighborhood. (Copper Creek)
E	AR	Single Family Residential
		Homes.
S	R-12.5	Single Family Residential
		Neighborhood. (Copper Creek)

ZONING DISTRICT STANDARDS

DISTRICT SUMMARIES	Zoning District
ZONING DISTRICT DESIGNATION	R-12.5
MAX DENSITY	Minimum of 12,500 sf of Single
	Family Residential Lots.



	Single Family Residential.	
TYPICAL USES		

SPECIAL INFORMATION

	Ι
OVERLAY DISTRICT	None.
ENVIRONMENTAL / SOILS	None.
FLOODPLAIN	None.
STREAMS	None.
OTHER	If >1 acre is disturbed, site must meet Phase 2
	stormwater requirements and provide Soil
	Erosion and Sedimentation Control Permit
SITE PLAN REQUIREMENTS	Site Plan / Construction Plan required.

^{**}These regulations may not reflect all requirements for all situations. See the Town of Winterville Zoning Ordinance for all applicable regulations for site requirements for this zoning district.

LANDSCAPING & BUFFER REQUIREMENTS

Development must meet requirements of the Zoning Ordinance (Article X-A. Vegetation and Buffering Requirements).

TRANSPORTATION

CTREET CLASSIFICATION	Doody Branch Bood MCDOT Minor Thoroughfore
STREET CLASSIFICATION	Reedy Branch Road- NCDOT Minor Thoroughfare.
	Eliza Way- TOW Street connecting to Cooper
	Creek.
SITE ACCESS	Via Reedy Branch Road and Eliza Way.
TRAFFIC COUNTS	Reedy Branch Road- 1,900 AADT.
(per NCDOT Annual Average Daily Traffic Map)	
Level Of Service (Transportation Analysis)	Reedy Branch Road:
Current= 2016 Study; Future= 2045 Projection.	Existing: Very Low A.
	Future: Very Low A.
* LOS is rated from A-F: A is the best, F the worst.	
* Roadway Improvement and street design is	
based upon achieving a minimum of LOS D on	
existing facilities and LOS C on new facilities.	
TRIP GENERATION	10 trips/day/dwelling. (Per Winterville Standard
	Specs).
SIDEWALKS	Required along one side of the street and
	adjacent to Reedy Branch Road.



TRAFFIC IMPACT STUDY (TIS)	Preliminary Plat has been reviewed by NCDOT
	and didn't warrant a TIS.
STREET CONNECTIVITY	Connected to Copper Creek Phase 2, Reedy
	Branch, and a future stub to the northern parcel
	of land.
OTHER	N/A

IMPACT ANALYSIS

This Preliminary plat has been reviewed for Town of Winterville and NCDOT compliance.

STAFF ANALYSIS AND RECOMMENDATION

Staff Analysis

The Preliminary Plat has been reviewed by the Town of Winterville Technical Review Committee and has received full **approval**.

Staff Recommendation

Staff recommends <u>approval</u> of the Preliminary Plat as it meets the Town's Standards and has been approved by the Winterville Technical Review Committee.

P&Z Board Recommendation:

P&Z Board met on November 18, 2024 and unanimously recommended **approval** of the Preliminary Plat.



Town of Winterville Town Council Agenda Abstract

Item Section: New Business

Meeting Date: December 9, 2024

Presenter: Stephen Penn, Planning and Economic Development Director

Item to be Considered

Subject: Cornerstone Section 2, Phase 3 Final Plat.

Action Requested: Review Cornerstone Section 2, Phase 3 Final Plat.

Attachment: Final Plat.

Prepared By: Stephen Penn, Planning and Economic Development Director Date: 11/25/2024

ABSTRACT ROUTING:

☑ TC: <u>12/3/2024</u> ☑ TM: <u>12/3/2024</u> ☑ Final: <u>tlp - 12/3/2024</u>

Supporting Documentation

Applicant: Stroud Engineering.

Location: Cornerstone Subdivision off of Firetower Road. (Back of existing Subdivision).

Parcel Numbers: 38827.

Site Data:

- This Phase 3.3151 acres.
- This Phase contains 11 Lots.

Zoning District: R-6.

Staff Analysis:

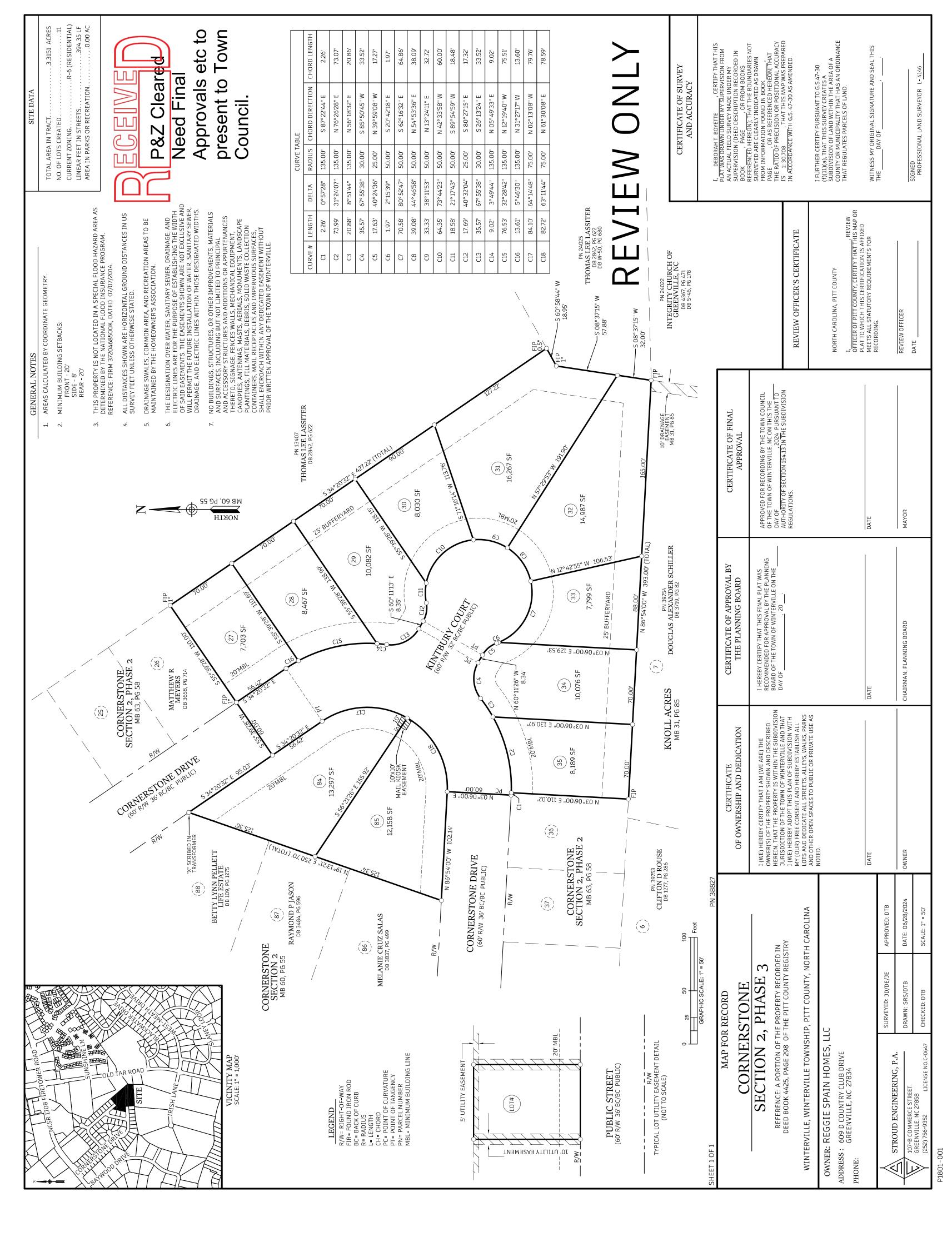
The Proposed Cornerstone Section 2, Phase 3 Final Plat has received Technical Review Committee Approval. Thus, Staff recommends the approval of Cornerstone Section 2, Phase 3, Final Plat as its design meets all requirements of the Town of Winterville.


Planning and Zoning Recommendation:

Planning and Zoning Board met on 9/16/24 and recommended **approval** of the Cornerstone Section 2, Phase 3 Final Plat.

Budgetary Impact: TBD.

Recommendation: Staff recommends approval of Cornerstone Section 2, Phase 3 Final Plat.





Town of Winterville Town Council Agenda Abstract

Item Section: New Business

Meeting Date: December 9, 2024

Presenter: Stephen Penn, Planning and Economic Development Director

Item to be Considered

Subject: Southbrook Phase 2 Preliminary Plat.

Action Requested: Review Plat - Approve if Southbrook PUD Rezoning passes; Deny if Rezoning is

denied.

Attachment: Preliminary Plat/Map; Staff Report.

Prepared By: Stephen Penn, Planning and Economic Development Director Date: 11/25/2024

ABSTRACT ROUTING:

☑ TC: 12/3/2024 ☑ TM: 12/3/2024 ☑ Final: tlp - 12/3/2024

Supporting Documentation

Applicant: Southbrook NC, LLC (Scott Moore).

<u>Location</u>: Between Church Street Ext.& Laurie Ellis Road. **Parcel Numbers**: 15006, 11636, 11638, 82096, & 82094

Site Data: Phase 2 Contains 194.95 acres & 336 Single Family Lots & 98 Single Family Attached Lots.

Zoning District: R-6 Conditional District & MR Conditional District Planned Unit Development (PUD), as outlined within Southbrook Development Plan/Ordinance 23-O-011 (in 2023). An Amendment to 23-O-011 is being reviewed and voted upon, on 12/9/24, prior to this Preliminary Plat review. Depending on Council's Approval or Denial of the rezoning, there may be a new Zoning District for this parcel. The Preliminary Plat currently shows an cluster of Single Family Attached product within an R-6 Zoning District (Middlecrest Drive). R-6 does not allow Single Family Attached and this area must be rezoned to M-R in order to be compliant with the Zoning Ordinance. If the rezoning is approved, earlier in the night, then the Single Family Attached product, in question, will be rezoned to Multi-Family Residential (MO-R) and will meet Zoning and Town Standards for approval.

Staff Analysis:

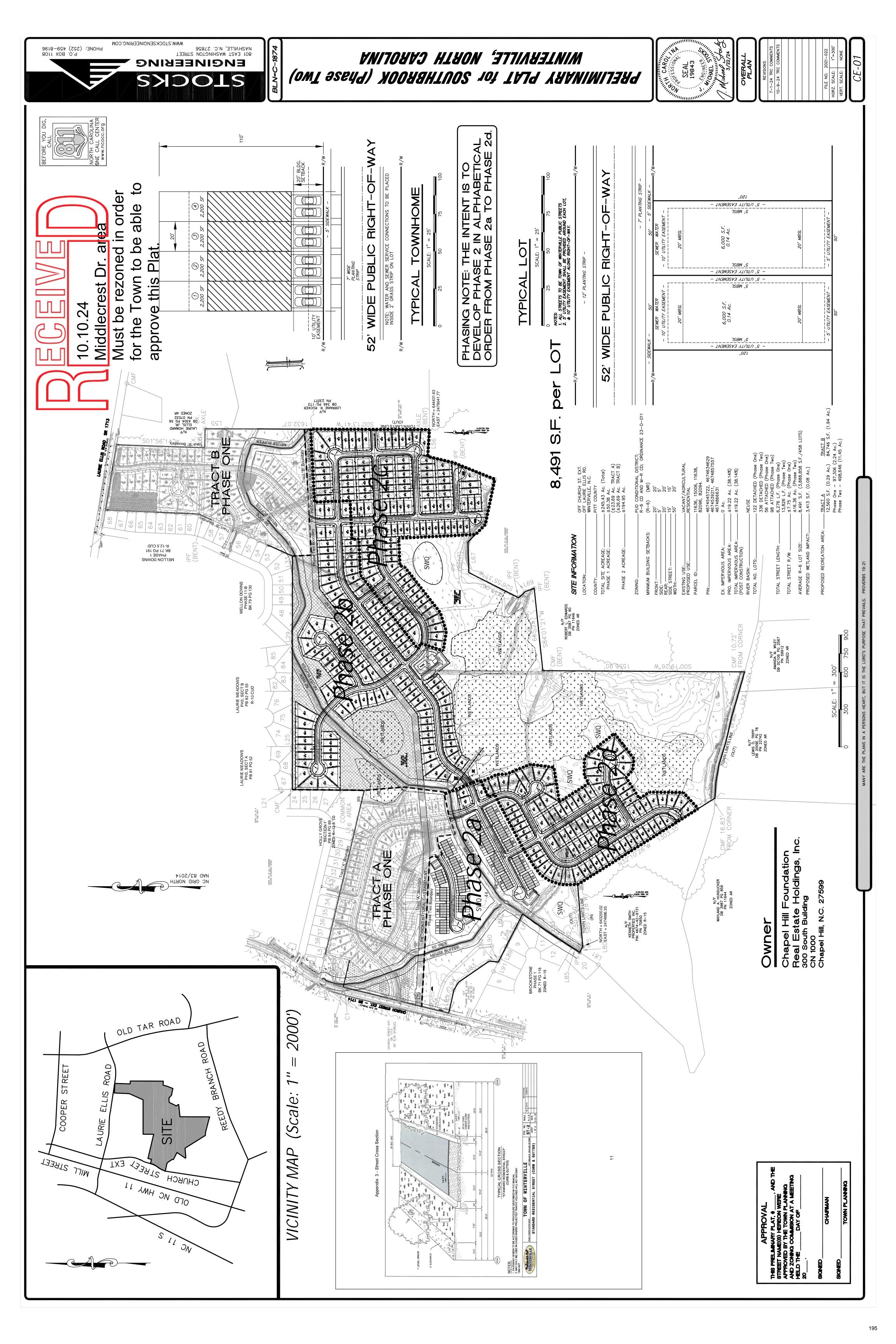
- If Southbrook Rezoning (held on 12.9.24) is approved: Staff recommend approval of Preliminary Plat.
 - As it has received TRC approval except for the location in which there is a Zoning Discrepancy:
 Single Family Attached Product in the R-6 Zoned Area.
- If Southbrook Rezoning (held on 12.9.24) is Denied: Staff recommends denial of the Preliminary Plat.
 - If Rezoning is Denied, the Preliminary Plat does not adhere to the Zoning Ordinance, as they are
 proposing Single-Family Attached within R-6. Single Family Attached is not Permitted within the R-6
 Zoning District. If the Rezoning, earlier in the night is approved, then this issue will be resolved.

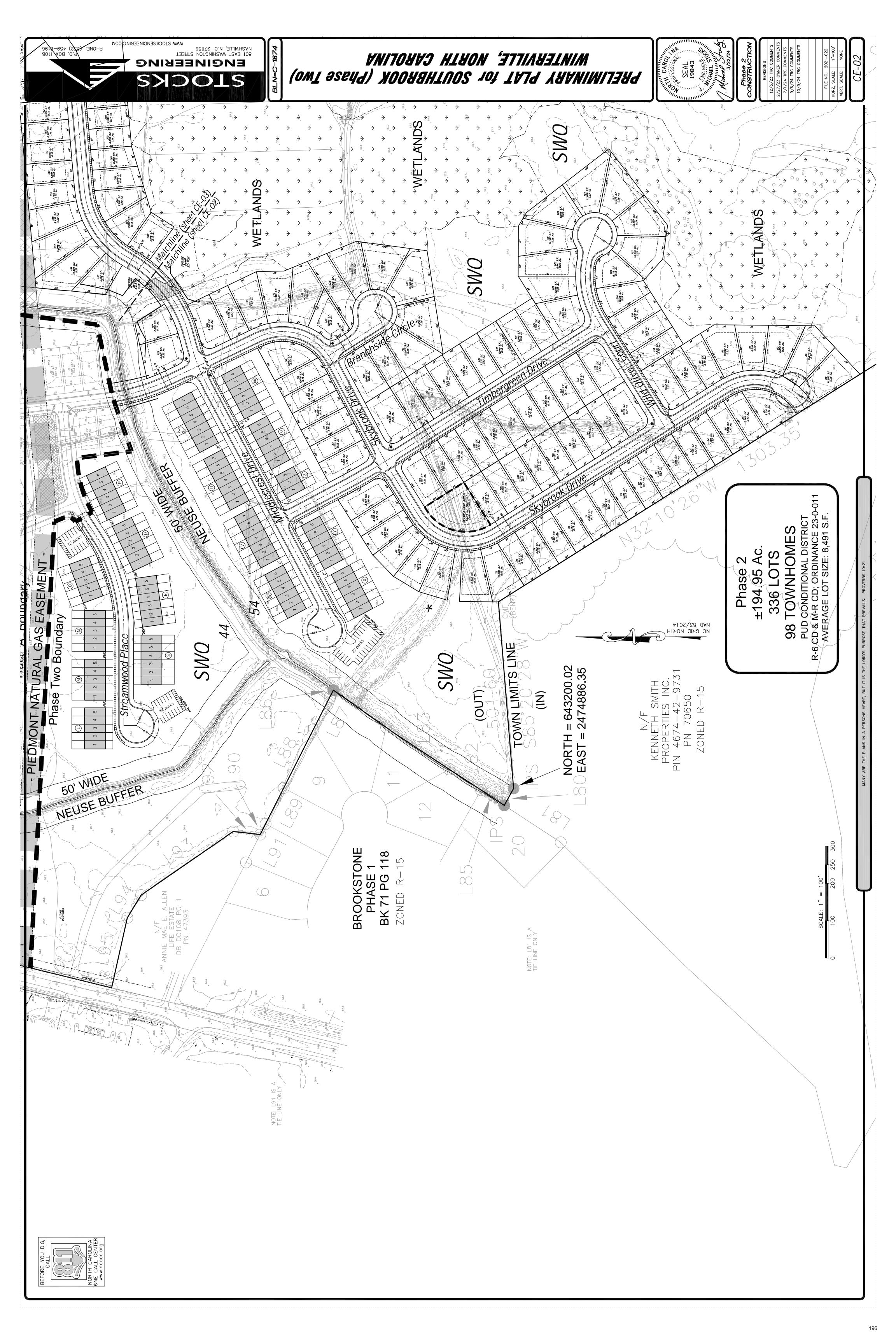
Planning and Zoning Analysis:

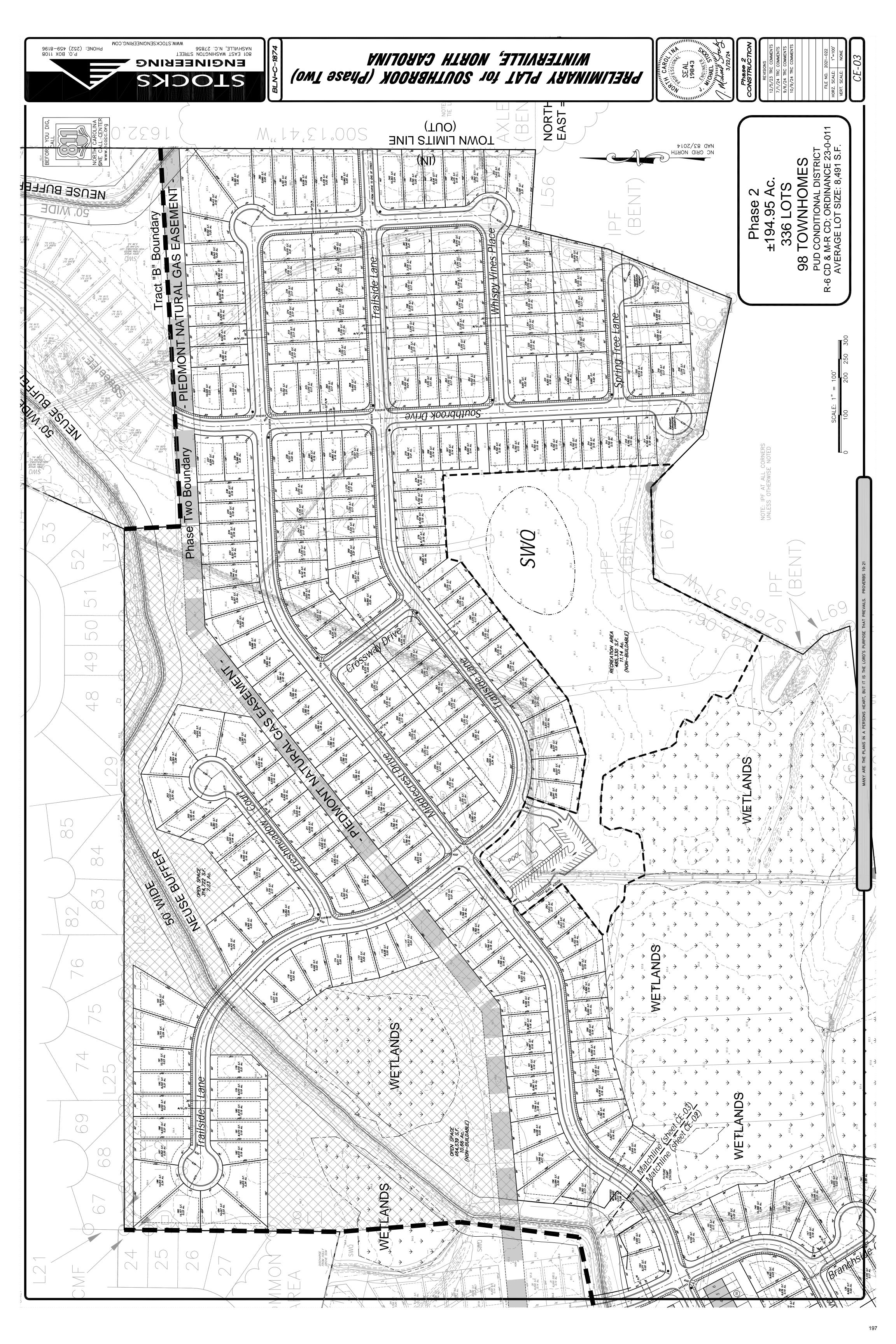
The Planning and Zoning Board recommends the **denial** of the Southbrook Phase 2 Preliminary Plat as that it currently does not meet the requirements of the Zoning Ordinance; **however**, the Planning and Zoning Board does **recommend** the conditional **approval** of the Southbrook Phase 2 Preliminary **Plat subject to the Town Council approving the PUD rezoning of the Southbrook subdivision."**

Budgetary Impact: TBD.

Recommendation: Approve Plat if Rezoning for Southbrook (earlier in the Dec 9, 24 meeting is approved). As Middlecrest Drive. will now be zoned "M-R" and the entire plat will meet Town Standards. Deny Plat if Rezoning is denied as R-6 does not allow Single Family Attached Products.









Town of Winterville Planning Department

Preliminary Plat Report for Southbrook Phase 2 Preliminary Plat.

Version 2 for 2024- A version of this Preliminary Plat went before P&Z in September 2024. P&Z recommended denial as it did not meet subdivision ordinance requirements. The applicant withdrew that preliminary plat and resubmitted.

GENERAL INFORMATION

APPLICANT	Southbrook NC, LLC (Scott Moore).
Submission Type:	Preliminary Plat.
CONDITIONS	Zoned R-6 Conditional District & MR Conditional District Planned
	Unit Development (PUD) as outlined Within Ordinance Number 23-
	O-011
LOCATION	Church Street Extension & Laurie Ellis Rd.
PARCEL ID NUMBER(S)	15006, 11636, 11638, 82096, & 82094
Site Data	This Phase contains 336 Single Family Lots & 98 Single Family
	Attached Lots.
TRACT SIZE	This Phase contains 194.95 acres.
TOPOGRAPHY	Flat
VEGETATION	Cleared, Wooded, Etc.

SITE DATA

EXISTING USE	Vacant/ Wooded/ ETC.
--------------	----------------------

ADJACENT PROPERTY	ADJACENT LAND USE
N	Single Family Residential
W	Single Family Residential.
E	Vacant/Farmland.
S	Single Family Residential &
	Farmland.

SPECIAL INFORMATION

OVERLAY DISTRICT	None.
ENVIRONMENTAL / SOILS	See Construction Drawings or Preliminary Plat.
FLOODPLAIN	None on current maps.
STREAMS	Southeast Drainage Lateral SC-35A, Tributary of
	off Swift Creek



OTHER	If >1 acre is disturbed, site must meet Phase 2
	stormwater requirements and provide Soil
	Erosion and Sedimentation Control Permit

^{**}These regulations may not reflect all requirements for all situations. See the Town of Winterville Zoning Ordinance for all applicable regulations for site requirements for this zoning district.

LANDSCAPING & BUFFER REQUIREMENTS

Development must meet requirements of the Zoning Ordinance (Article X-A. Vegetation and Buffering Requirements). **No bufferyard is required due to proposed and adjoining land uses.**

TRANSPORTATION

STREET CLASSIFICATION	Laurie Ellis Road – NCDOT Road & Minor
	Thoroughfare.
	Church Street Ext – NCDOT Road
SITE ACCESS	All access must be designed and constructed to
	meet the Town of Winterville / NCDOT standards.
	The Phase 1 Preliminary Plat showed access from
	Laurie Ellis Road, Church Street Extension,
	Cassena Drive (from Eli's Ridge); and Sparrow Ln.
	(from Mellon Downs).
TRAFFIC COUNTS	Laurie Ellis Rd– 2,800
(per NCDOT Annual Average Daily Traffic Map)	Church Street Ext - 200 (Measured closer to
	Reedy Branch Intersection).
Level Of Service (Transportation Analysis)	Laurie Ellis Road-
Current= 2016 Study; Future= 2045 Projection.	 Current LOS A (Extremely Low A).
	 Future LOS A (Extremely Low A).
* LOS is rated from A-F: A is the best, F the worst.	
	Church Street Extension is not analyzed by the
* Roadway Improvement and street design is	study.
based upon achieving a minimum of LOS D on	
existing facilities and LOS C on new facilities.	
TRIP GENERATION	TBD.
SIDEWALKS	Required.
TRAFFIC IMPACT STUDY (TIS)	TBD by NCDOT.
STREET CONNECTIVITY	Town Ordinances and documents support
	interconnectivity within the subdivision and to
	adjoining properties.
OTHER	N/A



STAFF ANALYSIS AND RECOMMENDATION

Staff Analysis

For Town Council:

If Southbrook Rezoning is approved: Staff recommend Approval of Preliminary Plat.

If Southbrook Rezoning is Denied: Staff recommends denial of the Preliminary Plat.

- The Proposed Southbrook Phase 2 Preliminary Plat does not meet the standards of the Town or the Southbrook Development Plan as outlined within Ordinance 23-O-011.
- 1. Middlecrest Drive is outside of the "Single Family Attached" Zoning Map.
 - a. Southbrook Dev Standards state "Should the developer want to make changes to the Development Plan, The Planning Director can approve specific minor revisions or changes that represent less intensive uses. An example of one such modification is changing the type of residential use that results in a decrease in density. The approval of the Planning Director is an administrative approval only and all other changes to this Development Plan will constitute a rezoning and require City Council Approval".
 - The "Middlecrest Drive" townhomes represent a higher density at this location however the overall number of Townhomes will not increase throughout the development.
 - b. A rezoning to include the Middlecrest Drive Townhomes as "Multi-Family" must be approved by Town Council in order for this Preliminary Plat to meet the Zoning Ordinance and Subdivision Ordinance.



Staff Recommendation:

If Southbrook **Rezoning** is approved: Staff recommend **approval** of Preliminary Plat.

If Southbrook **Rezoning** is Denied: Staff recommends **denial** of the Preliminary Plat.

P&Z Recommendation:

The Planning and Zoning Board recommends the **denial** of the Southbrook Phase 2 Preliminary Plat as that it currently does not meet the requirements of the Zoning Ordinance; **however**, the Planning and Zoning Board does **recommend** the conditional **approval** of the Southbrook Phase 2 Preliminary **Plat subject to the Town Council approving the PUD rezoning of the Southbrook subdivision."**